

WOODBURY COUNTY ZONING COMMISSION

Monday, February 26, 2024 at 5:00 PM

The Zoning Commission will hold a public meeting on **Monday, February 26, 2024** at **5:00 PM** in the Board of Supervisors' meeting room in the Basement of the Woodbury County Courthouse, 620 Douglas Street, Sioux City, IA. Please use the 7th St. entrance. Public access to the conversation of the meeting will also be made available during the meeting by telephone. Persons wanting to participate in the public meeting and public hearings on the agenda may attend in person or call: **(712) 454-1133** and enter the **Conference ID: 638 086 537#** during the meeting to listen or comment. It is recommended to attend in person as there is the possibility for technical difficulties with phone and computer systems.

	AGENDA
1	CALL TO ORDER
2	ROLL CALL
3	PUBLIC COMMENT ON MATTERS NOT ON THE AGENDA
4	APPROVAL OF MINUTES: 1/22/24
5	ITEM(S) OF BUSINESS
*	ACTION ITEM - REVIEW OF CONDITIONAL USE PERMIT APPLICATION: DISTURBANCE OF EARTHEN MATERIALS, IMPORT OF EARTHEN MATERIALS, CRUSHING AGGREGATE MATERIALS, STAGING CRUSHED AGGREGATE TEMPORARILY, EXPORTING CRUSHED AGGREGATE, AND RECTIFYING THE SITE: PARCEL #: 894632300022 JB Holland Construction (Applicant) and James A. Orr (Owner) have submitted a conditional use permit (CUP) application to use the property located on Parcel #894632300022 in T89N R46W (Concord Township), in the SE ¼ of the SW ¼ of Section 32, General Commercial (GC) Zoning District, as a location to support the north bound Highway 20 project by using the site for the "disturbance of earthen materials, import of earthen materials, crushing aggregate materials, staging crushed aggregate temporarily, exporting crushed aggregate, and rectifying the site." The property is located east of Sioux City and less than 700 FT from the corporate boundary. The property is not located within the Special Flood Hazard Area (SFHA). The requested uses are acceptable for the consideration of a CUP and compatible with Sections 3.03.3 and 3.03.4 of the Zoning Ordinance including the association with temporary heaving construction services uses such as aggregate crush & screen (temporary).
»	INFORMATION ITEM – PROPOSED AMENDMENTS TO SECTION 5.03: FLOODPLAIN MANAGEMENT ORDINANCE IN THE WOODBURY COUNTY ZONING ORDINANCE The Federal Emergency Management Agency (FEMA) and the lowa Department of Natural Resources (IDNR) are requiring Woodbury County to update the floodplain management portion of the zoning ordinance in anticipation for when the draft flood insurance rate maps (FIRMs) go into effect on July 17, 2024. The Zoning Commission will need to review the proposed changes at a future public hearing, to be determined, in preparation for a recommendation to the Board of Supervisors. The following sections will be requested to be considered for amendments: Section 5.03.1 AA; Section 5.03.3 B; Section 5.03.10 B(4); Section 5.03.10 C(2). The draft floodplain maps are available for inspection online at: https://ifis.iowafloodcenter.org/ifis/newmaps/hazard/
»	INFORMATION ITEM – DISCUSSION ABOUT THE WOODBURY COUNTY COMPREHENSIVE PLAN 2040 A discussion about the steps ahead for the Woodbury County Comprehensive Plan for 2040. The contents of the plan include the purpose; a community profile; housing; economic development; transportation; public infrastructure & utilities; community facilities & services; land use & natural resources; disaster response, recovery, & resiliency; implementation & administration. The draft comprehensive plan is available for inspection online at: http://tinyurl.com/Woodbury2040
6	PUBLIC COMMENT ON MATTERS NOT ON THE AGENDA
7	STAFF UPDATE
8	COMMISSIONER COMMENT OR INQUIRY
9	ADJOURN

PACKET CONTENTS	
Zoning Commission Draft Minutes	3
Appendix to Minutes (Received Materials)	23
ACTION ITEM - REVIEW OF CONDITIONAL USE PERMIT APPLICATION: DISTURBANCE OF EARTHEN MATERIALS, IMPORT OF EARTHEN MATERIALS, CRUSHING AGGREGATE MATERIALS, STAGING CRUSHED AGGREGATE TEMPORARILY, EXPORTING CRUSHED AGGREGATE, AND RECTIFYING THE SITE: PARCEL #: 894632300022	173
INFORMATION ITEM – PROPOSED AMENDMENTS TO SECTION 5.03: FLOODPLAIN MANAGEMENT ORDINANCE IN THE WOODBURY COUNTY ZONING ORDINANCE	223
INFORMATION ITEM – DISCUSSION ABOUT THE WOODBURY COUNTY COMPREHENSIVE PLAN 2040	255

Minutes - Woodbury County Zoning Commission – January 22, 2024

The Zoning Commission (ZC) meeting convened on the 22nd of January, at 5:00 PM in the Board of Supervisors' meeting room in the basement of the Woodbury County Courthouse, 620 Douglas Street, Sioux City, IA. The meeting was also made available via teleconference.

Meeting Audio:

For specific content of this meeting, refer to the recorded video on the Woodbury County Zoning Commission "Committee Page" on the Woodbury County website:

- County Website Link:
 - o https://www.woodburycountyiowa.gov/committees/zoning_commission/
- YouTube Direct Link:
 - https://youtu.be/0yF9t1AqEVk?si=WoQYr_-luP1s77rK&t=13

ZC Members Present: County Staff Present: Public Present: Chris Zant, Barb Parker, Tom Bride, Jeff Hanson, Corey Meister Dan Priestley, Dawn Norton

Alan McGaffin, Terri McGaffin, Renee Weinberg, Jane Hey, Dan Bittinger, Cindy Hammann, Steve Corey, Amiee Krogh, Brian Sadler, JoAnn Sadler, Amber Widman, Sylvia Widman, Peter Widman, David Linn, Eric Nelson, Dolf Ivener, Bill Jochum, Scott Hennings, Naomi Widman, Christopher Widman, William Widman, Ezra Widman, Aliza Widman, Eliyanah Widman, Lew Weinberg, Ben Nesselhuf, Genise Hallowell, Will Dougherty, Jacob Joliet, Greg Jochum, Dale Lynam, Lynn Lynam, Melvia (?), Bob Fritzmeier, Roger & Gwen Brink, Rex & Jennifer Barber, Elizabeth Widman, Shari Zenor Kiple, Tom Jochum, Emily Segura, Daniel Segura, Wallace Wagner, Deb Harpenau, Kalyn Heetland, Doyle Turner, Cendejas family, Rebekah Moerer Tom Treharne,

Telephone:

Call to Order

Chair Chris Zellmer Zant formally called the meeting to order at 5:02 p.m. All Commissioners were present.

Public Comment on Matters Not on the Agenda

Scott Hennings spoke regarding family-owned land, approximately 135 acres near Highway 20 that will be open for development.

Approval of Previous Meeting Minutes

- November 27, 2023 Regular Meeting
 - Motion by Bride. Second by Meister. Approved 4-0. 1 Abstention (Hanson)
- January 17, 2024 Special Meeting Work Session
 - Motion by Hanson. Second by Bride. Approved 5-0.

Zoning Commission Public Hearing for Proposed Utility-Scale Solar Energy Systems Zoning Ordinance Amendment(s).

The public hearing was opened by Zellmer Zant and Priestley read the staff comments into the record by offering an explanation of the purpose of the public hearing and made referenced to the work session that was held on January 17. The following considerations to address the permitting of utility-scale solar energy systems were offered:

Consideration 1 –

Consider updating the General Development Plan and/or Future Land Use Map to facilitate the potential expansion of the General Industrial (GI) and Limited Industrial (LI) Zoning Districts and consider adding additional requirements to the conditional use permitting process to make expectations clear for the applicants, area landowners, and the general public.

Consideration 2 -

Consider retaining the current permitting procedures in the Woodbury County Ordinance but add additional requirements to the conditional use permitting process to make exceptions clear for the applicants, area landowners, and the general public. Consider retaining the General Industrial (GI) Zoning District as the only allowed location for the consideration of a conditional use.

Consideration 3 -

Consider establishing a utility-scale solar energy systems overlay zoning district that requires a rezone application to be reviewed by the Zoning Commission and considered for approval by the Board of Supervisors that must meet specific criteria for the appropriateness of whether a particular area in the Agricultural Preservation (AP) Zoning District is suitable for utility-scale solar energy systems. Consider adding additional requirements to the conditional use permitting process to make expectations clear for the applicants, area landowners, and the general public.

Priestley introduced material received from MidAmerican Energy. Motion to receive Bride. Second by Hanson. Approved 5-0. (See Appendix).

Priestley introduced a letter received from the City of Sioux City. Motion to receive by Hanson. Second by Bride. Carried 5-0. (See Appendix).

Public Comment:

The Chair Zellmer Zant welcomed the public present to offer any comments they might have about the permitting of utility-scale solar energy systems. The following addressed the Commission:

PUBLIC COMMENTS TRANSCRIPT - TIMESTAMP BEGINS AT 12:06 or 5:06 PM CT

The following transcript is provided "as is" and was generated via YouTube with some minor grammatical corrections to items such as addresses. For the most accurate account, please listen to the full audio hosted on the YouTube serves and linked via the Woodbury County website:

o https://www.woodburycountyiowa.gov/committees/zoning_commission/

David Linn

12:06

David Lynn 1410 Michigan Correctionville 12:14

l just wanted to stand in opposition of the solar in the AG

12:20

preservation land I think solar is very well suited to be in the industrial

12:25

ground and I wouldn't oppose that at all but in reading through a lot of the literature there uh from your last 12:31

packet you also stated that it would be there was one deal in there where was up to 5% slopes I think where where you

. 12:39

thought it would be appropriate and if you put a solar panel farm you know where they're right next to each other

12:44 on a 5% slope and we get a 2-inch rain you're going to have a mess I mean so I

12:50

really think this needs to be in the industrial area with the ground is pretty well flat or in river and creek

12:56

bottoms and that's why I it I think it should be in industrial area and not in the ag

13:01

Preservation. Thank you.

Dolf Ivener

13:15

hello my name is Dolf Ivener I live at 3400 Talbot Road and I would like to

13:20 speak for solar installations in our county um I'm a solar

13.27

installer uh not on massive scale on little scales to address your concern um

13:33

I have really steep hills yellow dirt and I put solar systems on them they don't wash um there's plenty of sun that 13:41

goes underneath the solar system effectively it's

13:47

sun it hits the ground it's no different than photosynthesis it's effectively the

13:53

same thing now some neighbors don't like to look at it but I'm afraid is this a slippery slope where my neighbor who 13:58

grows beck seeds tell me oh no we got to just grow beck seeds here right we're not no you know we don't we don't want

14:05

Dick Cal or Pioneer this is this doesn't increase traffic this just sits on the land it

14:12

doesn't sit any taller than a corn plant I mean I raise good corn get 12 feet tall top of a solar panel isn't over 12

14:19

feet tall so and another issue I think there's a lot of

14:25

complaints about taxes right I mean if these guys were to put a big system in I

14:30

mean what would the tax base be like to all the neighbors be a significant amount of money um and another issue is

14:38

and I saw it happen with the wind turbines it's just pretty difficult I think uh I work pretty hard to pay my

14:44

mortgage payments on my farms and the idea my neighbor gets to take the right away from me for what I want to grow on

14:51

my ground because they're going to look at it it's it's a pretty steep it's you

14:56

know it's a pretty steep price for me to pay for my neighbors to take the rights away from me so um in closing solar will

15:04

be a good deal it'll bring money to our economy it won't create road traffic I

15:09

mean nobody goes to I mean they just sit there in the Sun and collect the Sun so anyways I'm for it as a member of the community.

Renee Weinberg

15:38

My name is Renee Weinberg 3905 Country Club Boulevard um I know people are concerned

15:46

about agriculture um or agricultural land being used um I think the proposal

15:52

was that they would be planting grasses and plants underneath which would be

15:58

helping the ground even if it had the solar on it so that eventually um that

16:03

dies down and fertilizes the land so it doesn't hurt the land there's nothing hurting the land or taking it away from

16:10

the future if this is ever moved solar panels can be moved and I believe it's also a proposal to have a fence around

16:18

the entire area which would block off the view if this upset somebody or is

16:23

concern with you know this being something that's going to block their view something um it's supposed to bring

16:31

it's a \$440 million project so I would think that would be a huge um tax

16:40

increase uh job increases um clean jobs clean energy which is kind of the future

16:47

that we're trying to work towards thank you.

Daniel Segura

17:09

hello my name is Daniel Segura I'm from uh 3114 Pierce Street uh Sioux City, Iowa

17:16 and I don't live in the area I have family that lives in the area um the way I see it um there's a reason uh why uh

17:24

there's this um ag conservation uh land how it's been zoned that way um I think

17:31

um for many the perspective of many and I I included in that um I think there there would need to be a very good

17:37

reason to change it um after so many years of um people in the public relying 17:43

on that I know that there's um in in many ways a shortage of of farmers

17:48

mainly because there's lower incentives when we have um not all land is suitable

17:55

for use and farm uh we have a lot of land that the soil is just not good enough um and so I think to just slowly

18:02

be eating away at the soil and and um we we also know a few things that have been brought up in the past about how um

18:09

there's a question how these solar panels would be disposed of um I think there is a significant risk that um 18:16

since they don't know how to dispose of them properly a lot of that would end up um in the earth at some point um but uh

18:24

I think with the current uh situation that we have with ag conservation land uh that's necessary to

18:31

incentivize um current farmers from buying more land and utilizing it as well as uh up and coming Farmers for

18:37

the next generation uh to want to continue farming um and I think that's an invaluable uh resource to have uh lots 18:44

of Farmland in use in Iowa that's all I have thank you.

Will Dougherty

19:08

I'll go quick uh my name is Will Dougherty 1499 Northwest Urbandale Drive Urbandale

19:13

lowa I work for Mid-American Energy um I've been at a few of these solar hearings and workshop sessions over the

19:19

past few months um I'll keep it brief uh a lot of the comments that we have for

. 19:25

the proposed um overlay districts ordinance that was in the packet for tonight um you all just accepted into

19:32

the the minutes for tonight's meeting so um I will have you know if you have any questions coming out of that as well um

19:39

I'd be more than happy to you know kind of answer why we we put some of those comments in there um overall I think just kind of after reviewing the

19:46

ordinance um we do just have some concerns if that is the path that the county wants to go down um just

19:53

with um some of the regulations within the the draft ordinance as it stands right now um

19:58

it appears that the draft ordinance was pulled largely from Linn County um Linn

20:04

County over the past prior to when they adopted this they spent a little over a year in the drafting process um with

20:11

several Community um volunteers industry experts um they brought in different

20:16

government agencies as well and they're they're a fairly um highly staffed County um the only concern that I really

20:22

have with is that the county that ordinance has not been uh vetted yet to to a full extent they do have two

20:27

projects there in the county that did get approved uh through a permit process over by the Dwayne Arnold plant that was

20:33

prior to the adoption of this ordinance that they have performed today um that's

20:38

really my only concern is just um I guess administratively how the county plans on keeping up with some of these

20:44 regulations that are in here um it is definitely one of the most thorough ordinances that I've seen across the state of Iowa for sure um I'm not saying

20:51

that you know this is an undevelopable ordinance by any means it's just kind of wanting to have a little bit of dialogue

20:56

with the county to see how some of these things are going to be enforced um to see what agencies or you know what

21:02 government uh staff is going to be in charge of either auditing it or reviewing the process and kind of the

21:08

administrative portions of it as well um but if you do have any questions regarding as you kind of go through your

21:13

drafting process reviewing the comments um any other comments here today you know from an operational side or a sighing 21:20

side as well um I'd be more than happy to answer any of those questions for you so thank you.

Eric Nelson

21:51 Eric Nelson 1514 Jasper Avenue Moville, a couple points to make um I'm 21:58 kind of bookends on these hearings I was at the first one and um and now I'm at 22:03 this one and it looks like that the the number of participants um has doubled 22.10from one to two I mean I think active people that are that are wanting to to 22:16 build is my understanding and now there's been some a few additional comments but not from people that are 22:22 actively wanting to build and so I just from where I'm sitting it looks like to me that the industrial zone that's 22:29 already been established with a lot of acres um is more than inclusive enough 22:34 for um a project or two um to be built on that property the other comment I 22:41 have is that it would look like to me you would set kind of a maybe a nasty 22.47 precedent to not do that when there's only a couple people that are asking to do the project and so you just think 22:53 about maybe kicking the door open to other projects that only have one or two people that are really interested um 23.01and and obviously there have been hundreds that have shown opposition over time to the same to the 23:07 same projects and then thirdly uh I think it's kind of uh ingenious to have someone from the city um telling the 23:14 county what to do but I'm guessing that if the county tried to tell uh a city official what to do that they would 23.20probably take offense at that so I think that uh uh where the county authority 23:26 lies the county Authority lies and where the city authority lies the city authority lies thank you. **Doyle Turner** 23:52 Doyle Turner 2738 200th Street um 24:01 I think it makes a whole lot of sense at this point to wait for the development 24.06plan um this is kind of going away from what our development plan says and if 24:13 we're going to do something that would make a lot more sense from a legal standpoint to deal with it with the 24:19

development plan first we're kind of getting the cart ahead of the horse here the other thing that I'd like to say is

24:25 people like to talk about tax revenue you cannot compare property taxes to the

24:31

taxes off of a solar farm because you're you're paid based off of

24:38

what that solar farm produces uh Will Dougherty had said before that I believe it

24:43 was 24 to 25% efficient is what the solar is at in this

24:48

area um the real thing that these these things are after is the transmission

24:56

lines and we pay get paid off of what goes through that transmission line uh ${\rm I}$

25:01

know I've read articles that Mid-American is actually looking at some nuclear across the state we would be

25:08 much better to b

much better to have something that was a lot more efficient going through those

25:13

utility transmission lines paying on a lot more than 24 to

25:19

25% so in order to truly get an apples to apples comparison on this you can't

25:25

compare it to farm property tax you have to compare it to what we could make off those transmission lines if we were

25:31

using a more efficient source of energy thank you

Chair Chris Zellmer Zant: Doyle Doyle you may want to disclose that you're on the Board of Adjustment Turner: what? 25:46

Zellmer Zant: do you want to disclose that you're on the board of adjustment. Turner: yeah that's fine okay. Zellmer Zant: I I just thought I'd want to make that public yeah that's fine thank you

Tom Treharne

26:02

yes this is Tom Treharne with Nextera Energy to can you hear me Zellmer Zant: we have someone on the phone you 26:09 get phone first yeah okay phone first please thank you so my name's 26:17 Tom yes my name's Tom Treharne with Nextera Energy um just one thing I in reading 26:25 the packet I wanted to clarify um if the recommendation of staff is to proceed 26:31 with the a retention of the current policy which is to allow um solar in the 26.37 as a conditional use only in the general industrial district or district I'd like to if that could be clarified at some point 26:45 um also I'm just as it relates to the proposal 26:51 ordinance that's been identified in the packet I would agree with what Mr. Dougherty 26:56 said and that you know the the overlay zone does 27:02 provide the opportunity for a project to move forward um the proposal does have a 27:08 lot of requirements um in it that were vetted to a longer process and I'm not 27.14 going to repeat everything he said but I do agree with that and um it's my 27:21 understanding that even coming out of this public hearing the recommendation would be how to proceed and there would 27:26 be additional time for comments relative to the ordinance so I'll save my 27:32 comments relative to a future ordinance for another time but I guess I I would like that clarification what staff's 27:39 recommendation is on moving this forward if I could ask that question thank Dan Priestlev: 27:53 you um we we'll kind of continue with the public hearing and I'll I'll uh 27:58 clarify that at the end for a note so we can move on to the next **Bob Fritzmeier** 28:05 next okay I'm Bob Fritzmeier and at uh 28:13 2933 Leech here in Sioux City and I was I was authorized by the 28:20

executive committee of the Northwest Iowa Sierra Club to um speak on their

28:27

behalf also so actually there are five other members of that with myself and so

28:33 I'm speaking for the other six of us one of the most significant

28:40

uh benefits of of solar which I'm in favor of would be to reduce the

28:47 emissions of the carbon dioxide and that that has been uh proven

28:53

to be necessary you know for the good and the well-being of our community um

29:01 Woodbury County and the wider you know wider country

29:07

too carbon dioxide is and those kind of dangerous pollutants are come from you

29:14

know don't don't come from solar energy and by lowering those those

concentrations we'd be helping the future generations that are coming and 29:25 that need our help now and planning for the future another aspect of this is that 29.33 solar energy systems are conservative in the use of water they don't need the large volumes 29:39 of cooling water that's needed for the fossil fuels that are currently in use 29.48you know here in in Woodbury County I think that the board would be well to adopt that overlay 29:56 system because it would help to conserve those precious water resources and we 30:01 know I mean just just in the last few months uh we've had drought conditions 30:07 not only here in this part of Iowa but in other you know states around here too 30:14 so that would would help the situation and one one of the speakers 30.20 made a reference to the the soil underneath the these these 30:25 panels and those actually would would foster with the with solar panels in 30:31 there the grasses that would be allowed to grow there would be you know have the 30:36 rainfall soaking in absorbing and really rejuvenating the soil so that when you 30:43 know 30 years if in 30 years the the solar installation would be retired then 30:49 the land could just well be restored then and returned to you know the 30.26 agricultural thank you for being here to listen to us Alan McGaffin 31:15

My name is Alan Mcgaffin I live at 1122 South Paxton in Sioux City and I'm a 31:22 proponent of solar Farms as well I want to tag on what Bob just said I think and 31.28 this was mentioned earlier the portability of a solar farm 31:34 is above and beyond what we think of of of a power source you can't pick up a 31.40 Coal fired plant or a uranium fired plant and move it it just doesn't happen 31:48 the same with a wind turbine a wind turbine can be deconstructed and torn 31:54 down raised and and moved relocated if necessary but not as easily as a solar 32.01 panel can now I know an industrial solar farm would be sizable but nevertheless 32.07 as Bob said if we wish to convert that land in 20 or 30 years that land is 32:12 suitable it's undamaged and it can be used for other purposes it's not even been paved over so I think the 32.19 portability Factor the water conservation Factor as Bob pointed out 32:24 are just uh solar panels aren't pretty but 32.30 neither are our our other power sources we've just got to make a a choice of uh 32:36 of what what we can tolerate and what we can't and uh I I I would like 32:43 to have your board look favorably on solar panels thank you very 32.48 much thank

Peter Widman

you anyone else my name is Peter Widman I live on 1847 33:01 Old Highway 141 rural Sergeant Bluff and I just want to thank you for this opportunity to speak with you a little 33.06 bit um I think this ties in nicely to what the last two guys said I want to talk about Virginia a little bit and the 33:12 reason I want to talk about Virginia they're on The cutting edge of solar and where solar could be potentially going 33.17 and um and just as a fact I'm not for putting solar large industrial 33:24 solar complexes on ag land I think they should be in the industrial in Virginia in 2020 the 33:32 Virginia General Assembly and the governor signed the Virginia clean economic economy act um and in that act 33:41 their largest utilities by 2045 and 2050 need to be carbon neutral um by 33:48 2021 in the state there was more than 2,000 acres a week that would be take that were being taken out of a land and 33.55 put into solar farms and there's some more points I want to bring up here too 34:01 um you know the the a lot of the solar developers are 34:07 courting state and local leaders wanting to put on a land 34:13 um they want to focus on the short-term benefits some mention taxes 34:19 um and uh and they don't want to think about the future ramifications of allowing the industrial power plants on 34:25 land that is supposed to be res for ag ag use trading one form of environmental degradation for 34.32 another um Dr Rattan Lal distinguished professor of soil science at Ohio State 34:38 University points out that soil sequesters more than three times the amount of carbon locked in all the plants and animals on the earth yet 34:45 construction and maintenance of industrial size solar facilities prevent the natural process of soil replenishing from occurring they're taking out 34:51 thousands of acres of trees crop land acres that that sequester carbon dioxide 34:56 so if carbon dioxide is a pro is a problem some would say what about the 35.01crops that are taking that out um it's it's ironic in in in Virginia um 35:10 to be become carbon free in less than 25 years means there would be a lot more carbon sequestering farmland loss to the 35:15 commonwealth how much solar farms require as much as six to eight acres to produce just one megawatt of electricity 35:20 up to 104,000 acres of forest and farmland would need to be sheathed in solar panels made of glass and highly 35:25 toxic metals like lead and cadmium toride to produce about 13,000 megawatts of electricity and that's only when the 35:32 Sun's shining um Chinese government is subsidizing 35:38 solar panels to make them cheaper they're using dirty coal to make 35.43them and they're using forced labor to produce them less than 1% of the solar 35:48 panels in the United States are made in the US and over 85% of them are made in 35:53 China some to think about um 35.59 um if you think about it some of the solar farms are erected in 2021 in Virginia they will become head way sites 36:05 by 2036 and that's even before the Virginia clean economy act carbon free mandate kicks in uh once you deal with 36:13 the cost of waste electricity from solar ends up being four times higher than they had anticipated Virginia is on track to lose 36:19 a massive amount of food growing and carbon carbon sequestering farmland for inefficient and intermittent technology 36:25 that would quadruple electricity prices and create thousands of acres of toxic waste local officials who are thinking

about approving special use permits to allow more industrial size solar facilities to be built on a land in 36:37 their jurisdictions owe it to their constituents to think about all I also 36:42 would like to submit these two articles here for you guys just to read can I do 36:52

Motion to accept two articles by Meister. Second Bride. Motion approved 5-0. Documents available in the appendix.

Amber Widman

37:25

Hi my name is Amber Widman I live at 1847 Old Hwy 141 and I'm here today to 37:34

tell you why I oppose changing the current regulations for ag preservation to allow um the large use uh scale

37:41

utility solar on ag land um I studied agricultural engineering at Iowa State University and I was in the soils and

37:48

structures department so this is kind of like my area I love technology I really do but um if you look at the things that 37:56

have been talked about in the meetings we've been talking about solar panels that fold up or um planting

38:01 pollinator things under them or alternative crops I have Purdue they're they're they are experimenting with this

38:08

stuff right now they're trying to get patents this is not in effect anywhere in the world okay the Iowa State they

38:15

are trying to do the alternative crops underneath and this is the first they said it is the first um of its kind and

38:23

they say this is unbiased research we will report on what we find and people can decide whether this is a system that

38:29

is feasible or not um here we've got uh get myself out of over here um

38:37

the costs of the agrivoltaics tend to be higher than traditional solar development due to modified system

38:42

structures and more complex design and installation so all these people are talking about this is going to be ag and energy at the same time it's not

38:49

there yet the technology is not there yet we cannot be making regulations for

38:54

something that hasn't even been figured out how they're going to do it they're still engineering it they're still 38:59

coming up with it they're still doing the research they're still they're they're building these research facilities and they're measuring what

39:06

does happen to the soil when we have these here what is the carbon what happens to the carbon what about these

39:11

pollinator farms do they actually increase the the bees and do they actually um help the crops that are on

. 39:17

there's a lot of claims out there guys that people are just putting out there they're still being researched and I

39:23

just um my engineering mind says let's not jump the gun here let's not get

39:28

the cart ahead of the horse let's not make regulations before we know what they are um one thing that's been

39:35

mentioned is to you know allow them this is a very specific thing like allow them up to 15 feet so that cattle can graze 39.41

on them nowhere do they let cattle graze under these because they damaged them cattle are too big that's what they

39:48

found out so if we have in our regulation where they can be up to 15 feet high that's on based on something

39:55

that's not even real yet and think about a 15 foot high solar panel and think

40:00

about the winds that we have in Iowa how much do you think is under the ground to hold it up I know they like to say that

40:06 these are movable but really what do they think they're on wheels they're not something has to hold them up right okay

40:14

and then just another point I got in trouble last time I got up here with some of our neighbors who

40:19

are for it and I just want to say that my position is not against their personal property rights okay the the 40:26

way I look at this I am not telling them what they can do with their land they are not just trying to build a greenhouse or hog confinement on their

9

40:33

property there are large utility companies trying to come into our county and install thousands of acres of

40:39

industrial solar panels these large projects would not happen without government subsidies and just to to wind up real

40:46 quickly dop't b

quickly don't be deceived it's not agriculture it's not good for the county thank 40.52

you oh and can I submit some documents too thank you.

Motion to accept documents by Parker. Second Meister. Motion approved 5-0. Documents available in the appendix.

Elizabeth Widman

41:55

My name is Elizabeth Widman and I live at 1665 220th Street Sergeant 42:01 rural Sergeant Bluff and I've been before uh this committee already and one 42.08 of the reasons I came up here is because I want to make a correction on something that I said at one of the meetings I had 42:14 looked at a plat map and took the people that spoke at the meeting and I said 42:20 there were signed agreements uh down by me and Sergeant Bluff which is correct but then I said there were signed 42:26 agreements by Rock Branch and that was not correct because there are not signed agreements right now so I just want to 42:33 correct that there there's interest in putting large utility out there but I 42:38 just wanted to correct that and uh the reason I found that out is because I discovered that in Dan Priestley's 42.45 office they have uh information on all the signed agreements that have been 42:50 done and there's 2,230.72 Acres that have been 42.57 signed up in rural Sergeant Bluff by where I live which is a would be a 43:02 huge uh utility facility put on agriculture land and uh at the last meeting your 43:10 work session you talked about there are unintended consequences to um things that you do 43:18 and in looking online one of the things that happens when you uh change these is 43:24 lawsuits you have lawsuits from people who want to put one in and you didn't 43:31 let them do it with your regulations you have people that don't want them in that 43:37 your regulations made and I think that has to be a consideration because it does cost money for the 43:44 taxpayers to um have legal help to you know defend on these 43:51 lawsuits and uh another unintended consequence um you're basically picking 43:58 and choosing uh among the farmers if you let you know this is just the start 44.03 2,230 Acres go into solar you have um those people that farm they're going to 44:09 be looking for new places to farm and they're going to have an infusion of money from uh these companies that want 44:16 to put in solar and they're going to be looking for new land to rent new land to buy and this will be detrimental for small 44:24 and medium family farmers and new farmers and um so I guess I never stated 44:32 I'm opposed to putting utility solar on ag preservation land I think it belongs 44:39 in the industrial the the way you have it right now and like I said it it kind 44:46 of tires me out to hear people say well in 30 years this can be put back into 44:53 farming I live out in the country I love being out in the country and I said in

time I will be 97 years old if I'm still around before this would be considered 45:04 put back in ag so thank you for all you do and I just ask that you leave um 45:09 industrial solar where it belongs and in industrial land 45:24 already

Jesus Cendejas

45:35 Jesus Cendejas, Salix, IA, um just I've been here once before and kind of want to 45.41make the same appeal to you guys today um as a lesser magistrates yourselves and those making this decision as you 45.47 guys are informing them um it is it's your it's your duty and and this shows it right there's been a lot of a lot of 45:53 discussion on on how we can make this work with the overlays and all that um but 45.59 one of the things I would still like for you guys to consider is you know some of us live in morningside some of us live out 46:05 in the country so the ones most affected by this are the people that are going to going to be there I know it's been 46.11 brought up to you guys the effects on on soil you know if if there is degradation 46:16 um you know top soil takes doesn't take a couple of years to restore that takes a long time there's regenerative 46:22 practices that could be exercised to speed up that process but it's not going to be overnight um scripture talks about 46.29 leaving an inheritance to our children which is not just monetary that's important uh but it's also dealing with 46:35 what we have and making it better um so the idea of of again 20 30 years 40 46:41 years even depending on if you extend the use of these solar panels like it's not going to be the same thing they're working with right now and so as you 46:49 consider these things um again I know if I don't have to look at it it doesn't bother me because I'm I'm not living 46:55 there but there there are many who are there um so again just keep considering that as as not just as how you have this 47.01project come into being but the fact that there are people I mean there's most of them are here a lot of them 47:07 aren't um but again there's different interests you know I understand if if I was approached and I had hundreds 47:13 thousands of acres and I said we'll give you 20 times more than than leasing it out there's a temptation there I 47:18 understand that and again love my neighbors that's one of the things I'm called to do but I just ask that you 47:24 would please consider um that it's it's not working around it again someone mentioned these are all models and and 47:31 and theoretical concepts that have not been proven and so you cannot alter the the life of people who live there based 47:38 on a theoretical concept or a model that's not been proven to be um again you're you're changing much and again 47.45whether you're raising crops for for feed or or for ethanol whatever may be 47:50 those things that that are wasted they're actually not wasted a lot of that stuff that's that comes out of you know making an goes to to feeding 47:58 animals you know things that that we enjoy eating I like steak you know I like all these things so that's stuff 48.03 still being used so it's not just about energy it's about what are we taking away also right you're taking food you 48.10 know and we've seen that we've looked at the news when you know all of a sudden all these factories of chickens you know 48:16 caught fire or you know or things were destroyed like we know there's there's an attack in our food and again 48:22 ultimately um there's there is a I'm not saying that that my neighbors are are 48:27

being influenced by this but there is are you guys familiar with the song rich Richmond North of Richmond if not you 48:33

should go listen to it well there is this idea that there there are ideologies being pushed right and this 48:39

whole go green you know that belch and cows are the enemy that's not true but 48.44

there is an agenda that that the refacing there and sub subsidizing these types of things that the government's

paying for would just tell us that it's it's much greater than how we how can we better Woodbury County right so if you

48.58 back this up you're also backing up these ideologies that are not just affecting us here but other counties are

49:04 attempting to do the same and ultimately a country so consider that as you're making decisions for this and again um

49:11 thank you for for your time and um for for listening hearing us

49:16

out

48:51

Amy Krogh

49:38

My name is Amy Krogh 2381 Port Neal Road Sergeant Bluff Iowa um I'm not 49:45 here to say that I'm opposed to solar energy solar energy has its place solar 49.51energy does not have its place on ag preservation ground my husband's family 49:56 is a fifth generation farmer we raise cow calf we also do row crop in this area 50.03 um so to say that a in Woodbury County is on a decline is not 50.08 true um when you take ground and take it out of its intended use which in this 50:14 case ag use very rarely does it ever go back into ag use planting cover crops 50:21 underneath solar panels is not ag use that might be soil conservation purpose 50.28 but it is not AG use I can tell you we raise cattle and there's no way that we 50:35 would put cattle underneath of solar panels absolutely no way it's a 50.41non-starter it's not beneficial for the cattle they're going to get hurt it's not beneficial for the solar panels to 50:47 have you know 1,500 to 2,000 pound animals running around underneath solar 50:52 panels that's actually quite ludicrous to think that anybody would want to do that I would tell you that once ad 51:00 ground is gone you guys are worried about tax revenue and the increased revenue when ground comes out of tax 51:06 usage you're not only affecting the farmers' income you're affecting the implement dealers the seed dealers the 51:13 fuel producers the chemicals the fertilizer companies everybody that goes into making ag work you're dep you're a 51.21detriment to their income and as far as if I'm if correct the way that the tax 51:27 revenue comes back to the county is regulated on these solar panels and these solar implementations by the state 51:34 in a formula that is state controlled it's not controlled at the county level so at any given time the county or the 51:41 state can choose that regulation to change how much actual revenue comes back to Woodbury County that's not in 51:48 our control that's at the state level it's no different if if some other state 51:54 government group has some special interest and chooses to choose to take that tax revenue and reappropriate it to 52:01 another project special pet project than Woodbury County is out when you take ag 52.07 ground and take it out of its intended purpose the people that lose is all of 52:12 us that choose to have food to eat gas to drive your cars all sorts of 52:19

different revenues that would be impacted by taking this and changing this ordinance to allowing this to be on

52:24 ag ground thank you

Naomi Widman

53.01 okay sorry I had to pass my baby off um Naomi widman 1866 220th Street um rural 53.09 Bronson I um my family farms and we also 53:15 live right in the area where the proposed um where easements have been 53:20 signed for these large scale utility solar farms and so I am not necessarily opposed to solar 53:28 I want to make that clear but I want to specifically address um putting overlays 53:34 on agricultural protected land so I one thing that is um was 53.42 interesting to me I've been to a meeting before and then since then have done a little more research on how solar farms 53:49 affect the surrounding um properties and homeowners 53:55 um so I just wanted to discuss that a little bit um there was a recent large scale study done in the United States um 54:02 it was in 2022 and it shows that solar farms large solar farms do decrease surrounding home 54.09 values the study shows that the decrease is not as significant when you average in coastal areas like California 54:15 Connecticut when solar farms in your large urban areas so they pulled all of that data and if you Google it it'll say 54.22 it doesn't decrease it that much it's only slightly but when you look at the specific data for rural areas in the 54:30 midwest from this study where agricultural land was converted into solar farms the decrease in residential 54:37 property values is incredibly significant there was a 4 to 5% decrease in values so if you own a \$400,000 54:46 acreage out in the country your value could decrease by almost \$20,000 and this decrease in value was noted for 54:52 homes within a half mile of the solar farms it wasn't until you got over two 54.58 miles away that there was no effect seen and because of this potentially damaging effect it's crucial that Woodbury County 55:04 developed solar energy strategically so as to have minimal impact on the 55:09 surrounding homeowners and residents so I would encourage you guys to not grant overlays on ag producted land 55:16 particularly when it's benefiting a few select individuals and 55:22 I think we are all aware of that the easement that of been signed or are by a very small maybe two or three forgive me 55:30 if I'm wrong if it's four um people in in in our area it's a very 55:36 small amount so to to affect all of the surrounding home 55.41owners um and acreage owners just to benefit financially these couple of 55:48 individuals or families I think it is is not fair I don't think it's strategic development of solar utilities in our in 55:56 our county um so if the county feels it is in the best interest of the general 56.02 public um to bring solar energy in and develop that I think it needs to be 56.08 strategically developed and not just handpicked out areas in the middle of 56:14 Ag land and Grant overlays to these people because they requested them I I don't personally think that makes sense 56:21 we have a 20-year development plan that's going to be finished this spring if I would encourage you guys to wait 56:28

until that's been finished and then we can visit it in the next development plan and see what would be best for the 56:34

county and the general public Zellmer Zant: Mrs Whitman your time is up I'm sorry. Widman: okay thank 56:42 you

Christopher Widman

57:06 Ill go I'm Christopher Whitman uh 1866 210th Street Bronson Iowa 51007 I'm a fifth generation farmer um I love living in the country and I have boys that lord willing I'll put my farm 57:20 on to later when they grow up and whatnot and I love that preservation land 57:25 and I don't I stand up here saying I don't think that solar utility has a place in ag preservation land um I think 57:33 one thing that's kind of stuck out to me is that there's two different kinds of people in the county there's the people 57:38 that live in the cities and they're getting their power from MidAmerican Energy there's the other citizens in the 57.44county that they're connected to REC and the reality is you need I mean I haven't 57:50 heard anything about what REC is talking about this whether Rec wants it or not some people have gotten up here and said 57:56 this is going to save residents money but the reality is if they hook into MidAmerican MidAmerican already has two power plants 58:04 in the county and they already have cheap electric if they don't hook into REC basically what we're going to do is 58:11 the REC residents they're not going to save any money because they're not getting power from it and so I think 58:17 that we just don't need it an ag land because the reality is REC is getting their power from NIPCO and NIPCO needs 58.23 to say whether they want this or not um and that the only thing that's really 58:28 going to go down for these individuals are their property values and not their power bills and it's not beneficial for 58:34 the people out in the county to do this the other thing I would like to also point out is the people that have come to these meetings in the past that the 58:41 people speaking in for this are the people that have signed contracts that's the reality at the last two meetings on 58.48 the 27th there was 13 people that got up and spoke six of them were in favor 58:55 one said they like solar but didn't say anything about ag preservation land one said they lived they were for it but 59.00 they lived in Monona County there were two representatives from energy companies and there were two land owners 59.08 and those land owners have signed contracts that I have right here that are public 59:13 information then the next meeting came on January 17th those two same land 59.19 owners showed up for it and here's their signed contracts again and the reality 59.26 is the public isn't really for this we don't have a lot of people showing up saying we want utility solar and a 59:32 preservation land the reality is we have these few residents that have signed 59.38 contracts and they want to make big out of it I think we need to tell them we have a 20 years owning plan let's stick 59:44 to it they need to sell their a land and go buy industrial land and if they love solar so much then they need to do that 59.52 and I'm sure that these individuals are going to come back up here after m tonight and they're going to tell you how great it is for the county but I 59:59 would like to submit this to the record these are public information's signed easement contracts with names of who has 1.00.08 these easements signed I'd like to Smith this to the 1.00.13record

Motion to accept documents by Meister. Second Bride. Motion approved 5-0. Documents available in the appendix.

Tom Jochum

1:00:49 Good afternoon I'm Tom Yokum 422 Huntington Drive Sergeant Bluff 1.00.22lowa and uh you know you've got a big decision there's a lot of pros and a lot of cons to this um I'm for 1:01:03 it okay as at the September 26 Board of Supervisors meeting Supervisor Taylor 1.01.09and Nelson revisited considering allowing utility scale solar and discuss the two 1:01:16 different options were explored the discussion began with the possibility of reclassifying certain farmland to light 1:01:22 industrial which could basically take land out of agricultural preservation Mr 1:01:28 Priestley introduced the concept of renewable energy overlay which he stated would be situational and on a case by 1:01:35 case basis Mr Priestley also stated that this would allow for the preservation of farmland while still 1.01.41allowing for solar while the supervisor's consideration for the light industrial could be applied I think the 1:01:48 overlay concept would be more appropriate especially at a time when research at our land grant 1:01:54 universities are studying the possibility of certain agricultural practices within the solar arrays 1:02:00 additionally when the solar lease expires the land and the overlay will revert back to agricultural production 1:02:07 in reality this is very similar to the 10 15 or 30-year CRP contracts that the 1:02:13 Farm Services Agency offers which is that when the CRP lease 1.05.19expires the Farmland can go back into agricultural production the same as when a the solar lease expires according to 1:02:26 the map that was published in the packet there are about 330 Acres that are in the CRP program and are already out of 1:02:34 production so I do support adopting the renewable energy overlay for the AP Zone 1:02:40 as it will also allow for the land to return to production thank 1:02:48 you

Greg Jochum

1.03.30 uh Greg Yokum 1629 270th Street um I'm 1.03.36 in favor of the overlay on ag preservation uh main reason once if it 1:03:43 is zoned industrial or anything else it cannot go back into agricultural 1:03:48 production everything else can be um it can be changed if it if it staysag 1.03.25preservation with an overlay I think that would be the optimum uh for the 1:04:02 county um I am uh a farmer I have um as 1.04.02you probably will be looking at uh those leases I have a signed lease um it 1:04:14 doesn't say it's going to go in it still has to go through many many steps of approval before it can get approved um 1.04.22this is just a first step in the process um I guess uh um there is power 1:04:31 lines transmission lines that go through my property two ways it goes through all the properties that's what they look at 1:04:39 and you know with Mid America looking at there being here in support of it with 1.04.44the two power plants that they have and eventually um they'll be shutting one of 1:04:50 them down for sure um there is going to be a need for power power and uh um I 1:04:57 see as a great um benefit for the county to have

15

1:05:04

this um and that's all I have to say thank you for your time and your consideration thank 1:05:15 you

Elizabeth Cendejas

1:05:34 I'm Elizabeth Cendejas from Salix Iowa um and 1:05:41 I just want to read an article here by Robert Bryce you can find it on Forbes website it's called build it and they 1:05:47 won't come and lowa farmer explains backlash against big solar it explains 1:05:53 some of the concerns that I have about big solar farming in this article we hear from Jessica Peterson a sixth 1:05:59 generation farmer from Benton County Iowa she talks about her family fight against solar project being pushed by 1.06.06Chicago based in energy she says the land that this project is proposed on is 1:06:11 in the top 10 to 15% of farmland in the state of Iowa and is recognized as 1:06:16 nationally significant which the state of Iowa possesses a large amount of when it 1:06:22 comes to nationally significant pride agricultural land they are project 1:06:27 projecting this to be the largest utility scale solar project in the state as well as the largest battery storage 1:06:32 facility in the state of Iowa this project will most likely set a precedent for the entire state of Iowa 1.06.39 when it comes to utility scale solar there is strong opposition to this project from the community for a large 1:06:45 number of reasons there are people who have concerns about property value losses lack of mindfulness when it comes 1:06:51 to sifting uh sighting of the plant and the productivity of the soil they are citing solar panels on choking out small 1:06:58 town growth wildlife concerns taking away land from farmers who rent land for their livelihoods of farming drainage 1:07:04 issues while with tile damage lack of fire and disaster recovery plans lack of 1.02.10proper setbacks from people's properties the county requires minimum of 50 feet from a property line the mental health 1:07:17 component with the construction phase and those who live amongst the project hurting small businesses and towns and so on homes in and around the small 1.07.24towns are already not selling as quickly as they once were due to the possibility of this project coming to fruition 1:07:30 renewable promoters claim that industrial scale solar will not hurt property values or the growth of the towns it will impact but we are already 1.07.37seeing the re repercussions of it even before the project has been started people in the area are truly truly 1.07.44living through a nightmare knowing that this may be the largest solar plant project in our beautiful state of lowa 1:07:51 there are some that are finding out that they have the possibility of being being surrounded by solar panels on two three 1.07.56if not all four sides of their properties we do see this as a community station statewide and nationwide 1:08:03 crisis the World Bank reports that the US has 18% arable land to grow crops on 1.08.09 our productive soil is lowa's biggest asset and our most important natural resource that we have in this state and 1:08:14 to see industrial scale solar proposed on such rich soil is incredibly heartbreaking and 1:08:20 irresponsible they proposed that the land will be farmable when a project is decommissioned in 35 to 50 years but 1.08.27 there is no proof that that of that as there is not a solar project that has been decommissioned from productive 1:08:33 farmland after that long we also do not believe that industrial scale solar 1:08:38

projects belong where people live in surrounding communities that want to grow and prosper we are fighting for

1:08:44 much more than that we are fighting for the potential of the future of farming in Linn County and in our state the 1:08:49 ability for our community to live in a symbiosis with each other again the growth of smalltown lowa the businesses 1:08:55 they want that want to stay successful in small communities the mental and physical health and safety of the people 1:09:01 who live here and their overall well-being the access of affordable energy to Consumers and so much more 1:09:07 Elizabeth thank you those are some concerns that that community had and I believe there are some that we have as 1:09:14 well thank you

Ann Johnston

1:09:50 Ann Johnston Salix, lowa um someone made a reference to CRP 1:09:59 land as CRP land does not have millions of ugly solar panels that need to be 1:10:05 disposed of when the years out of production are 1:10:10 up and may I also remind the panel and the people here that the solar 1:10:18 panels are made by women and children who who are 1:10:24 physically and sexually molested in the Chinese Communist land of 1:10:34 China

Shari Zenor Kiple

1:11:22 Hi I'm Shari Zenor Kiple I live at 811 Cottonwood Trail in Sergeant Bluff 1.11.27my parents uh farm south of Moville and really wanted to be here tonight but could not so I would just like to 1:11:33 reiterate all of the things that from that Forbes article fully agree with that and I would just like to say that just because you call it a solar farm 1:11:41 doesn't mean that it has any like calling it a farm is crazy because you 1:11:46 can't and saying that it can go back into ag use after 30 or so years 1:11:52 doesn't mean you can wave a magic wand and then all of the damage that's been done or all of the the things that have 1:12:00 been um introduced into that Farmland that those will just go away that will still be there right it doesn't just it 1:12:07 doesn't just go away and it's not really a fair comparison as she had just stated too to compare it to CRP and say oh you 1:12:13 can have CRP ground and it you know after its lifespan it goes back into ag ground it's natural things that are in 1.12.21the ground as I understand my dad farms and I'm not fully into farming as much as uh he 1:12:26 probably wished that I would have been but I do get that and I think that that that comparison to um to say that a 1.12.33 solar a solar farm can be converted back into ag use after that time it's not a 1:12:40 comparison um to CRP at all um because you can't just wave a magic wand and have all that damage undone so I think 1.15.47all of the things that were have been stated about small small town life and 1:12:53 all the things that make our state and our county so rich you know this is all 1:12:58 about integrity and it's about the Legacy we want to leave for our kids and is 1.13.04it is that really worth um is it really worth it I guess would be something to 1:13:10 consider I thank you for your time

Chris Zellmer Zant

thank 1:13:17 you anyone else 1:13:33 going once going 1:13:39 twice going three times we need a motion to go out of the 1:13:46 public hearing

Parker motioned to close public hearing. Second by Hanson. Carried 5-0.

Bride inquired with Priestley about the overlay process. Priestley explained that the overlay would be reviewed by the Zoning Commission and considered for approval by the Board of Supervisors to determine if a particular area of ag land was suitable or not for solar. Bride explained he prefers the conditional use permit (CUP) option which would give more review from rural board members. The two Boards (Zoning Commission and Board of Adjustment) are, by law, composed of members residing in the rural, unincorporated areas of Woodbury County. A CUP review by both boards would be done by all committee members residing in the unincorporated areas of community, as opposed to the Board of Supervisors which has all but one member from the rural community. Although there has been leases for land, no companies have submitted applications for permits to the zoning department. Bride is aware that land in General Industrial (GI) may be limited, a 2-mile setback from the city limits would take some available land for commercial scale solar.

Zellmer Zant also pointed out an overly district would only involve Zoning Commission and Board of Supervisors.

Priestley addressed Tom Treharn's comments and offered an extended explanation about the utility-scale solar debate. Priestley touched on a number of issues including a history of the 2005 comprehensive plan and the development of the 2008 zoning ordinance which placed emphasis on the permitting of electrical energy generation facilities in industrial zones. Priestley discussed the lead up to the 2040 comprehensive plan which has included minimal input about the permitting of renewable energy assets. Priestley discussed how the proposed map most reflects the 2005 comprehensive plan. He also discussed the challenges with changing zoning ordinance with a different permitting mechanism that is much different that the existing conditional use process. Priestley summarized the rational for the debate and pointed to the importance of appreciating the possibility of unintended consequences. Priestley pointed to the importance of the comprehensive plan in the creation of ordinance and the assessment of what the public wants.

Zellmer Zant pointed out that 14 counties in Iowa have utility-scale ordinances and this is new grounds with a lot of information to still be learned.

Bride stated the future land use map that was put together in 2005 must have been fairly accurate, since the new draft map is virtually the same. When looking ahead 20 years, there will probably be a need to allow solar or community solar, although how it will fit and where will need to be determined. Setbacks will be one factor in where they could be placed. The concern with the overlay plan is that it takes the decision-making away from the unincorporated residents who could serve on the board and places it with the Supervisors who might reside in the incorporated areas.

Meister remarked it has been a long process, many have been brave and spoke up. It is a hard to decision, dealing with new information to review. Meister cited his previous service on the Board of Adjustment and indicated that he trusts the conditional use permit process and agrees it should also be involved in the review and permitting process. He indicated a preference toward the first option that facilities the conditional use permit procedures.

Parker offered her appreciation for the public comments. Parker would like to see the process continue as it is with the first conditional use permit option. She indicated that there is a lot to be learned and we need to move forward and follow the comprehensive plan to assure compatibility.

Hanson thanked the public in attendance and referenced his recent appointment to the Zoning Commission by the Board of Supervisors and stated this is his first regular meeting in addition to the works session that was held on January 17. Hanson indicated that he is not in favor of only allowing utility-solar in the industrial areas. The decision will impact not only direct agriculture but also ag related goods and services. Land in GI that solar may

18

take would possibly be needed for other uses. Hanson indicated that going into the meeting he considered the overlay district as a way to go but would like to wait until the new development plan is reviewed and possibly modified to determine the best path. With the Land Use Map of 2005 being virtually the same as proposed new map, the overlay district for utility solar farms may change the environment for future land use maps. With public involvement, more information needs to be discussed.

Zellmer Zant pointed out much work has been put into the new comprehensive plan. Two-three years and several public hearings. Zellmer Zant indicated that it was a long process and the public has been encouraged to provide comment.

Erin Berzina and Corinne Erickson from SIMPCO stated the planning for the Comprehensive Plan began with a public survey, they attended Woodbury County Fair collecting surveys. They have received 400-450 responses. Started developing goals and objectives. Published and hosted open houses to discuss the plan in Hornick, Anthon, Moville, and Sergeant Bluff. Turnout was low. Have continued to accept public comments.

Bride has seen issues destroy connections with neighbors and friends, such as with the wind turbine debate. Does not want that to happen with this issue.

Zellmer Zant asked Commissioners, after all the information presented and public comment, if they were ready to make a motion.

Bride stated a CUP in AP district was first talked about, now he would recommend approval of the conditional use permit for industrial areas only. He indicated that he doesn't believe we are ready to make the change above that without some further thought and information.

Bride made a motion to approve the conditional use permit for industrial areas only and strengthen that with some other conditions including that it be sent back to the Zoning Commission prior to being officially approved and the opportunity for the county attorney to review. Priestley asked for clarification that the motion entails a conditional use permit in the general industrial with the condition that staff and the county attorney's office go through it and bring it back to the Zoning Commission for another public hearing. Parker seconded the motion. Motion carried 4-1. Hanson made a statement that "I don't disagree that they should be allowed in industrial zoned properties. I also think they can be allowed in other zoning districts with further analysis..."

Public Hearing for Proposed Woodbury County Comprehensive Plan 2040

Erin Berzima and Corinne Erickson presented an overview of the goals and priorities of the 2040 Comprehensive Plan. The public has been highly encouraged to provide input. The plan is a vision for the future of Woodbury County, not policy, and will be in place. They have met with a steering committee, county departments and public to assemble goals and objectives for the next 20 years. Meeting attendees were encouraged to pick up a summary of the information they have put together.

David Linn stated he feels the green, (open space for parks) is excessive.

Doyle Turner stated acreages that are on farm to market roads (residential) are turning into city streets. There needs to a limit to residential on farm to market routes.

Motion to Close Public Hearing

Motion by Hanson close the public hearing. Second by Parker. Carried 5-0.

Bride thanked SIMPCO for their time and consideration. Wants to clarify that Map is not Zoning, just potential Land Use.

Items Not on Agenda None

Commissioner Comment of Inquiry None

Staff Update

Priestley noted that a public hearing about the comprehensive plan will be schedule at a later date. Once approved by the Zoning Commission, the Board of Supervisors will likely schedule three public hearings for the considerations. Priestley announced that the draft floodplain maps will take effect on July 17, 2024. This will required the county to undertake some amendments to the floodplain regulations in the zoning ordinance.

Adjourn

Motion to adjourn by Meister. Second by Parker. Approved 5-0.

APPENDIX

Daniel Priestley

From: Sent:	Dougherty, William (MidAmerican) <william.dougherty@midamerican.com> Friday, January 19, 2024 11:00 AM</william.dougherty@midamerican.com>
То:	Daniel Priestley
Subject:	RE: [INTERNET] Revised Comments Requested on Utility-Scale Solar for Public Hearing and Work Session
Attachments:	2024-01-17_DRAFT Solar Ordinance_packet_zoning_commission_MEC Comments.pdf

CAUTION: This email originated from OUTSIDE of the organization. Please verify the sender and use caution if the message contains any attachments, links, or requests for information as this person may NOT be who they claim. If you are asked for your username and password, please call WCICC and DO NOT ENTER any data. Dan,

Please see MidAmerican's attached comments to the draft section addressing Utility-Solar Energy Systems Overlay District. Please let me know if you have any questions. I will be in attendance at the meeting on Monday, January 22. Thanks and take care.

Will Dougherty, P.E. Project Developer O: 515-242-4383 C: 515-587-7255 MIDAMERICAN ENERGY COMPANY.

From: Daniel Priestley <dpriestley@woodburycountyiowa.gov> Sent: Wednesday, January 10, 2024 12:48 PM To: Daniel Priestley <dpriestley@woodburycountyiowa.gov> Subject: [INTERNET] Revised Comments Requested on Utility-Scale Solar for Public Hearing and Work Session Importance: High

THIS MESSAGE IS FROM AN EXTERNAL SENDER.

Look closely at the **SENDER** address. Do not open **ATTACHMENTS** unless expected. Check for **INDICATORS** of phishing. Hover over **LINKS** before clicking. Learn to spot a phishing message

To: Woodbury County Stakeholders

From: Daniel J. Priestley, MPA – Woodbury County Zoning Coordinator

Date: January 10, 2023

Subject: Zoning Commission Public Meetings for Consideration of Utility-Scale Solar Energy Systems in Unincorporated Woodbury County

Due to a change, please disregard the previous email. This email has the correct hyperlinks. Please disregard the previous email.

Please offer any written comments or concerns you might have about utility-scale solar energy systems zoning ordinance amendment proposals that are going before the

Woodbury County Zoning Commission for consideration. You can access information about the proposals by visiting the following link:

https://www.woodburycountyiowa.gov/files/committees/meetings/2024-01-<u>17 packet zoning commission 958.pdf</u>. Beginning on page 2, you will find a preliminary staff report that is inclusive of the contents of the utility-solar discussions up through this date. Below, please find the meeting schedule. If you wish to submit written comments, please send them to us no later than January 19 before 11:00 AM CST. Please let me know if you have questions at 712-279-6609 or by replying to this email.

The Woodbury County Zoning Commission will hold a "Work Session" on January 17, 2023 and a "Public Hearing" on January 22, 2023 to consider zoning ordinance amendments about the regulation of utility-scale solar energy systems in the unincorporated areas of Woodbury County. Both meetings will start at 5:00 PM at the Woodbury County County County County County Both meetings will start at 5:00 PM at the Supervisors Meeting Area.

Meetings:

- Work Session Wednesday, January 17, 2023, 5:00 PM, Woodbury County Courthouse, 620 Douglas Street, Basement Board of Supervisors Meeting Area.
 - Meeting Agenda and Backup Materials (Download):
 - https://www.woodburycountyiowa.gov/files/committees/meetings/202 4-01-17 packet zoning commission 958.pdf
- **Public Hearing** Monday, January 22, 2023, 5:00 PM, Woodbury County Courthouse, 620 Douglas Street, Basement Board of Supervisors Meeting Area.
 - Meeting Agenda and Backup Materials (Download):
 - https://www.woodburycountyiowa.gov/files/committees/meetings/202 4-01-22 packet zoning commission 6695.pdf

Again, please respond to this email with any comments or documentation that you would like to offer the Zoning Commission on the subject.

Please let me know if you have questions via email reply or via phone at 712-279-6609.

Please reply with your comments on or before January 19, 2024 before 11:00 AM.

Respectfully,

Daniel J. Priestley, MPA - Zoning Coordinator Woodbury County Community & Economic Development 620 Douglas Street, 6th Floor Sioux City, IA 51101 Office: (712) 279-6609 Fax: (712) 279-6530 Email: <u>dpriestley@woodburycountyiowa.gov</u> Web: <u>www.WoodburyCountyCED.com</u>

Section 5.09: Utility-Scale Energy Systems Overlay Districts

1. Utility-Scale Solar Energy Systems Overlay District (US-SESOD)

- A. Purpose and Intent. The Utility-Scale Solar Energy Systems Overlay District (US-SESOD) is intended to be mapped as an overlay of the Agricultural Preservation (AP) Zoning District. The US-SESOD zone is intended to allow for the orderly development of utility-scale energy projects including utility-scale solar energy systems, community solar systems, and agrisolar or agrivoltaic systems. This section establishes an overlay district that serves the following purposes:
 - (1) To provide a reasonable and thoughtful balance to limited development and use of utility-scale energy systems in the AP Zoning District.
 - (2) To encourage the continued role of agriculture as the primary economic sector in the unincorporated areas of Woodbury County and the continued preservation of its rural character.
 - (3) To encourage development that conforms to the vision, goals, and policies in the Woodbury County Development Plan.
 - (4) To encourage sustainable and energy efficient development and reasonable access to renewable energy not limited to solar.
 - (5) To maintain or enhance soil heath for future agricultural use after project decommissioning.
- B. Jurisdiction. This Ordinance is adopted by the Woodbury County Board of Supervisors and governs all lands within the unincorporated areas of Woodbury County, Iowa. This Ordinance and its provisions shall not apply to those properties or projects occurring within the incorporated cities of Woodbury County.
- C. **Applicability.** It shall be unlawful to construct, erect, install, alter or locate any US-SES within unincorporated Woodbury County, without first obtaining a Conditional Use Permit from the Woodbury County Board of Adjustment and the associated agreements from the Woodbury County Board of Supervisors or obtaining rezoning to the US-SESOD as outlined in this Ordinance.
 - No application for a US-SESOD shall be granted without first submitting all required information and documentation, and paying all associated fees to the County.

- D. Zoning Ordinance Map Amendment (Rezone) Required. In addition to all submittal requirements of Section 2.02.4 of this Ordinance for a Zoning Ordinance Map Amendment, this Section sets the requirements specific to the US-SESOD.
- E. Geographic Location and Area Limitations. The US-SESOD shall be geographically located in those areas currently zoned Agricultural Preservation (AP). The US-SESOD shall be capped to 9,500 acres over the Agricultural Preservation (AP) Zoning District. No more than 9,500 acres shall be established as the overlay of the Agricultural Preservation (AP) Zoning Ordinance Map Amendment (rezone) shall reduce the cap by the number of acres approved in each rezone until the original cap is reduced to 0.
- F. **Allowed Uses.** The specific land uses allowed as principal allowed, conditional and accessory in the AP Zoning District are allowed in the US-SESOD in addition to the following use(s) which are hereby established as allowed uses:
 - (1) Utility-Scale Solar Energy Systems (US-SES)
 - (2) Community Solar Systems
 - (3) Utility Agrisolar Systems

Concentrating solar power systems are prohibited.

- G. Dimensional Standards. Section 3.04 includes a table of comparative dimensional standards for all zones. The dimensional standards of the AP Zoning District shall apply to the US-SESOD unless otherwise stated in this Ordinance.
- H. **Supplemental regulations.** All pertinent provisions of Article 5, Supplemental Regulations, shall apply to uses and development in the US-SESOD.
- I. Major Site Plan Required. A major site plan shall be submitted and reviewed prior to the approval of a utility-scale solar installation. The area to be used for the utility scale solar installation shall require rezoning to the US-SESOD.
- J. Notification Requirements. To assist in providing adequate notice to interested parties, the application for a Zoning Ordinance Map Amendment (Rezone) to the US-SESOD shall:
 - (1) Within 14 days of filing the rezoning application with the Woodbury County Community and Economic Development Department, mail a notice via first class mail to property owners and tenants within one (1) mile of the subject site explaining the request and identifying the subject property.

- (2) Prior to the application being heard at the Planning and Zoning Commission meeting, the applicant shall host a public informational meeting held at a location reasonably accessible to all identified property owners.
- (3) Applicants must mail a notice of the public informational meeting via first class mail to property owners and tenants within one (1) mile of the subject site.
- (4) Applicants must submit a certified abstractor listing of the names and mailing addresses of all owners of real property lying within one (1) mile from the subject property with their application materials as required in this Ordinance.

K. Review and Decision-Making Process

- (1) Evaluation Criteria. The Planning and Zoning Commission shall base their recommendation and the Board of Supervisors shall base their decision on the requested zoning ordinance map amendment to the US-ESO on the following criteria:
 - (a) The proposed US-SESOD will be in harmony with the general purpose and intent of this Ordinance and the goals, objectives and standards of the general plan.
 - (b) The proposed US-SESOD will not have a substantial or undue adverse effect upon adjacent property, the character of the neighborhood, traffic conditions, parking, utility facilities, and other factors affecting public health, safety and general welfare.
 - (c) The proposed US-SESOD will be located, designed, constructed and operated in such a manner that it will be compatible with the immediate neighborhood and will not interfere with the orderly use, development and improvement of surrounding property.
 - (d) Essential public facilities and services will adequately serve the proposed US-SESOD.
 - (e) The proposed US-SESOD will not result in unnecessary adverse effects upon any significant natural, scenic or historic features of the subject property or adjacent properties.
 - (f) The proposed use or development, at the particular location is necessary or desirable to provide a service or facility that is in the public interest or will contribute to the general welfare of the

neighborhood or community.

- (g) All possible efforts, including building and site design, landscaping and screening have been undertaken to minimize any adverse effects of the proposed use or development.
- (h) Compatibility and conformance with the policies and plans of other agencies with respect to the subject property;
- (i) onsideration of the Corn Suitability Rating 2 (CSR2) of the representation of the Corn Suitability Rating 2 (CSR2) of the representation of the corn Suitability 2 (CSR2) of the repre
- (j) Consideration of a slope no greater than 10%;
- (k) Compatibility with other physical and economic factors affecting or affected by the proposed US-SESOD;
- Conformance with Woodbury County Utility Scale Solar Scorecard. All projects shall meet the minimum passing threshold of 100 Points in the Woodbury County Utility Scale Solar Scorecard, as enumerated below:
 - (i) Planned percent of native species of the entire site's vegetative cover;
 - 1. 25-35%, +12 points
 - 2. 36-50%, +20 points
 - 3. 51-65%, +28 points
 - 4. 66-80%, +36 points
 - 5. >80%, + 40 points
 - 6. <25%, ± 0 points
 - (ii) Planned number of species in entire site's vegetative cover:
 - 1. 5-9 species, +8 points
 - 2. 10-15 species, ±12 points
 - 3. 16-19 species, +16 points
 - 4. >20 species, +20 points

(iii)Site Planning and Management

- Site has approved vegetation management plan, +20 points
- Site has approved agricultural impact mitigation plan, +20 points

(iv) greent of site in a medium (65-82) CSR2 area

- 1. 10-15%, -2 points
- 2. 26-50%, -3 points

Summary of Comments on 2024-01-17_packet_zoning_commission_958.pdf

Page: 4

Number: 1	Author: t26100	Subject: Highlight	Date: 1/17/2024 10:47:03 AM
Number: 2	Author: t26100	Subject: Sticky Note	Date: 1/17/2024 9:20:14 AM
objective cutof		be. This consideration	ation. The draft 2040 Comp Plan does not contain any mention of CSR2, or what an is highly subjective and could be contested by any submitting or opposing party that
Number: 3	Author: t26100	Subject: Highlight	Date: 1/17/2024 10:47:05 AM
	Author: t26100	Subject: Highlight	Date: 1/17/2024 10:47:09 AM
Number: 4			

Author: t26100 Subject: Sticky Note Date: 1/19/2024 10:46:09 AM Again, MidAmerican would recommend striking CSR2 as a consideration.

80

- 3. 51-75%, -4 points
- 4. >75%, -5 points

(v) Percent of site in a low (<65) CSR2 area

- 1. 10-15%, +6 points
- 2. 26-50%, +8 points
- 3. 51-75%, +10 points
- 4. >75%, +12 points

(vi)Number of agrivoltaics practices on site

- 1. 1 practice, +5 points
- 2. 2 practices, +10 points
- 3. >2 practices, +15 points
- 4. No practices, 0 points
- (vii) Planned percentage of the entire site's vegetative cover than includes flowering plants
 - 1. 10-25%, +4 points
 - 2. 26-50%, +8 points
 - 3. 51-75%, +12 points
 - 4. >75%, +16 points
 - 5. No flowering plants, -15 points

(viii) Planned seasons with at least three blooming species present

- 1. Spring (April May), +5 points
- 2. Summer (June August), +5 points
- 3. Fall (September October), +5 points

(ix)Percentage of site that is graded

- 1. 0-10%, +20 points
- 2. 10-30%, +10 points
- 3. 30-50%, 0 points
- 4. >50%, -10 points
- (x) Increased Setbacks
 - No non-participating dwellings within 300' of project boundaries, 0 Points
 - No non-participating dwellings within 500° of project boundaries, +30 points
 - No non-participating dwellings within 750' of project boundaries, +35 points
 - No non-participating dwellings within 1000° of project boundaries, +40 points

 No non-participating dwellings within 1250° of project boundaries, +45 points

(xi)Average Solar Height

- 1. >24", +5 points
- 2. >26", +10 points
- 3. >28**, +15 points
- 4. >30", +20 points
- 5. >32", +25 points

(xii) Exceptional Good Neighbor Practices

- Good neighbor payments for adjacent nonparticipating landowners, +10 points
- Good neighbor payments for tenant farmers displaced by the project, +10 points
- 3. Agreement to source labor locally, +15 points.

(m) Any other relevant factors.

- (2) Planning and Zoning Commission Recommendation. The Planning and Zoning Commission shall review and make a recommendation on the proposed US-SESOD to the zoning district map as follows:
 - (a) Hearing required. The Planning and Zoning Commission shall conduct a public hearing on the proposed US-SESOD in accordance with this Ordinance.
 - (b) Notification. Public notification of the Planning and Zoning Commission hearing on the proposed US-SESOD of the official zoning map shall be as required by subsection 2.02-1. B(1). Such notices shall provide information on the time, date, and location of the hearing and a brief description of the proposed change to the US-SESOD.
 - (c) Time Limit for Recommendation. A recommendation to the Board of Supervisors for approval, approval with conditions or disapproval on the proposal, shall be made within 35 days of the conclusion of the public hearing unless the petitioner consents to an extension of time. If no recommendation is made within 35 days from the conclusion of the public hearing, the issue will be forwarded to the Board of Supervisors with no recommendation.
- (3) Board of Supervisors Action. Following receipt of the recommendation of the Planning and Zoning Commission, the Board of Supervisors shall consider and act upon a proposed amendment to the zoning district map

as follows:

- (a) Hearing Required. The Board of Supervisors shall conduct a public hearing on the proposed US-SESOD in accordance with the procedures outlined in this Ordinance.
- (b) Notification. Public notification of the Board of Supervisors hearing on the proposal shall be as required in this Ordinance.
- (c) Decision. Following the public hearing, the Board of Supervisors may:
 - (i) Defer consideration of the proposal; or
 - (ii) Reject the proposal; or
 - (iii)Proceed subject to subsections (iv) and (v) below, to adopt an ordinance approving the amendment to the zoning district map.
 - (iv)Super majority required. A 60 percent majority of the Board of Supervisors shall be required to adopt the proposed amendment of the US-SESOD if the owners of more than 20 percent of either (a) the area of the subject property or (b) the area or real property lying within 500 feet of the subject property file a written objection prior to the conclusion of the public hearing.
 - (v) The Board of Supervisors may impose restrictive conditions upon approval of an amendment to the US-SESOD if, before the conclusion of the public hearing, the owner agrees to the conditions in writing.
- L. Application Materials. In addition to all submittal requirements of a major site plan, the Zoning Ordinance Map Amendment (Rezone) application, and the US-SESOD, the application for a utility scale solar installation shall include the following information on the site plan or in narrative form, supplied by the utility scale solar installation owner, operator or contractor installing the structures:
 - (1) The name and address of the applicant, as well as the proposed owners or operators of the project, including the contact information (name, address, telephone and email) of their authorized representatives. The application shall designate the entity who would be the permit holder of the conditional use permit and building permit.

- (2) Documentation of the applicant's legal control over the private property necessary for the project, signed by the property owner. Such legal control must vest in the permit holder of the Conditional Use Permit at the time of its issuance.
- (3) A certified abstractor listing of the names and mailing addresses of all owners of real property lying within one (1) mile from the subject property shall be provided with the application.
- (4) A plat of survey showing the parcels on which the utility-scale solar structures and associated assets will be included in the project area.
- (5) Legal descriptions of all properties, leased and/or owned, identified to be part of the project area.
- (6) A Development Plan including:
 - (a) Project timeline. Project timeline showing how the site will be developed from beginning to end.
 - (b) Site plan. A professionally prepared site plan drawn to scale shall showing the location and spacing of every solar panel/array, all other facilities to be constructed and associated with the project, and all existing assets located in the project area. Specifically, the site shall include:
 - (i) North arrow and scale.
 - (ii) Property lines and physical dimensions of the project area.
 - (iii)Setback locations from the property line locations clearly marked for the applicable Zoning District.
 - (iv)Location of the right-of-way.
 - (v) Location and layout of vehicle parking, loading and queuing areas, street accesses, and driveways.
 - (vi)Easements present on the property including those for utilities.
 - (vii) Total number, location and spacing with dimensions (length, width, & height) of solar panels/arrays and all other supporting structures including the distances from the property lines and other structures.

(viii) Location with dimensions (length, width, & height) of existing structures and distances from the property lines and other structures.

(ix)Location of underground and/or overhead electric lines.

(x) Location of field tile.

(xi)Location of well.

- (xii) Location of the sanitary infrastructure (e.g. Septic tank and system).
- (xiii) Location of topography lines (2 foot contours).
- (xiv) Flood hazard area designations.
- (xv) Such other information as the Zoning Director may require to determine compliance with the provisions of this and other Woodbury County Ordinances.
- (c) Structure Plans. Architectural and/or engineer plans and specifications prepared pursuant to the acceptable professional standards.
- (d) A map showing the separation distances of the project area from adjacent property lines; occupied residences; unoccupied nonresidential buildings; public rights-of-way; public drainage districts; public conservation areas; cemeteries; city limits; airports (public and private); lakes; and permanent water courses.
- (e) Setback analysis showing the minimum setback requirements, or any agreed on greater setback provisions, are met by the project.
- (f) Grading plan. This plan shall include all proposed changes to the landscape of the site (e.g., clearing, grading, topographic changes, tree removal, etc.). The plan shall include soil erosion and sediment control considerations and storm water management practices as referenced in this Ordinance. A storm water pollution prevention plan (SWPPP) and permits from the lowa Department of Natural Resources and other applicable government bodies must be submitted.
- (g) Geotechnical report. A site-specific geotechnical report shall be submitted by a professional licensed engineer qualified in the field of geotechnical engineering, registered in the State of Iowa, and

prepared in accordance with generally accepted geotechnical and environmental engineering practices to assess the potential risk of slope instability or landslide for the proposed development in its existing and post developed state.

- (h) Floodplain data. Development within the Special Flood Hazard Area (SFHA) shall comply with federal, state, and local regulations. Proposals for the US-SESOD shall include base flood elevation data for the footprint of the project area. Proposals shall also include the elevation of the proposed development site (natural ground).
- (i) Utility plan. Planned location of all utilities, including underground or overhead electric lines.
- (j) Landscaping/Screening plan. Planned location of all plants and screening.
- (k) Road Impact Analysis. An inventory of the existing road network to be utilized for construction and maintenance of the facility and details on how the project will impact those roads over the life of the project, including during installation and decommissioning.
- (1) Interconnection agreement. Provide the interconnection agreement with the utility company.
- (m)Operation and Maintenance Plan.
- (n) Decommissioning plan.
- (o) Agricultural Impact Mitigation Plan.
- (p) Vegetative Management Plan.
- (q) Wildlife/Biological Habitat Assessment & Mitigation Plan.
- (r) Setback analysis showing the minimum setback requirements, or any agreed on greater setback provisions, are met by the project.
- (s) Emergency Response Plan.
- (t) Any Federal Aviation Administration (FAA), or other federal, state, or local permits or approvals that are necessary for the project. Applicant shall submit a copy of the actual permit, or proof that the permit has been filed with the appropriate agency.

- (u) Such additional information as the County may request due to the unique circumstances with the project.
- (v) Any other information necessary to describe the intended development plan. Applicants are encouraged to have on-going discussions with the county zoning staff, county engineer, and other associated county departments during the preparation of the application.

M. Site and Structure Requirements.

(1) Setbacks. Setbacks for all structures (including solar arrays) must adhere to the minimum principal setback standards for the zoning district where the project is located in addition to dwelling and stream corridor setbacks unless otherwise specified in this Ordinance.

Separation Distances (Setbacks). All US-SES, accessory structures and any upgrades to existing solar energy systems shall observe the following setbacks, to be measured from the edge of the solar panels and equipment (not underground facilities such as cable or fencing):

Protected Area TBD	Setback Requirement TBD
Adjacent Property Lines	50 feet* TBD?
Occupied Residence	1000 feet TBD?
Unoccupied Non-Residential Building	100 feet TBD?
Public Road Right-of-Way	100 feet TBD?
Public Drainage District Right-of- Way	100 feet TBD?
Public Conservation Area	1 mile TBD?
Cemetery	600 feet TBD?
City Limits	2 miles TBD?
Airports (public and private)	FAA consultation and determination required. TBD?

* US-SES to be built on more than one parcel and parcels are abutting, a zero (0) side or rear setback shall be permitted to the property line in common with the abutting parcel(s).

Setback Waivers. Property owners and municipalities may require a waiver from the setbacks as established in this Section, except for the following protected areas: airports, cemeteries, public conservation areas, and public road rights-of-way.

PROVIDED, a waiver shall not alter any other non-waived setback requirement.

Number: 1	Author: t26100	Subject: Highlight	Date: 1/17/2024 10:47:28 AM
Number: 2	Author: t26100	Subject: Sticky Note	e Date: 1/19/2024 10:48:41 AM
This Occupied I	Residence Setback woul	d nullify section K.1.I.	x - Increased Setbacks. A setback of 1000 feet from all non-participating dwellings receives
40 points on th	e scorecard. The setbac	k minimum should be	e aligned with the lowest scoring option (i.e. 300 feet = Zero points). A three hundred foot
setback from o	ccupied residences, alor	ng with Evaluation Cri	iteria (b) [the US-ESO will not have substantial or undue adverse effect upon adjacent
property] and t	he vegetative screening	requirements are eff	fective.
	10-00411/02 10-0041-04012-040	a de en el devent hert attale est here het hand oak dat	
Author: 1	t26100 Subject: Sti	cky Note Date: 1/17/2	2024 9:51:49 AM
Also, the residence	e Protected Area titles (i.	e. occupied residence	e) should be reflected in the scorecard (where dwelling is used instead of occupied
Number: 3	Author: t26100	Subject: Sticky Not	e Date: 1/19/2024 10:49:42 AM
The Center for	Rural Affairs recommen	ds a occupied residen	ice setback between 100 and 200 feet.
https://www.cf	ra.org/sites/default/files	s/publications/iowa-s	olar-siting-resource-guide.pdf

To effectuate such a waiver, the applicant must provide the Zoning Director with a recordable instrument signed by all owner(s)(or the controlling governmental entity) of the affected protected area that specifically identifies the nature and extent of the waiver. All waivers must be reviewed by the Board of Supervisors for compliance with this Section; and if deemed compliant, it shall be recorded in the office of the Woodbury County Recorder by the applicant. No waiver shall be granted for setbacks less than the required minimums for the Zoning District.

- (a) olar panels, structures, and electrical equipment, excluding features and power lines for interconnection, shall be kept a minimum of the thousand (1000) feet from dwellings, unless the property swner waives the setback. Waiver must be in writing and crorded.
- (b) Solar panels, structures, and electrical equipment, excluding fences and power lines for interconnection, shall be kept a minimum of one hundred and twenty (120) feet from the centerline of all stream corridors and open ditches containing perennial flow throughout the majority of the growing season.

(2) Creening. Project shall provide vegetative screening for all dw Bs Githin 1,000 feet of the project boundaries.

- (a) Applicant shall submit a screening plan for each dwelling within 1,000 feet of the project boundaries.
- (b) Screening may be waived by the owner of a dwelling. Waiver must be in writing and recorded.
- (c) Screening may be waived by the Zoning Administrator upon submission of a viewshed study from the applicant demonstrating that the project is not within the viewshed of the dwelling due to topography, existing vegetation, or other factors. The point of reference used in the viewshed study shall be as close to the dwelling as possible.
- (d) Any vegetative screening within the project boundaries shall be maintained throughout the life of the project by the project owner. Any screening on the dwelling property shall be maintained by the project owner for no less than twelve months.
- (e) Deciduous trees shall have a minimum caliper of 1.5" when planted, shall be at least six (6) feet tall within three (3) years of installation, and shall have a minimum mature height of twelve

Number: 1	Author: t26100	Subject: Highlight	Date: 1/17/2024 10:47:33 AM
Number: 2	Author: t26100	Subject: Sticky Note	• Date: 1/19/2024 10:49:55 AM
			reening/landscaping requirements are implemented, this setback may be excessive (i.e. if a dwelling is the purpose of the additional distance).
Number: 3	Author: t26100	Subject: Highlight	Date: 1/17/2024 10:47:36 AM
Number: 4	Author: t26100	Subject: Highlight	Date: 1/17/2024 10:47:38 AM
Number: 5	Author: t26100	Subject: Highlight	Date: 1/17/2024 10:47:41 AM
Number: 6	Author: t26100	Subject: Highlight	Date: 1/17/2024 10:47:42 AM
Number: 7	Author: t26100	Subject: Highlight	Date: 1/17/2024 10:47:46 AM
Number: 8	Author: t26100		e Date: 1/19/2024 10:50:05 AM
	irements are measured electrical equipment.	from the project bour	ndary but dwellings (occupied residence) setbacks are measured from solar panels,
Number: 9	Author: t26100	Subject: Highlight	Date: 1/17/2024 10:47:49 AM

(12) feet.

- (f) Screening plans shall use no less than two varieties of tree.
- (3) Utility connections. Reasonable efforts shall be made to place all utility connections from the solar installation underground, depending on appropriate soil conditions, shape and topography of the site, distance to the connection, or other conditions or requirements.
- (4) Grading plan. A grading plan shall be submitted and shall include all proposed changes to the landscape of the site (e.g., clearing, grading, topographic changes, tree removal, etc.).
- (5) Glare minimization. All solar panels must be constructed to minimize glare or reflection onto adjacent properties and adjacent roadways and must not interfere with traffic, including air traffic, or create a safety hazard.
- (6) Compliance with local, state and federal regulations. Utility scale solar installations shall comply with applicable local, state and federal regulations.
- (7) Appurtenant structures. All appurtenant structures shall be subject to bulk and height regulations of structures in the underlying zoning district.
- (8) Floodplain considerations. Utility scale solar installations are considered to be maximum damage potential structures and facilities for purposes of the floodplain district regulations.
- (9) Fencing/security. A security fence must be installed along all exterior sides of the utility scale solar installation and be equipped with a minimum of one gate and locking mechanism on the primary access side. Security fences, gates and warning signs must be maintained in good condition until the utility scale solar installation is dismantled and removed from the site.
- (10) Panel Height. To encourage the establishment of a diverse native seed mix, panels shall be installed a minimum of 24" from the lower edge of the panel at maximum tilt to the ground.

N. Avoidance and mitigation of damages to public infrastructure.

(1) Roads. Applicants shall adhere to the Woodbury County Road Use and Repair Agreement, and in doing so, shall identify all roads to be used for the purpose of transporting batteries, parts, cement, and/or equipment for construction, operation or maintenance of the US-BESSOD and obtain applicable weight and size permits from the impacted road authorities prior to construction.

- (2) Existing road conditions, Applicant shall conduct a pre-construction survey, in coordination with the impacted local road authorities to determined existing conditions of roads identified pursuant to Section 5.09.1 L(1). The survey shall include photographs or video and written documentation of the condition of the identified road facilities. The applicant is responsible for on-going road maintenance and dust control measures identified by the Woodbury County Engineer during all phase of construction.
- (3) Trainage system. The applicant shall be responsible repair of damage to
 2 ublic drainage systems stemming from construction, operation or
 B aintenance of the solar installation. Applicant shall acknowledge any
 4 mage to public drainage systems and the responsibility for repair in a
 5 mely manner within 72 hours of damage discovery.
- O. Operation and maintenance plan. The applicant shall submit a plan for the operation and maintenance of the solar installation including all necessary services, frequency of service, preventative maintenance measures, and monitoring. The operation and maintenance plan should include at a minimum:
 - Preventative maintenance practices and schedules for all on-site equipment including but not limited to: inverters, panels, equipment pads, tracking systems, transformers, access entrances, internal roads, gates, fencing, security systems, stormwater management installations.
 - (2) Annual reporting and verification to county on the status or changes to ongoing service schedule.
 - (3) Schedule of all other monthly, annual, or semiannual reporting requirements for other submittals including: agricultural impact mitigation plan, decommissioning plan, and vegetation management plan.
 - (4) Noise. No operating solar energy equipment shall produce noise exceeding any of the following limitations, with the exception of initial construction and routine maintenance. Adequate setbacks and effective noise mitigating equipment shall be used to comply with these limitations:
 - (a) An hourly average noise level of fifty-five (55) dBA during the day (between sunrise and sunset), and an hourly average noise level of fifty (50) dBA at night (between sunset and sunrise), as measured

Number: 1	Author: t26100	Subject: Highlight	Date: 1/17/2024 10:48:00 AM	
Number: 2	Author: t26100	Subject: Highlight	Date: 1/17/2024 10:48:02 AM	
Number: 3	Author: t26100	Subject: Highlight	Date: 1/17/2024 10:48:04 AM	
Number: 4	Author: t26100	Subject: Highlight	Date: 1/17/2024 10:48:06 AM	
. 				
Number: 5	Author: t26100	Subject: Highlight	Date: 1/17/2024 10:48:08 AM	
Number	Author: +76100	Subject: Sticky Not	o Date: 1/10/2024 10:50:37 AM	

Number: 6 Author: t26100 Subject: Sticky Note Date: 1/19/2024 10:50:37 AM Within 72 hours of discovery may not be feasible in all cases (i.e. weather conditions, scheduling delays with laborers). MidAmerican would suggest striking the 72 hour repair requirement and instead add in that the project owner must notify the county for expected repair timeline within a 3 days of discovery.

Author: t26100 Subject: Sticky Note Date: 1/17/2024 10:06:37 AM

at the occupied dwelling of any adjacent property containing an existing residential structure. If the ambient sound pressure level exceeds 55 dBA during the day or 50 dBA at night, the standard shall be the ambient Leq (equivalent continuous sound pressure level) plus 5 dBA.

- (b) A baseline noise evaluation shall be completed by a board certified professional by the Institute of Noise Control Engineering (INCE), or an appropriately licensed Professional Engineer (PE) prior to construction of the proposed solar site.
- (c) A post-construction noise evaluation shall be performed by a thirdparty board certified professional by the Institute of Noise Control Engineering (INCE), or an appropriately licensed Professional Engineer (PE) following commencement of commercial operation of the project to verify compliance with the County's standards.
- (d) The owner(s) of an adjacent property may voluntarily agree, by written and recorded waiver, to a higher noise level.
- (5) Issue resolution protocols. Contact information for responsible party to address issues that may arise (damaged equipment causing excessive noise, etc.).
- (6) Disposal/recycling plan for damaged or obsolete facility equipment or hazardous waste. No storage of inoperable or obsolete equipment shall be allowed to remain on-site. Site operator shall be responsible for the cleanup of debris related to storm damage.
- (7) Cleaning chemicals and solvents. During operation of the proposed installation, all chemicals or solvents used to clean photovoltaic panels should be low in volatile organic compounds and the operator should use recyclable or biodegradable products to the extent possible. Any on-site storage of chemicals or solvents shall be referenced.
- (8) Maintenance, repair, or replacement of facility. Maintenance shall include, but not be limited to, painting, structural repairs, and integrity of security measures. Site access shall be maintained to a level acceptable to emergency response officials. Any retrofit, replacement or refurbishment of equipment shall adhere to all applicable local, state and federal requirements.
- (9) Repowering. At the discretion of the zoning administrator, proposals to replace more than twenty five percent (25%) of the panels in a facility within a twelve (12) month period may be required to submit a plan for review and approval. A repowering event does not include replacement

of panels in previously approved locations due to weather damage, equipment failure, or a force majeure event.

- (a) The plan shall include updated information for some or all or the reports and plans required by this section, as determined necessary by the zoning administrator.
- (b) The zoning director shall review and approve, conditionally approve, or deny the repowering plan.

P. Decommissioning, abandonment, and site restoration plan.

- (1) The application must include a decommissioning plan that describes the following:
 - (a) The anticipated life of the utility scale solar installation.
 - (b) The anticipated manner in which the project will be decommissioned, including plans to recycle components and dispose of any hazardous materials.
 - (c) The anticipated site restoration activities.
 - (d) The estimated decommissioning costs in current dollars.
 - (e) The method for ensuring that funds will be available for decommissioning and restoration of the site.
- (2) Decommissioning cost considerations. The applicant shall provide the basis for estimates of net costs for decommissioning the site. Site restoration activities as described later in this section.
 - (a) Removal of any hazardous materials at the facility, as determined by a Toxic Characteristic Leaching Procedure (TCLP) or other similar test approved by Woodbury County and as described in the facility's Operations and Maintenance Plan. TCLP testing shall be performed prior to any ground disturbance at the project site.
 - (b) Salvage value shall not be included in the cost estimate.
 - (c) The cost basis shall include a mechanism for calculating adjusted costs over the life of the project.
- (3) Site restoration activities. Restoration activities shall include, but not be limited to, the following:

- (a) Removal of all components and equipment.
- (b) Soil in project area shall be decompacted and seeded with a cover crop, unless otherwise specified in the approved vegetation plan and/or agricultural impact mitigation plan.
- (c) For any part of the energy project on leased property, the plan may incorporate agreements with the landowner regarding leaving access roads, fences, gates or repurposed buildings in place or regarding restoration of agricultural crops or forest resource land. Any use of remaining structures must be in conformance with the regulations in effect at that time.
- (d) performance agreement and proof of financial surety. At the time permitting, the applicant, facility owner, or site operator shall dovide a Performance Agreement and accompanying financial surety instrument to cover the cost of decommissioning in focordance with the following:
 - (i) Decommissioning funds shall be an amount equal to the total costs for decommissioning the site, plus a ten percent (10%) contingency.
 - (ii) Decommissioning funds shall be maintained in the form of a performance bond, surety bond, bank letter of credit, stable parent company guarantee, or other form of financial assurance as approved by the County. Any financial document evidencing the maintenance of the decommissioning funds shall include provisions for releasing the funds to the County in the event decommissioning is not completed in a timely manner.
 - (iii)Prior to any ground disturbance, grading or construction activity on the site, twenty-five percent (25%) of total estimated decommissioning costs shall be provided by any of the means listed above. An additional twenty five percent (25%) shall be provided within five (5) years and ten (10) years of the date of initial approval, and the remaining twenty five percent (25%) of the total reestimated decommissioning costs shall be provided within fifteen (15) years of the date of initial approval. From that point forward, 100% of the total estimated decommissioning costs as determined by the most recent reestimation shall be maintained in the decommissioning fund until the end of the functional life of the project.

Number: 1	Author: t26100	Subject: Highlight	Date: 1/17/2024 10:48:16 AM
Number: 2	Author: t26100		e Date: 1/17/2024 10:12:29 AM
	uld recommend adding la ublic utility regulated by t		nd to be waived by the county if the project owner "maintains not less than an investment grade credit
Number: 3	Author: t26100	Subject: Highlight	Date: 1/17/2024 10:48:18 AM
Number: 4	Author: t26100	Subject: Highlight	Date: 1/17/2024 10:48:20 AM
Number: 5	Author: t26100	Subject: Highlight	Date: 1/17/2024 10:48:22 AM
Number: 6	Author: t26100	Subject: Highlight	Date: 1/17/2024 10:48:24 AM

- (iv)Financial surety shall be maintained for the life of the project.
- (v) Proof of recertification of the financial surety instrument must be submitted to the County annually.
- (vi)Every five (5) years, the facility owner or operator shall retain an independent Licensed Iowa Engineer approved by the County to re-estimate the total cost of decommissioning and attest that the value of the financial surety instrument is appropriate. This report shall be filed with the County and shall incorporate any new industry information learned since the last cost determination.
- (vii) The required amount of the decommissioning fund shall match the re-estimated cost of decommissioning. Within ninety (90) days of filing the reestimation report with the County, the facility owner or operator shall cause the fund balance of the financial surety instrument to be adjusted to ensure that it matches the re-estimated decommissioning cost.
- (c) Scrow Account. At the time of permitting, the applicant, facility where, or site operator shall provide at least \$100,000 per legawatt of project in an escrow account in addition to the total ecommissioning funds that shall remain in the account up until one year after the last day of the decommissioning upon successful pompletion will be returned to the application/owner/operator. Any enterest earned in the account shall belong to the County.
- (f) Commencement of site decommissioning. Decommissioning of the site shall commence at the time identified in the project decommissioning plan or performance agreement, or when the facility is determined to have been abandoned.
 - (i) Decommissioning shall be completed in accordance with the approved decommissioning plan.
 - (ii) The landowner or tenant shall notify the Zoning Administrator both when the project is discontinued and when decommissioning is complete.
 - (iii)Third-party verification, as well as County verification of completed decommissioning will be required before the financial surety may be released.

I GGCI IO	Page	: 1	8
-----------	------	-----	---

Number: 1	Author: t26100	Subject: Highlight	Date: 1/17/2024 10:48:43 AM
Number: 2	Author: t26100	Subject: Highlight	Date: 1/17/2024 10:48:45 AM
Number: 3	Author: t26100	Subject: Highlight	Date: 1/17/2024 10:48:48 AM
Number: 4	Author: t26100	Subject: Highlight	Date: 1/17/2024 10:48:50 AM
Number: 5	Author: t26100		e Date: 1/17/2024 10:17:55 AM
Why would the cour			Escrow Account for decommissioning? These requirements, when combined, are excessive and would erate a project in the county.
Author: t26		cky Note Date: 1/17/2	
MidAmeric	an recommends strik	ing the entirety of the	e Escrow Account requirement.
Number: 6	Author: t26100	Subject: Highlight	Date: 1/17/2024 10:48:53 AM
Number: 7	Author: t26100	Subject: Highlight	Date: 1/17/2024 10:48:55 AM
Number: 8	Author: t26100	Subject: Highlight	Date: 1/17/2024 10:48:58 AM

- (iv)The facility will be considered abandoned in the following circumstances:
 - 1. Upon termination or expiration of the solar farm leases/easements or
 - 2. After one year without production, storage of energy, or use as a backup facility.
 - 3. Exceptions could be made for:
 - (a) A force majeure event that has occurred or is occurring, which will prevent the facility from resuming operation within 12 months.
 - (b) If the facility is in the process of being repowered.
 - (c) The project is pending completion of construction of the facility due to a backlog of cases or service requests in the MISO queue.
 - (d) A situation in which the project owner can provide evidence to the county board of supervisors, that the facility's period of continuous inactivity is due to circumstances beyond the project owner's control and that the facility has not been abandoned.
 - (e) Appeal of the notice of abandonment from the county within a set time of the project owner's receipt of the notice in which the project owner explains the reasons for operational difficulty and provides a timeframe for corrective action that the county deems reasonable.

Q. Agricultural Impact Mitigation Plan (AIMP)

(1) The applicant shall submit an AIMP detailing strategies to avoid or mitigate detrimental impact to agricultural land resulting from the construction, operation, maintenance and/or decommissioning of the solar project. The primary goal of the AIMP is long-term protection of soil health to ensure the project area can be used for productive agricultural use both during, and at the end of the functional life of the project.

- (2) The AIMP shall include, but not be limited to, the following information:
 - (a) Project overview. Provide general background, list of project components, and construction timeline.
 - (b) Environmental/Agricultural Monitoring
 - (i) On-site monitoring to be conducted by third party environmental/agricultural professional during construction.
 - (ii) peport of findings to be submitted to county every 30 days
 - (iii)Responsible for verification and monitoring during and post construction of:
 - Soil segregation, stockpiling, backfilling, respreading methods
 - 2. Trenching, & foundation installation
 - 3. Compaction avoidance and decompaction practices
 - 4. Grading Plan adherence
 - 5. Wet weather conditions planning
 - 6. Drain tile system
 - 7. Erosion and sediment control measures
 - 8. Installation and effectiveness of stormwater management structures
 - 9. Invasive species prevention and mitigation
 - (c) Best Management Practices During Construction and Operation
 - (i) Best Management Practices (BMPs) shall be included that demonstrate Low Impact Development (LID) measures the applicant will take during construction to minimize

Number: 1	Author: t26100	Subject: Highlight	Date: 1/17/2024 10:29:06 AM	
Number: 2	Author: t26100	Subject: Sticky Note	Date: 1/19/2024 10:55:31 AM	
What county de	epartment will be in cha	arge of reviewing thes	e reports?	
Number: 3	Author: t26100	Subject: Highlight	Date: 1/17/2024 10:29:08 AM	

ŝ

negative impact to long-term soil health and future agricultural viability. BMPs should preserve topsoil, reduce or eliminate compacted soils, test and design the project with regard for protection of existing soil profile below 12 inches, include robust long-term soil health monitoring protocols, invasive species prevention, and establish and maintain native, deep-rooted vegetative ground cover.

(d) Subsurface Drain Tile Survey, Avoidance & Mitigation Plan

- Documentation and mapping of existing drain tile systems within the entire project area including elevation, location, and size of tile inlet and outlets
- (ii) Plan for relocation, removal or restoration of tile damaged during construction
- (iii)Description of long-term maintenance and plan for ongoing review of existing and newly constructed tile systems (if applicable).

(e) Tre-construction Soil Health Analysis and Long-Term Soil Monitoring Plan

- (i) Prior to construction, a soil analysis shall be conducted and assessed by a third-party professional to establish baseline soil health.
- (ii) Required sampling protocol:
 - 1. Pre-Construction and Post- Construction Baseline Surveys
 - (a) One sampling location per zone shall be created based on random sample method or soil type, with each zone not to exceed 20 acres.
 - (b) Two samples shall be collected from each sampling location (for example, the plow layer from 0 to 8 inches and subsoil from 8 to 16 inches).
 - (c) Each sample shall consist of a minimum of 10 subsamples collected from disparate

Number: 1	Author: t26100	Subject: Highlight Date: 1/17/2024 10:26:27 AM
Number: 2	Author: t26100	Subject: Sticky Note Date: 1/19/2024 10:56:23 AM
Does the county	/ have any similar requi	irements for other development or businesses in the county?
Number: 3	Author: t26100	Subject: Highlight Date: 1/17/2024 10:26:30 AM

locations surrounding the sample location in each zone Samples shall be analyzed for soil health and soil chemical parameters during the same seasonal period and at the same sampling locations once prior to construction and once postconstruction to establish a baseline.

- (d) In-field assessment resource evaluations shall be performed in conjunction with soil health testing for the purpose of tracking compaction, soil organic matter and aggregate stability indicators.
- (e) Soil sample analyses shall utilize a laboratory testing program that includes standard chemical analysis for Phosphorous, Potassium, Calcium, Sulfur, pH, Cation Exchange Capacity (CEC), base saturation, and organic matter, and soil health analyses for soil respiration, wet aggregate stability, and active (permanganate oxidizable) carbon.
- 2. Year 5 through end of project life
 - (a) Same sampling protocol as above except frequency shall occur once every five years.
 - (b) Third-party evaluation and report on soil condition changes against baseline data throughout the lease period. Frequency of reporting shall match sampling protocol.
- (f) Soil Protection and Compaction Avoidance
 - (i) Plan should include, at a minimum, a narrative or plan for LID construction practices and methods to be used during each stage of construction for protecting and preserving topsoil. Practices and methods should address, at a minimum, topsoil removal, segregation, stockpiling, replacement during backfill, and respreading, grading minimization, compaction prevention, wet weather conditions, and postconstruction decompaction.

 All project areas in agricultural production at the time of permit issuance, shall be seeded with temporary cover within three months of commencement of pre-construction/civil activities (mobilization) if disturbance is not intended to occur within two months.

(g) Erosion and Sediment Control

(i) The applicant agrees to conduct all roadwork and other site development work in compliance with a national pollutant discharge elimination system (NPDES) permit as required by the state department of natural resources and comply with requirements as detailed by jurisdictional authorities during the plan submittal. If subject to NPDES requirements, the applicant must submit the permit for review and comment, and an erosion and sediment control plan before beginning construction. The plan must include both general "best management practices" for temporary erosion and sediment control both during and after construction and permanent drainage and erosion control measures to prevent damage to local roads or adjacent areas and to prevent sediment-laden run-off into waterways.

(h) Stormwater Management Plan

- (i) For the purposes of pollutant removal, stormwater rate and runoff management, flood reduction and associated impacts, the applicant shall provide a detailed analysis of pre- and post-development stormwater runoff rates for review by local jurisdictional authorities. Such review may incorporate infiltration components consistent with practices as detailed in the state stormwater management manual.
- R. Vegetation Management Plan. The application must include a vegetation management plan with the primary function of promoting long term soil health, through plant stand persistence, plant diversity, and use of deep-rooted perennials by utilizing recognized establishment and maintenance practices for native vegetation. The Vegetation Management Plan shall include:
 - (1) A description of the site characteristics including project location, size of the project in terms of acres, existing vegetation, current land uses, soils on and adjacent to the site using, topography with and adjacent to project site using 2' contours, and a description of the general hydrologic conditions of the site and adjoining areas noting any significant features

99

(public waters, water bodies, drainage ways, wetlands, farmed wetlands, restorable wetlands, sinks, hydric soils, etc.).

- (2) A description of the management areas with maps including but not limited to the following: areas under the arrays, perimeter plantings, and any other designated management areas within or adjacent to the site.
- (3) A description of the management objectives for each management area including:
 - (a) Short-term management objectives for each area (seed establishment 0-5 years). The emphasis will be on management strategies used during the vegetation establishment phase such as: cover crop and soil stabilization, weed and non-native species management, targeted re-seeding, etc.
 - (b) Long term management objectives for each area (5 years after establishment to end of permit) such as: target goals such as the percentage of the site covered by native species, development of a monitoring plan, and management strategies such as supplemental seeding.
- (4) Establishment and management practices including:
 - (a) Site preparation (schedules/sequence of planned construction, planting, and management activities).
 - (b) Eliminating soil compaction prior to seeding.
 - (c) Seedbed preparation.
 - (d) Invasive species prevention.
 - (e) Cover crop planting and temporary covers.
 - (f) Establishment methods in years 0-5.
 - (g) Management methods in year 6 and beyond.
 - (h) Grazing practices (if applicable).
- (5) Seeding and planting practices including:
 - (a) Seed mixes (names, ounces/acre in Pure Live Seed), seeds per sq ft., % of mix based on seeds per sq ft). A complete list of seeds shall be provided as well as a map denoting the seed mix areas.

Prior to seed procurement, seed origin shall be added to the list of seeds.

- (i) At a minimum, ground under and around the solar array shall be planted with a perennial vegetated ground cover that includes a mix of perennial grasses and wildflowers that will preferably result in short stature prairie with a diversity of forbs and flowering plants that bloom throughout the growing seasons. Perennial vegetation (grasses and forbs) used shall be native on a regional basis (preferably to lowa) but where appropriate to the ground cover plan goals, may also include other naturalized and non-invasive species which limit noxious and invasive species encroachment, provide habitat for pollinators and wildlife, build soil health, and/or provide other ecosystem services (i.e. clovers). Non-native species shall be limited to the following: legumes, not exceed 20 seeds per square foot and grasses, not to exceed 15 seeds per square foot.
- (ii) Wherever native vegetation is discussed, including in the Woodbury County Utility Scale Solar Scorecard, native vegetation shall be defined as seed mix plan that meet criteria as described within the United States Department of Agriculture (USDA) Natural Resource Conservation Service (NRCS) Iowa 327 Conservation Cover Standard and supporting reference documents developed through the use of the Iowa NRCS Native Seed Calculator, or any other similar standard as approved.
- (iii)Cover Crop and other short-term seeding methods shall be utilized for the purpose of site stabilization for all areas in agricultural production within three months of commencement of pre-construction/civil activities (mobilization) if planned disturbance is not intended to occur within 2 months of the time of permit issuance, preventing growth of noxious and invasive species, and aide in long term vegetative establishment. In addition to seed criteria specified above cover crop choice(s) shall meet or exceed 80% by volume of Pure Live Seed at time of use, be seeding date and zone appropriate for the selected species and be based on minimum thresholds as described within the USDA - NRCS Iowa 340 Cover Crop Standard, or other similar standard as approved.

- (b) If visual screening is part of the project, provide a complete list of plantings as well as the size of the plantings.
- (c) Summarize steps taken to ensure that any pesticides used at or near the site will not drift and impact native vegetation.
- (d) Describe how planting will be conducted in each area (array, perimeter, detention area, etc.) including the sequence of planting, time of planting, and planting method.
- (6) Vegetation monitoring and adaptive management practices to be used on site including:
 - (a) Construction monitoring. For compliance with the Agricultural Impact Mitigation Plan, a third-party qualified site monitor shall be required to be present on site during construction to ensure soil health is maintained.
 - (b) Vegetation establishment and monitoring plan. A qualified thirdparty independent monitor shall complete vegetation monitoring activities and provide reports to Woodbury County staff. Reports shall be submitted annually during the establishment phase (first 5 years) and every three years afterwards. Reports shall include: summary of site conditions and management activities, description of adaptive management actions implemented, description of any management challenges, an evaluation on whether the project is meeting stated management objectives.
 - (c) Adaptive management practices. Adaptive management approach shall use the results of the annual report and other site visits to determine measures necessary to achieve the stated management objectives.

S. Wildlife and Habitat Assessment and Mitigation Plan

(1) The applicant shall submit a Wildlife and Habitat Assessment and Mitigation Plan detailing strategies to avoid, or mitigate for, detrimental impact to existing habitat and wildlife resulting from the construction, operation, maintenance and/or decommissioning of the solar project. Consideration of established migration patterns, emphasis on habitat fragmentation avoidance, and allowance for limited wildlife movement into and through the array zones via wildlife friendly fencing design shall be considered. (2) Inced array areas are limited to 160 acrust before establishment of a pyildlife corridor shall be required.

(3) Solar panels, structures, electrical equipment, and fencing, excluding power lines for interconnection, through established drainageways. Drainageways shall be defined as stream corridors and open ditches containing perennial flow throughout the majority of the growing season.

T. Emergency Response Plan.

- (1) The applicant shall submit an emergency response plan prior to any ground disturbance at the project site detailing the planned response actions that will be taken by the solar facility operator, including any battery energy storage systems in the event of an emergency situation. These actions are intended to minimize health risks to personnel and people in the surrounding community, as well as minimize adverse impacts to the environment.
 - (a) The plan shall include, but is not limited to, a detailed narrative of response procedures and the facility representatives responsible for management of the following plausible contingencies that could occur at the facility: natural disaster/severe weather, fire, security incident, capacity/transmission, environmental, chemical, pipeline (if applicable), and medical. It shall include procedures for a site evacuation, designated egress routes and emergency staging areas.
 - (b) The plan shall include a stand-alone section detailing the emergency response protocols specific to battery energy storage areas (if applicable).
 - (c) The plan shall be developed in coordination with local first responders, Woodbury County Emergency Management & Woodbury County Public Health personnel.
- U. Future Operators. Future operators, successors, assignees, or heirs shall agree in writing to accept and to conform to all conditions of approval in the staff report. Prior notice to the County of the intent to sell or transfer ownership shall be done in a timely manner. Such agreement shall be filed with and accepted by the County before the transfer to a new operator, successor, assignees, or heirs shall be effective.

2. Utility-Scale Battery Energy Storage Systems Overlay District (US-BESSOD)

A. **Purpose and Intent.** The Utility-Scale Battery Energy Storage Systems Overlay District (US-BESSOD) is intended to be mapped as an overlay of the Agricultural 102

60

Number: 1	Author: t26100	Subject: Highlight	Date: 1/17/2024 10:35:18 AM	
<i>p</i>				
Number: 2	Author: t26100	Subject: Highlight	Date: 1/17/2024 10:35:20 AM	
P				

Number: 3 Author: t26100 Subject: Sticky Note Date: 1/17/2024 10:39:31 AM Limiting fencing to 160 acre blocks will add a substantial amount of additional fencing to a solar project and would not guarantee wildlife would adhere to man-made 'wildlife corridors'.

Preservation (AP) Zoning District. The US-BESSOD zone is intended to allow for the orderly development of utility-scale battery energy storage projects. This section establishes an overlay district that serves the following purposes:

- To provide a reasonable and thoughtful balance to limited development and use of utility-scale battery energy storage systems in the AP Zoning District.
- (2) To encourage the continued role of agriculture as the primary economic sector in the unincorporated areas of Woodbury County and the continued preservation of its rural character.
- (3) To encourage development that conforms to the vision, goals, and policies in the Woodbury County Development plan.
- (4) To encourage sustainable and energy efficient development and reasonable access to renewable energy.
- B. Jurisdiction. This Ordinance is adopted by the Woodbury County Board of Supervisors and governs all lands within the unincorporated areas of Woodbury County, Iowa. This Ordinance and its provisions shall not apply to those properties or projects occurring within the incorporated cities of Woodbury County.
- C. Applicability. It shall be unlawful to construct, erect, install, alter or locate any US-SESOD within unincorporated Woodbury County, without first obtaining a Conditional Use Permit from the Woodbury County Board of Adjustment and the associated agreements from the Woodbury County Board of Supervisors or obtaining a Zoning Ordinance Map Amendment (Rezone) to the US-SESOD as outlined in this Ordinance.
 - No application for a US-SESOD shall be granted without first submitting all required information and documentation, and paying all associated fees to the County.
- D. Zoning Ordinance Map Amendment (Rezone) Required. In addition to all submittal requirements of Section 2.02.4 of this Ordinance for a Zoning Ordinance Map Amendment, this Section sets the requirements specific to the US-BESSOD.
- E. **Geographic Location and Area Limitations.** The US-BESSOD shall be geographically located in those areas currently zoned Agricultural Preservation (AP). The US-BESSOD shall be capped to 9,500 acres over the Agricultural Preservation (AP) Zoning District. No more than 9,500 acres shall be established as the overlay of the Agricultural Preservation (AP) Zoning District. Each granted Zoning Ordinance Map Amendment (rezone) shall reduce the cap by the

number of acres approved in each rezone until the original cap is reduced to 0.

- F. Allowed Uses. The specific land uses allowed as principal allowed, conditional and accessory in the AP Zoning District are allowed in the US-BESSOD in addition to the following use(s) which are hereby established as allowed uses:
 - Utility-Scale Battery Energy Storage Systems Overlay District (US-BESSOD)
- G. **Dimensional Standards.** Section 3.04 includes a table of comparative dimensional standards for all zones. The dimensional standards of the AP Zoning District shall apply to the US-BESSOD unless otherwise stated in this Ordinance.
- H. **Supplemental regulations.** All pertinent provisions of Article 5, Supplemental Regulations, shall apply to uses and development in the US-BESSOD.
- I. Notification Requirements. To assist in providing adequate notice to interested parties, the application for a Zoning Ordinance Map Amendment (Rezone) to the US-BESSOD shall:
 - (1) Within 14 days of filing the rezoning application with the Woodbury County Community and Economic Development Department, mail a notice via first class mail to property owners and tenants within one (1) mile of the subject site explaining the request and identifying the subject property.
 - (2) Prior to the application being heard at the Planning and Zoning Commission meeting, the applicant shall host a public informational meeting held at a location reasonably accessible to all identified property owners.
 - (3) Applicants must mail a notice of the public informational meeting via first class mail to property owners and tenants within one (1) mile of the subject site.
 - (4) Applicants must submit a certified abstractor listing of the names and mailing addresses of all owners of real property lying within one (1) mile from the subject property with their application materials as required in this Ordinance.

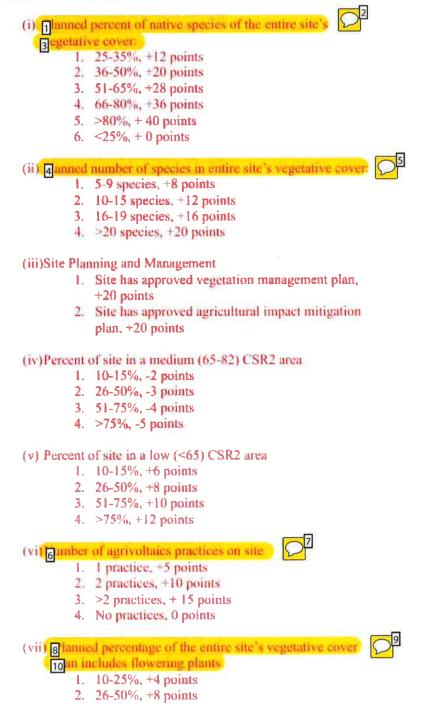
J. Review and Decision-Making Process

(1) Evaluation Criteria. The Planning and Zoning Commission shall base their recommendation and the Board of Supervisors shall base their decision on the requested zoning ordinance map amendment to the US- ESO on the following criteria:

- (a) The proposed US-BESSOD will be in harmony with the general purpose and intent of this Ordinance and the goals, objectives and standards of the general plan.
- (b) The proposed US-BESSOD will not have a substantial or undue adverse effect upon adjacent property, the character of the neighborhood, traffic conditions, parking, utility facilities, and other factors affecting public health, safety and general welfare.
- (c) The proposed US-BESSOD will be located, designed, constructed and operated in such a manner that it will be compatible with the immediate neighborhood and will not interfere with the orderly use, development and improvement of surrounding property.
- (d) Essential public facilities and services will adequately serve the proposed US-BESSOD.
- (e) The proposed US-BESSOD will not result in unnecessary adverse effects upon any significant natural, scenic or historic features of the subject property or adjacent properties.
- (f) The proposed use or development, at the particular location is necessary or desirable to provide a service or facility that is in the public interest or will contribute to the general welfare of the neighborhood or community.
- (g) All possible efforts, including building and site design, landscaping and screening have been undertaken to minimize any adverse effects of the proposed use or development.
- (h) Compatibility and conformance with the policies and plans of other agencies with respect to the subject property;
- (i) Consideration of the Corn Suitability Rating 2 (CSR2) of the property;
- (j) Consideration of a slope no greater than 10%;
- (k) Compatibility with other physical and economic factors affecting or affected by the proposed US-BESSOD;
- Conformance with Woodbury County Utility Scale Solar Scorecard. All projects shall meet the minimum passing threshold

105

of 100 Points in the Woodbury County Utility Scale Solar Scorecard, as enumerated below:



Number: 1	Author: t26100	Subject: Highlight	Date: 1/17/2024 10:41:57 AM
Number: 2	Author: t26100	Subject: Sticky Note	Date: 1/17/2024 10:43:19 AM
This should not	apply to BESS. BESS are	e much more concentra	ated facilities, more akin to a substation than a solar array.
Number: 3	Author: t26100	Subject: Highlight	Date: 1/17/2024 10:41:59 AM
Mumber: 4	Author: t26100	Subject: Highlight	Date: 1/17/2024 10:43:40 AM
Number: 5	Author: t26100	Subject: Sticky Note	Date: 1/17/2024 10:43:34 AM
Same comment	as above.		
Number: 6	Author: t26100	Subject: Highlight	Date: 1/17/2024 10:43:48 AM
Number: 7	Author: t26100	Subject: Sticky Note	Date: 1/17/2024 10:43:58 AM
Not applicable t	to BESS.		
Number: 8	Author: t26100	Subject: Highlight	Date: 1/17/2024 10:44:17 AM
Number: 9	Author: t26100	Subject: Sticky Note	Date: 1/17/2024 10:44:13 AM
Not applicable t	o BESS.		
Number: 10	Author: t26100	Subject: Highlight	Date: 1/17/2024 10:44:20 AM

- 3. 51-75%, +12 points
- 4. >75%, +16 points
- 5. No flowering plants, -15 points

(viii) lanned seasons with at least three blooming species

- Bresent Series (A eri
 - Spring (April May), +5 points
 Surger (June Asymptotic Structure)
 - 2. Summer (June August), +5 points
 - 3. Fall (September October), ±5 points

(ix)Percentage of site that is graded

- 1. 0-10%, +20 points
 - 2. 10-30%, +10 points
 - 3. 30-50%, 0 points
 - 4, >50%, -10 points

(x) Increased Setbacks

- No non-participating dwellings within 300° of project boundaries, 0 Points
- No non-participating dwellings within 500° of project boundaries, +30 points
- No non-participating dwellings within 750' of project boundaries, +35 points
- No non-participating dwellings within 1000' of project boundaries, +40 points
- No non-participating dwellings within 1250° of project boundaries, +45 points

(Ni 4 werage Solar Height

- >24", +5 points
 - >26", +10 points
- 3. >28", +15 points
- 4. >30", +20 points
- 5. >32", +25 points

(xii) Exceptional Good Neighbor Practices

- Good neighbor payments for adjacent nonparticipating landowners, +10 points
- Good neighbor payments for tenant farmers displaced by the project, ±10 points
- 3. Agreement to source labor locally, +15 points.

(m) Any other relevant factors.

(2) Planning and Zoning Commission Recommendation. The Planning and Zoning Commission shall review and make a recommendation on the

Number: 1	Author: t26100	Subject: Highlight Date: 1/1	7/2024 10:44:24 AM	
Number: 2	Author: t26100	Subject: Sticky Note Date: 1/1	7/2024 10:44:38 AM	
Not applicable	to BESS.			
Number: 3	Author: t26100	Subject: Highlight Date: 1/1	7/2024 10:44:26 AM	
Number: 4	Author: t26100	Subject: Highlight Date: 1/1	7/2024 10:44:31 AM	
Number: 5	Author: t26100	Subject: Sticky Note Date: 1/1	7/2024 10:44:44 AM	

proposed US-BESSOD to the zoning district map as follows:

- (a) Hearing required. The Planning and Zoning Commission shall conduct a public hearing on the proposed US-BESSOD in accordance with this Ordinance.
- (b) Notification. Public notification of the Planning and Zoning Commission hearing on the proposed US-BESSOD of the official zoning map shall be as required by subsection 2.02-1. B(1). Such notices shall provide information on the time, date, and location of the hearing and a brief description of the proposed change to the US-BESSOD.
- (c) Time Limit for Recommendation. A recommendation to the Board of Supervisors for approval, approval with conditions or disapproval on the proposal, shall be made within 35 days of the conclusion of the public hearing unless the petitioner consents to an extension of time. If no recommendation is made within 35 days from the conclusion of the public hearing, the issue will be forwarded to the Board of Supervisors with no recommendation.
- (3) Board of Supervisors Action. Following receipt of the recommendation of the Planning and Zoning Commission, the Board of Supervisors shall consider and act upon a proposed amendment to the zoning district map as follows:
 - (a) Hearing Required. The Board of Supervisors shall conduct a public hearing on the proposed US-BESSOD in accordance with the procedures outlined in this Ordinance.
 - (b) Notification. Public notification of the Board of Supervisors hearing on the proposal shall be as required in this Ordinance.
 - (c) Decision. Following the public hearing, the Board of Supervisors may:
 - (i) Defer consideration of the proposal; or
 - (ii) Reject the proposal; or
 - (iii)Proceed subject to subsections (iv) and (v) below, to adopt an ordinance approving the amendment to the zoning district map.
 - (iv)Super majority required. A 60 percent majority of the Board of Supervisors shall be required to adopt the

proposed amendment of the US-BESSOD if the owners of more than 20 percent of either (a) the area of the subject property or (b) the area or real property lying within 500 feet of the subject property file a written objection prior to the conclusion of the public hearing.

- (v) The Board of Supervisors may impose restrictive conditions upon approval of an amendment to the US-BESSOD if, before the conclusion of the public hearing, the owner agrees to the conditions in writing.
- K. Application Materials. Utility scale battery energy storage systems that are meant to store and/or supply energy for the primary purpose of wholesale or retail sales of generated electricity, and that are proposed either as part of a utility scale solar project or wind farm or as a standalone project requires rezoning to the US-BESSOD. A complete application shall include the following:
 - (1) Major site plan required. A major site plan shall be submitted and reviewed prior to the approval of a utility scale battery energy storage system. This site plan shall also include the following in addition to other requirements in this Ordinance:
 - (a) Power and communications lines.
 - (b) A preliminary equipment specification sheet that documents the proposed battery energy storage system components, inverters and associated electrical equipment that are to be installed. A final equipment specification sheet shall be submitted prior to the issuance of building permit.
 - (2) Additional information. In addition to all submittal requirements of a major site plan and rezoning application, the application for the battery energy storage system shall include the following:
 - (a) Property legal descriptions. Legal descriptions shall be submitted for the subject property (leased and/or owned) on which the battery energy storage system will be located.
 - (b) Pre-construction survey of nearby roads that may be impacted by construction of the facility.
 - (c) Interconnection agreement.
 - (d) Operation and maintenance plan.

- (e) Tile investigation report.
- (f) Emergency response plan.
- (g) Decommissioning plan.
- (h) Setback analysis showing the minimum setback requirements, or any agreed on greater setback provisions, are met by the project.
- (3) Site and structure requirements.
 - (a) Setbacks.
 - (i) All components of the battery energy storage system shall be setback at least two hundred (200) feet from a property line or right-of-way.
 - (ii) All components, except the interconnection point, installed as part of the battery energy storage system shall be setback at least five (500) hundred feet from the nearest property line including an occupied structure not located on the subject property. However, if the developer of the facility can obtain and record with the County Recorder a written, signed, and notarized statement from the owner of the property containing said structure waiving this setback, the minimum setback from may be reduced to two hundred (200) feet.
 - (iii)If the battery energy storage system is to be installed in conjunction to a new utility-scale solar facility, the battery energy storage system shall be sited so as to be located within the interior of said facility, with the banks of solar panels lying between the battery energy storage system and the edges of the facility.
 - (iv)All components of the battery energy storage systems shall be setback a minimum of one hundred and twenty (120) feet from the centerline of all stream corridors and open ditches containing perennial flow throughout the majority of the growing season.
 - (b) Height. Battery energy storage system shall not exceed the maximum height for the zoning district in which it is located.
 - (c) Fencing Requirements. The battery energy storage system including all mechanical equipment, shall be enclosed in fencing,

71

with a self-locking gate, and shall be a primarily woven wire or agricultural style fencing. The fence shall contain appropriate warning signage that is posted such that is clearly visible on the site. The warning signage shall include the type of technology associated with the battery energy storage system, any special hazards associated, the type of suppression system installed in the area of the battery energy storage system, and 24-hour emergency contact information, including reach-back phone number. Security fences, gates and warning signs must be maintained in good condition until the installation is dismantled and removed from the site.

- (d) Landscape buffer and screening. In an effort to mitigate any potential negative effects and reduce the visual impact of the facility, the perimeter of the facility shall be landscaped to create a visual screen from neighboring properties. Landscaping shall be installed within a planting area around the facility, in accordance with the following standards:
 - (i) The landscaping buffer shall preferably use trees, shrubs, grasses and forbs that are native to Iowa, or where appropriate may include naturalized and noninvasive species.
 - (ii) The landscaping buffer shall use a combination of trees and plants to provide a vegetative screen. Trees shall be at least six (6) feet tall within three (3) years of installation and shall have a minimum mature height of twelve (12) feet or the height of any fencing, whichever is taller.
 - (iii)The planting area shall be located immediately adjacent to and outside the use area and shall extend no further than fifty (50) feet beyond the outside of the use area, which includes the security fence, required parking areas, required stormwater infrastructure, or other structures or infrastructure required or proposed with the development.
 - (iv)At the discretion of the approving authority, the minimum mature height of vegetative screening may be modified where the applicant can show good cause or practical difficulty.
 - (v) If the battery energy storage system is being constructed within the interior of a utility-scale solar facility, Planning and Zoning staff may waive or modify the requirements in

this subsection specific to battery energy storage systems.

- (e) Floodplain considerations. Utility scale battery energy storage systems are considered to be maximum damage potential structures and facilities for purposes of the floodplain district regulations.
- (4) Avoidance and Mitigation of Damages to Public Infrastructure.
 - (a) Roads. Applicants shall adhere to the Woodbury County Road Use and Repair Agreement, and in doing so, shall identify all roads to be used for the purpose of transporting batteries, parts, cement, and/or equipment for construction, operation or maintenance of the US-BESSOD and obtain applicable weight and size permits from the impacted road authorities prior to construction.
 - (b) Existing road conditions. Applicant shall conduct a preconstruction survey, in coordination with the impacted local road authorities to determined existing conditions of roads identified pursuant to Section 5.09.2 A(4)(b). The survey shall include photographs or video and written documentation of the condition of the identified road facilities. The applicant is responsible for on-going road maintenance and dust control measures identified by the Woodbury County Engineer during all phase of construction.
 - (c) Drainage system. The applicant shall be responsible for repair of damage to public drainage systems stemming from construction, operation or maintenance of the installation.
- (5) Operation and maintenance plan. The applicant shall submit a plan for the operation and maintenance of the battery energy storage system, including all necessary services, frequency of service, preventative maintenance measures, and monitoring. The operation and maintenance plan should include at a minimum:
 - (a) Preventative maintenance practices and schedules for all on-site equipment.
 - (b) Annual reporting and verification to county on the status or changes to ongoing service schedule.
 - (c) Noise. The one (1) hour average noise generated by from the battery energy storage system, components, and associated ancillary equipment shall not exceed a noise level of fifty-five (55) dBA as measured from the occupied dwelling of any adjacent property containing an existing residential structure. Applicants may submit equipment and component manufacturer noise ratings

at the time of application to demonstrate compliance. If the ambient sound pressure level exceeds 55 dBA, the standard shall be the ambient Leq (equivalent continuous sound pressure level) plus 5 dBA.

- (i) At the discretion of the approving authority, the applicant may be required to provide a baseline noise evaluation study completed by a board certified professional by the Institute of Noise Control Engineering (INCE), or an appropriately licensed Professional Engineer (PE) prior to construction of the proposed solar site.
- (ii) To document decibel level if there is a complaint on an operational system, at the discretion of the Zoning Administrator, the owner shall commission a report providing Operating Sound Pressure Level measurements from a reasonable number of sampled locations at the property line of any adjacent property containing an existing residential structure or any property zoned residential to demonstrate compliance with this standard. Report shall be completed by a board certified professional by the Institute of Noise Control Engineering (INCE), or an appropriately licensed Professional Engineer (PE).
- (iii)The owner(s) of an adjacent property may voluntarily agree, by written waiver, to a higher noise level.
- (d) Issue resolution protocols. Contact information for responsible party to address issues that may arise (damaged equipment causing excessive noise, etc.).
- (e) Disposal/recycling plan for damaged or obsolete facility equipment or hazardous waste. No storage of inoperable or obsolete equipment shall be allowed to remain on-site. Site operator shall be responsible for the cleanup of debris related to storm damage.
- (f) Fire safety compliance. The applicant shall document and describe how the fire safety system and its associated controls will function and be maintained in proper working order.
- (g) Storm water management considerations.
 - (i) A run-off catch basin or other similar facility may be required to prevent contaminants from leaving the project area. If required, the applicant shall describe how the basin

113

will be maintained for the life of the project.

- (ii) Applicant shall contact the Iowa Department of Resources and Woodbury Soil and Water Conservation District to request recommendations for stormwater management practices to be used on the site. These recommendations may be considered by the Planning & Zoning Commission and the Board.
- (6) Tile Investigation Report. The applicant must submit a tile investigation report for the entire project area, identifying all drain tiles located therein. The applicant shall maintain and protect all drain tiles located within the project area and shall repair or replace any drain tiles damaged as a consequence of the installation or removal of the battery energy storage system and/or associated components.
- (7) Emergency Response Plan. A copy of the approved emergency response plan shall be given to the system owner, the local fire department, and local fire code official. A permanent copy shall also be placed in an approved location to be accessible to facility personnel, fire code officials, and emergency responders. The emergency operations plan shall include the following information:
 - (a) Procedures for safe shutdown, de-energizing, or isolation of equipment and systems under emergency conditions to reduce the risk of fire, electric shock, and personal injuries, and for safe startup following cessation of emergency conditions.
 - (b) Procedures for inspection and testing of associated alarms, interlocks, and controls.
 - (c) Procedures to be followed in response to notifications from the battery energy storage system, when provided, that could signify potentially dangerous conditions, including shutting down equipment, summoning service and repair personnel, and providing agreed upon notification to fire department personnel for potentially hazardous conditions in the event of a system failure.
 - (d) Emergency procedures to be followed in case of fire, explosion, release of liquids or vapors, damage to critical moving parts, or other potentially dangerous conditions. Procedures can include sounding the alarm, notifying the fire department and Woodbury County Emergency Management, de-energizing equipment, and controlling and extinguishing the fire.

- (e) Procedures for dealing with battery energy storage system equipment damaged in a fire or other emergency event, including maintaining contact information for personnel qualified to safely remove damaged battery energy storage system equipment from the facility.
- (f) Other procedures as determined necessary by the County to provide for the safety of occupants, neighboring properties, and emergency responders.
- (g) Procedures and schedules for conducting drills of these procedures and for training local first responders on the contents of the plan and appropriate response procedures.
- (8) Decommissioning and site restoration plan. The decommissioning and site restoration plan shall address and/or ensure the following standards:
 - (a) Disposal of all solid and hazardous waste in accordance with local, state, and federal waste disposal regulations.
 - (b) The anticipated life of the battery energy storage system.
 - (c) The estimated decommissioning costs and method of ensuring funds will be available. Estimates for the total cost for decommissioning the site shall be determined by a Licensed Engineer. Salvage value shall not be included in the cost estimate. Cost estimate shall include a mechanism for calculating adjusted costs over the life of the project.
 - (d) The manner in which the site will be restored, including a description of how any changes to the surrounding areas and other systems adjacent to the battery energy storage system, such as, but not limited to, structural elements, building penetrations, means of egress, and required fire detection suppression systems, will be protected during decommissioning and confirmed as being acceptable after the system is removed.
 - (e) A listing of any contingencies for removing an intact operational energy storage system from service, and for removing an energy storage system from service that has been damaged by a fire or other event.
 - (f) Following a continuous one-year period in which no energy is stored, or if substantial action on construction or repairs to the project is discontinued for a period of one year, the permit holder will have one year to complete decommissioning of the battery energy storage system. At the discretion of the zoning

administrator, the continuous one-year period that triggers decommissioning may be extended if the applicant demonstrates ongoing commitment to the project through activities such as but not limited to making lease payments or documentation of ongoing maintenance or repairs.

- (i) Decommissioning shall be completed in accordance with the approved decommissioning plan.
- (ii) The landowner or tenant shall notify the Zoning Director both when the project is discontinued and when decommissioning is complete.
- (g) At the discretion of the approving authority, financial surety may also be required.
- (9) Future Operators. Future operators, successors, assignees, or heirs shall agree in writing to accept and to conform to all conditions of approval in the staff report. Prior notice to the County of the intent to sell or transfer ownership shall be done in a timely manner. Such agreement shall be filed with and accepted by the County before the transfer to a new operator, successor, assignees, or heirs shall be effective.
- (10) Compliance with local, state and federal regulations. Utility scale battery energy storage systems shall comply with applicable local, state and federal regulations.



January 22, 2024

Dan Priestly Zoning Administrator Woodbury County

Re: Proposed Utility-Scale Solar Energy Systems

Dear Dan,

I am writing on behalf of the City of Sioux City ("City"). The City has reviewed the *Preliminary Staff Report for the Considerations for the Permitting of Utility-Scale Solar Energy Systems in Unincorporated Woodbury County, Iowa revision dated January 10, 2024*. The City would like to express several concerns regarding the proposed utility-scale solar energy systems zoning:

1. The City of Sioux City and Woodbury County have been working extensively together to develop the Southbridge Industrial Park and the area south of the airport to bring new industry, job growth, and investment to Sioux City and Woodbury County. This effort has included significant taxpayer investment in streets, utilities, and rail in this area.

As a critical part of this effort the City of Sioux City, City of Sgt. Bluff, and Woodbury County have also partnered to plan and construct a new 1-29 interchange that will increase access and marketability of the Southbridge Industrial Park and the surrounding area.

Page 48 of the Preliminary Staff Report states:

It is imperative to note that multi-acre utility-solar sites can reduce the amount of available land in the General Industrial (GI) areas for other developmental purposes. Acres taken out for utility-solar could impact the benefits of services ran to industrial areas such as sewer and water.

The City shares this concern and believes that large utility-scale solar energy systems in this area may hamper these efforts and create an obstacle to further industrial development in the area, and we request a setback be required in this critical area.

- An additional concern relates to Sioux Gateway Airport. FAA review is required for many types
 of development that may impact pilot safety. Large-scale solar panels may present a potential risk.
 We request any approvals include a required FAA review and approval within 2 miles of the airport.
- 3. At the same time the City is experiencing growth of new residential and commercial areas. The shortage of available quality housing continues to provide major challenges in attracting business and workforce growth in Iowa communities. A recent study indicated housing demand in Iowa is

expected to grow by 42,000 households by 2030. We have a concern that large industrial-scale solar-energy systems located too close to the City may impede this beneficial community growth.

To address these concerns the City respectfully requests a setback be required from City corporate boundaries. The City would support the creation of a protected area of two (2) miles from a city's corporate boundary and also a requirement of FAA consultation and approval. These protected areas would be similar to the recently approved requirements for wind turbines located in Woodbury County.

The City of Sioux City supports the efforts of Woodbury County to provide renewable energy sources. The City also supports solar energy systems as an accessory use to industrial development. However, there are significant concerns that the location of industrial-scale solar-energy systems may have a substantial negative impact on the potential growth of the City's residential and industrial areas. Therefore, I urge you to consider a revised version of this proposal that includes a protected setback area from a City's corporate boundary. If City Staff can be of any assistance as you work on these proposals, please feel free to contact us. Thank you for your consideration.

Sincerely

Robert E. Scott Mayor City of Sioux City



Office of

ENERGY EFFICIENCY & RENEWABLE ENERGY

SOLAR ENERGY TECHNOLOGIES OFFICE

Solar Energy Technologies Office

The Potential of Agrivoltaics for the U.S. Solar Industry, Farmers, and Communities

APRIL 17, 2023

Solar Energy Technologies Office »

The Potential of Agrivoltaics for the U.S. Solar Industry, Farmers, and Communities



MICHELE BOYD

Michele Boyd is the program manager of the Strategic Analysis and Institutional Support team within the Solar Energy Technologies Office.

MORE BY THIS AUTHOR

1



A farmer harvests crops at Jack's Solar Garden, a 1.2 megawatt community solar garden and agrivoltaics research site in Colorado. Photo by Werner Slocum / National Renewable Energy Laboratory

This blog post was originally published as an article in **PV Tech POWER**.

Large-scale solar energy installations are a relatively new form of development in many rural areas. Solar energy development can create clean energy, jobs, and other economic benefits in these communities. At the same time, the conversion of agricultural land, which tends to be flat and sunny, to solar energy development can raise local concerns that delay or derail projects. Agrivoltaics – the co-location of solar energy installations and agriculture beneath or between rows of photovoltaic panels – has the potential to help ease this land-use conflict.

To address climate change, the Biden-Harris Administration set a goal to decarbonize the electricity sector by 2035. Solar energy, which currently provides about 4% of U.S. electricity supply, has a key role in this decarbonization. According to the U.S. Department of Energy's *Solar Futures Study*, solar energy could supply as much as 40% of U.S. electricity by 2035. This level of solar deployment₁ <u>Sould of Agentication</u> <u>Amber Widman</u> <u>Amber Midman</u> <u>Amber Midman Amber Midman</u> <u>Amber Midman</u> <u>Amber Midman Amber Midman</u> <u>Amber Midman Amber Midman Am</u>

Agrivoltaics is still a nascent business model. Based on data collected so far by the National Renewable Energy Laboratory, there are over 2.8 GW of agrivoltaic sites in the U.S., the majority of which involve sheep grazing and/or pollinator habitat. Growing crops under solar panels has been largely confined to research test plots, though this is beginning to change. At least five commercial solar-crop sites are operating in Colorado, Massachusetts, and Maine.

A few states are encouraging the construction of agrivoltaics through incentives or research. Massachusetts has enacted a feed-in tariff adder of \$0.06/kWh for agrivoltaic projects through its Solar Massachusetts Renewable Target (SMART) program. New Jersey authorized an agrivoltaics pilot program of up to 200 MW on unpreserved farmland and funded an R&D system at the Rutgers New Jersey Agricultural Experiment Station. Colorado has also funded agrivoltaics research.

Agrivoltaics has the potential to help farmers adapt to climate change and diversify their income through land lease payments or other business structures. Research in the drylands of Arizona found that farming under solar panels can decrease evaporation of water from the soil and potentially reduce irrigation requirements. Agrivoltaics can also improve crop yield and crop resistance in extreme weather, such as droughts. Adding farming to existing solar energy sites is being explored as an approach to increase access to land for historically disadvantaged groups, such as Black and immigrant farmers. At the same time, questions remain for farmers about how to do agrivoltaics, including which crops are suitable in a shaded environment.

For the solar industry, agrivoltaics has the potential to facilitate siting of solar installations, improve solar PV panel performance by cooling the panels, and lower

Received from Amber Widman

operations and maintenance deats by high miting the deed for mowing. Yet the capital costs of agrivoltaics tend to be higher than traditional solar development due to modified system structures and more complex design and installation. To make agrivoltaics a widely available option for developers, questions about cost, worker safety, liability, and other business, legal, and regulatory issues will need to be addressed.

For communities, agrivoltaics could help keep farmland in production – and help sustain rural farmland economies. More research is needed, however, to understand whether – and under what conditions – communities are likely to support solar development if it combines both energy and agriculture.

All agrivoltaic stakeholder groups – from developers to farmers to financiers and insurers – will need to understand each other's priorities and establish common goals to realize the potential benefits. Communities will need to see tangible benefits from agrivoltaics.

To help bring agrivoltaics to maturity, DOE's research is examining how agrivoltaics can impact both agriculture and energy production and how agrivoltaics can fit into agricultural communities and economies, including public perceptions. Our projects, like the **AgriSolar Clearinghouse**, are providing technical assistance and developing resources to lower the barrier of entry for agricultural producers and solar developers. We are collaborating with the U.S. Department of Agriculture on foundational research to help understand the economic value and tradeoffs and ecological impacts of agrivoltaics projects. DOE is also funding the development of new technologies that could facilitate agrivoltaics and help lower the cost premium.

Agrivoltaics is not a panacea for all farmland conservation or solar development needs, but it is a potential tool in the toolbox for meeting our climate goals, supporting farmers by keeping farmland in production, and supporting the economies of rural communities.

Learn more about agrivoltaics research funded by the U.S. Department of Energy Solar Energy Technologies Office.

Received from Amber Widman 1/22/24 - Zoning Commission Public Hearing

Farm. Food. Life.

modern farmer

FARM

FOOD

NEWS


RESEARCH, TECHNOLOGY

Crop and Energy Production Merge in Iowa Project

2024 2024

Terri Queck-Matzie

A new study underway at lowa State University explores how farming and solar energy might coexist.



The IO-acre Alliant Energy Solar Farm at lowe State University is the first utility scale agrivoltaics research project in the Midwest.

Photography courtesy of Alliant Energy

Solar power may be the answer to the world's future energy needs. But its benefit is limited if it hampers our ability to produce food.

Using farmland for solar panels, especially in the agriculture-heavy Midwest, is fraught with controversy. "There is concern that solar energy will prevent land from being used for farming," says Matt O'Neal, professor of entomology and Henry A. Wallace Chair for Sustainable Agriculture at Iowa State University.



5

0

Q

POPULAR

When Not Farming is the Best Use of Land

Jennifer Cole

What Do Farmers Do During The Winter?

Lindsay Campbell

Meet the Ranchers Trying to Restore Grasslands

Emily Baron Cadloff

8 Tips for Growing The Sweetest Melons

Brian Barth

In Her New Book, Molly Yeh Goes Back to Basics

Emily Baron Cadloff

EXPLORE MODERN Farmer

NIMALS	E
00D &	н
RINK	

A

F

D

NVIRONMENT

Received from Amber Widman What if the two could co-exist?^{1/22/24} - Zoning Commission Public Hearing

A new study underway at Iowa State University seeks to answer that question.

"Solar panels don't have to be disruptive. It doesn't mean farming the land has to stop," says O'Neal. "We want to look at possibilities and profitability."

A multi-disciplinary team of ISU professors, graduate and undergraduate students is working with Alliant Energy through a public-private partnership to study the potential of agrivoltaics, the simultaneous use of areas of land for both solar panels and agriculture. The team includes horticulturalists, economists, environmentalists, sociologists, engineers and even entomologists.

The project is the first of its kind. "There has been research conducted, but not on a utility scale," says Nick Peterson, Strategic Partnerships Manager with Alliant Energy, "and not in a public/private partnership with a land grant university."

There has also been little research conducted in the Midwest, the heart of agriculture, where farmland is gold.

The solar farm

Alliant Energy completed construction on the 10-acre Alliant Energy Solar Farm on the ISU research farms near Ames, Iowa in the fall of 2023. Managed by the ISU College of Agriculture and Life Sciences, the research farms are used to study livestock production and the agriculture industry.

Alliant designed, built, owns and will operate and maintain the 3,300 solar panels and 16 inverters at an ultimate estimated cost of around \$4 million.

The ISU team will plant fruits and vegetables beneath and among the panels to measure not only plant growth but the effect on energy production.

"One of the questions before the electrical engineers is the effect of the vegetation on the panels," says Peterson. "Engineers know from previous study, particularly out of Colorado, that panels that are cooled can absorb more energy. What we're studying now is how different types of panels and vegetation impact energy production." IMMIGRATION LIFESTYDLE PLANTS POLITICS TECHNOLOGY

MEET THE MODERN FARMER

Received from Amber Widman The solar array consists of two types of panels free solar array consists of two types of panels of two types of panels of the solar array consists of two types of panels of the solar array consists of two types of tw

Fixed panels are like those often found on rooftops. As the name implies, they stay in one fixed position. For scientific method purposes, the lowest edge of the panel sits at two heights, five feet or 2.5 feet.

Tracker panels move with the sun. They are placed at five or eight feet. All panels are bi-facial, meaning they absorb sunlight on both sides.

Horticulturalists are growing raspberries, strawberries, summer squash, peppers and broccoli, along with control grasses. The first of the raspberries and the grass mix went in this fall. The remainder of the crops will be planted in the spring.

Traditional Iowa crops such as corn and soybeans were avoided due to the need for large equipment and the small acreage.

Issues such as harvest timing and growing season will be studied, as well as climatic impacts. O'Neal sees specific varieties eventually being developed for the environment.

The harvested crops will be sold to the university's dining halls.

The crops, along with flowering perennials, were chosen with natural attraction of pollinators in mind, and the project will include beehives, with researchers studying how the bees develop and what kind of honey they produce. Other projects in various parts of the country have utilized sheep grazing in their agrivoltaics, but livestock was ruled out at ISU due to limited area and water availability.

"Bees are livestock, too," says O'Neal.

More questions

While the bees, plants and energy production are under study, sociologists and economists will weigh in.

Sociologists will study public perception of agrivoltaics and solar power in general. Researchers will look at how such a project could affect a community and will track how information based on science leads to future community decisions.

86

7

Received from Amber Widman

"There are valid concerns about R&W and Win Semmers in Relificite,"^{ing} says O'Neal. "People are leery about ag land being used for recreation, urban development or energy production." Wildlife conservation is a concern, including pollinators. Some see solar arrays as disruptive to agriculture, Iowa's top industry. "This project will give the public a chance to see if various modifications to a solar farm make these sitings more palatable."

"The bottom line is this is Iowa, and we should be growing things," says Peterson. "For us to be good stewards of our customers, we need to be looking at how we can maximize land use."

For Alliant Energy, the economics of power production are front and center. Peterson says 52 percent of Alliant's energy comes from a mix of renewable sources such as wind and solar. The rest comes from natural gas and a few remaining coal plants set to retire by 2040.

A three-person economics team will study the cost and profitability of the solar farm. "Every step can be costly," says Hongli Feng, assistant professor at the ISU Department of Economics, "from the land to the ground preparation, to the seeds and equipment and labor."

Based on the cost tracking, the team will create an enterprise budget tool for farmers and solar field developers.

The basic business model is based on reality.

"The land lease agreement between ISU and Alliant Energy follows what landowners might experience if the energy company chooses a site on their land," says O'Neal. "We want to look at what that relationship would be like."

"Much of the existing research is regionally specific," adds Feng. "We need to see how it applies to Iowa and the Midwest."

The partnership

Alliant Energy has been active in research conducted by ISU's Electric Power Resource Center for more than 60 years. According to EPRC director Anne Kimber, the center's research focuses on integrating renewable energy into the existing structure that wasn't designed for it. Received from Amber Widman In addition to the ongoing respected, Lower Strategic Phila Leaving year strategic plan for operational sustainability, which includes goals for tripling the use of renewable energies and ultimately, carbon neutrality.

"ISU called Alliant to explore what sustainable energy production on the research farm might look like," says Peterson. "ISU has added several new facilities to its research farm in recent years, including a feed mill and a turkey teaching and research facility. These projects give students the opportunity to learn agriculture and the agriculture industry firsthand, but they come with operating costs."

The Alliant Energy Solar Farm will produce 1.375 MW of power at maximum capacity, enough to power the equivalent of around 200 homes. The renewable energy ISU receives will offset a portion of the university's annual carbon emissions.

That alone is a pragmatic goal. But Ray Klein, director of partnerships at Iowa State University's College of Agriculture and Life Sciences, saw more opportunity. He proposed leveraging the project for academic and ag industry research.

The result was a four-year, \$1.8-million grant from the US Department of Energy, the largest grant awarded by the agency for such a project.

The research

Iowa State University is a land-grant teaching college, and the project includes surveys, seminars and field days to share findings with agriculture producers and the public through Iowa State University Extension and Outreach.

"When we first started this, ISU's priority was that they be able to share what we learned," says Peterson.

The information may be especially useful in the growing farm-totable sector of ag production, where producers often operate on smaller tracts of land and sell locally, and food produced in agrivoltaics systems may more immediately go into local food systems impacting food availability.

"Local food systems are the next level of diversity in ag," says Peterson. "This opens up a new avenue for farming that is coupled with renewable energy. I'm hoping we can develop the research base

Received from Amber Widman to show if agrivoltaics is viable,¹/27/21 algoring Completion Public Hearing part of the world."

"This is unbiased research," adds Ajay Nair, an ISU professor of horticulture. "We will report what we find, and people can decide whether this is a system that is feasible or not.."

Kimber sees benefits beyond food and energy. "There are a lot of communities who are thinking about community solar arrays," she says. "Imagine if the community also gets to have gardens associated with those arrays? You're starting to build community around that. I think that's worth working on."

Sign up for your Modern Farmer Weekly Newsletter

Enter your email

Subscribe

🗹 Subscribe 🔻

Join the discussion

B I U - 5 i i i 19 小 � {} [+]

Most Voted 💌

۵

This site uses Akismet to reduce spam. Learn how your comment data is processed.

4 COMMENTS

Mike N. © 15 days ago

There seems to be a lot of hostility to utility scale solar in Iowa right now. A large solar project near Palo IA has become a lightning rod for the anti solar crowd. Meanwhile suburban sprawl metastasizes from around urban areas swallowing up vastly more farmland, yet there seems to be little outcry over that. I do agree that any solar project put on decent farmland should at a minimum integrate some form of agrovoltaics, even if it is to

Purdue agrivoltaic farming structures and software harvest solar power at lower cost and with minimal impact on crop yield



Purdue University researchers in the colleges of Agriculture and Engineering have created agrivoltaic structures that optimize the amount of electricity generated by solar farms. The modules are mounted lower than traditional solar structures and rotate to form a near-vertical structure when farm equipment needs to pass. (Purdue University photo/Mitch Tuinstra)

Download Image

(https://www.purdue.edu/uns/images/2023/agrivoltaic-structuresLO.jpg)

Received from Amber Widman

Innovative modules created at the College of Agriculture and College of Engineering are mounted low and rotate to allow farm equipment to pass

WEST LAFAYETTE, Ind. – Purdue University researchers have improved upon traditional solar energy structures used in agrivoltaic farming, a sustainable system that generates electricity from the sun while row crops like corn, rice, soybeans and wheat concurrently grow on the same land.

The patent-pending Purdue structures and software optimize food production for farmers and maximize solar energy production. Research about the improved agrivoltaic panels was published in the January 2023 issue of the peer-reviewed IEEE Journal of Photovoltaics (https://ieeexplore.ieee.org/document/9928413). It also has been published in the Journal of Photovoltaic Technology and Nature Sustainability and presented at IEEE Photovoltaic Specialists conferences.

Rakesh Agrawal (https://engineering.purdue.edu/ChE/people/ptProfile?id=3942), the Winthrop E. Stone Distinguished Professor of Chemical Engineering from Purdue's Davidson School of Chemical Engineering (https://engineering.purdue.edu/ChE), said farmland in the United States already is used to generate energy from wind.

"But wind farms depend on the availability of wind energy and are limited to certain regions of the world," Agrawal said, "whereas sunlight is available at most locations where farming is done, and photovoltaics, or PV, can be deployed at a much larger scale. However, use of PV panels on agriculture farmland requires sharing solar photons between food and energy that must be carefully optimized."

Traditional agrivoltaic structures cast shadows, which decrease crop yield. <u>Mitch Tuinstra</u> (<u>https://ag.purdue.edu/department/agry/directory.html#/mtuinstr</u>) is a Purdue University professor of plant breeding and genetics, the Wickersham Chair of Excellence in Agricultural Research and scientific director of the <u>Institute for Plant Sciences</u> (<u>https://ag.purdue.edu/plantsciences/</u>) in the <u>College of Agriculture</u>

Received from Amber Widman

(https://ag.purdue.edu/). He said traditional structures are incompatible with large-scale agriculture because they are mounted high to allow farm equipment to freely move around them,

"The increased height requires a deeper foundation for the structures, which dramatically increases the cost of the solar farms," Tuinstra said. "Our modules are mounted much lower, comparable to traditional solar farms, which makes our system more affordable and decreases the time needed for a return on investment."

The Purdue agrivoltaic structures use a dual, off-axis rotation system and sensors to optimize the amount of electricity generated and the amount of light that crops receive.

"The key idea is that when farm equipment needs to pass, the modules will rotate to form a near-vertical structure," Tuinstra said. "At other times, the modules will track the sun as usual."

Muhammad Ashraful Alam

(https://engineering.purdue.edu/ECE/People/Archives/ptProfile?resource_id=3171), the Jai N. Gupta Professor of Electrical and Computer Engineering in the Elmore Family School of Electrical and Computer Engineering

(https://engineering.purdue.edu/ECE), said the Purdue agrivoltaic structures can be implemented for full-scale farming and use current farm equipment.

"The system is designed with row crops in mind like corn, soybeans, wheat and rice," Alam said. "The dimensions of these structures have been fine-tuned to allow sunlight, rain and shadows to reach plants as needed. They also withstand harsh weather conditions including heavy rain and strong wind."

Agrawal, Alam and Tuinstra created the structures and software and disclosed them to the Purdue Research Foundation Office of Technology Commercialization (https://otc.prf.org/), which applied for a patent on the intellectual property. Industry partners seeking to further develop the inventions should contact Will Buchanan (https://otc.prf.org/staff/will-buchanan/), wdbuchanan@prf.org

Received from Amber Widman (mailto:wdbuchanan@prf.org)???DOII <u>2020</u> (https://inventions.prf.org/innovation/7392) and 2021-AGRA-69267 (https://inventions.prf.org/innovation/7877).

The next steps to bring these improved agrivoltaic structures to market include partnering with a solar energy developer.

"This is translational research. An industrial partnership or partnership with solar farm installation companies, preferably in Indiana, is the next step," Tuinstra said.

About Purdue University

Purdue University is a top public research institution developing practical solutions to today's toughest challenges. Ranked in each of the last five years as one of the 10 Most Innovative universities in the United States by U.S. News & World Report, Purdue delivers world-changing research and out-of-this-world discovery. Committed to hands-on and online, real-world learning, Purdue offers a transformative education to all. Committed to affordability and accessibility, Purdue has frozen tuition and most fees at 2012-13 levels, enabling more students than ever to graduate debt-free. See how Purdue never stops in the persistent pursuit of the next giant leap at <u>https://stories.purdue.edu</u> (<u>https://stories.purdue.edu</u>).

About Purdue Research Foundation Office of Technology Commercialization

The Purdue Research Foundation Office of Technology Commercialization

(https://otc.prf.org/) operates one of the most comprehensive technology transfer programs among leading research universities in the U.S. Services provided by this office support the economic development initiatives of Purdue University and benefit the university's academic activities through commercializing, licensing and protecting Purdue intellectual property. In fiscal year 2021, the office reported 159 deals finalized with 236 technologies signed, 394 disclosures received and 187 issued U.S. patents. The office is managed by the Purdue Research Foundation, which received the 2019 Innovation and Economic Prosperity Universities Award for Place from the Association of Public and Land-grant Universities. In 2020, IPWatchdog Institute ranked Purdue third nationally in

14

startup creation and in the top¹²⁰² for patents. The Purdue Research Foundation is ¹⁵ private, nonprofit foundation created to advance the mission of Purdue University. Contact **otcip@prf.org (http://otcip@prf.org)** for more information.

Writer/Media contact: Steve Martin, sgmartin@prf.org (mailto:sgmartin@prf.org)

Sources: Rakesh Agrawal, agrawalr@purdue.edu (mailto:agrawalr@purdue.edu)

Muhammad Ashraful Alam, alam@purdue.edu (mailto:alam@purdue.edu)

Mitch Tuinstra, mtuinstr@purdue.edu (mailto:mtuinstr@purdue.edu)

Research Foundation News

- <u>Treating diseases by eliminating protein aggregation in the brain, pancreas</u> (<u>http://www.purdue.edu/newsroom/releases/2024/Q1/treating-diseases-by-eliminating-protein-aggregation-in-the-brain-pancreas.html</u>)
- Quantum Research Sciences receives U.S. Air Force's first Quantum Computing
 Phase III contract
 (http://www.purdue.edu/newsroom/releases/2024/Q1/quantum-research sciences-receives-u.s-air-forces-first-quantum-computing-phase-iii contract.html)
- <u>NutraMaize receives three-year, \$460,455 USDA NIFA research grant to address heat stress in laying hens</u> (<u>http://www.purdue.edu/newsroom/releases/2024/Q1/nutramaize-receives-three-year-460,455-usda-nifa-research-grant-to-address-heat-stress-in-laying-hens.html</u>)
- <u>USDA determines Insignum AgTech corn plants can be sold and grown without</u> <u>restriction (http://www.purdue.edu/newsroom/releases/2023/Q4/usda-</u> <u>determines-insignum-agtech-corn-plants-can-be-sold-and-grown-without-</u> <u>restriction.html)</u>

Received from Amber Widman

 <u>Purdue University wins patent infringement lawsuit against STMicroelectronics</u> (<u>http://www.purdue.edu/newsroom/releases/2023/Q4/purdue-university-wins-</u> patent-infringement-lawsuit-against-stmicroelectronics.html) LOCAL COVERAGE

Home // Local Coverage // Environment

'Pollinator-friendly' solar farms can be a boon for bees. In Mass., they're not always easy

05:01 (i) </>

November 06, 2023 By Barbara Moran



The pollinator garden blooming with foxglove beardtongue at the Weld Research Building of the Arnold Arboretum. (Jesse Costa/WBUR)

On a sunny day last June, Brendan Keegan walked down a mulch path at the Arnold Arboretum, unlocked a chain-link fence and stepped into a jungle.

The jungle was a wildflower meadow in early summer bloom, with blossoms of foxglove beardtongue, common yarrow and wild bergamot — some nearly chin-high — swaying in the breeze. The plants grew so thick in places that it was hard to walk through.

17 DONATE

Received from Amber Widman 1/22/24 - Zoning Commission Public Hearing

WBUR is a nonprofit news organization. Our coverage relies on your financial support. If you value articles like the one you're reading right now, give today.

"If you just look at a couple square feet, you can really get a sense of the abundance that we have growing within this meadow," said Keegan, a horticulturist at the Arboretum and chief caretaker of the meadow. "We're hoping to attract as many pollinators as possible, and to make a good habitat for as wide a variety of species as possible."

It seemed to be working; bees, flies and other insects bobbed and weaved among the petals. It was a veritable pollinator paradise.

But what makes this meadow truly remarkable is its location: it's growing (mostly) underneath solar panels. The 1.2-acre solar farm at the Arnold Arboretum's Weld Hill research facility was one of the first "pollinator-friendly" solar farms built in Massachusetts.

The state now promotes the concept as a way to encourage both renewable energy and biodiversity — specifically, native pollinating insects, many of which are in decline. In 2020, Massachusetts began offering a small incentive to commercial solar farms that grew successful pollinator meadows amid the panels. It's a lesser-known, less-intensive form of so-called "agri-voltaics" — growing food or grazing animals on solar farms. The state developed the criteria for "pollinator-friendly" solar in partnership with the University of Massachusetts, Amherst's Clean Energy Extension.

18




Wildflowers growing beneath the solar arrays in the pollinator meadow at the Weld Research Building of the Arnold Arboretum. (Jesse Costa/WBUR)

For the Arboretum, the idea blossomed when its leaders decided to build a new solar array over an existing lawn. They wanted something more ecologically valuable than the typical gravel or turf grass underneath — what Arboretum Director William "Ned" Friedman called "the antithesis of biodiversity."

"We saw this as an opportunity to change a monoculture of grass into something that supports the ecosystem of an urban environment," said Friedman, who is also a biology professor at Harvard.

But building a meadow under a solar farm is a lot of work, even for an army of botanists. Arboretum experts came up with a list of native shade-tolerant plants, then hand-collected wild seed from more than 40 species. They cultivated the most stubborn seedlings in greenhouses, then planted the flowers into dirt that had been prepared by months of weed suppression. After the plants went in, Keegan spent years hand-weeding invasive species — a job that will never actually end.




Brendan Keegan, horticultural expert at the Arnold Arboretum, looks for signs of insect activity under rotting wood he placed beneath the solar arrays in the pollinator meadow. (Jesse Costa/WBUR)

Three years in, the meadow is just getting established, and the Arboretum plans to do a full plant and wildlife census next year. But they've already documented many species of pollinating insects, along with rabbits, foxes, voles, red-backed salamanders, and 20 species of birds — including four nesting among the solar panels.

Friedman calls it "magnificent."

"It is just a buzzing hum of insects going nuts," he said. "I would love to see this along the interstates. All these places where we have these panels — how beautiful would it be if you had this instead of grass?"

Friedman isn't the only one thinking like this: more than a dozen states currently have some sort of pollinator-friendly solar program. In Massachusetts, 45 planned projects have been certified so far, and about 17 of those have been built.




A finch nest beneath one of the solar arrays in the pollinator garden at the Weld Research Building of the Arnold Arboretum. (Jesse Costa/WBUR)

But the Arboretum's success can be tough to replicate for commercial solar farms that don't have an army of botanists on hand.

"Wildflowers — you would think, you just throw the seed down and they would grow," said Lawrence Cook, the senior project manager with <u>PureSky Energy</u>. "They're wildflowers! They grow everywhere! Unfortunately, they need a little bit of encouragement."

PureSky Energy operates 11 solar farms in Massachusetts and is building more; two of the sites have pollinator meadows. Cook gave a tour of a 30-acre farm in Douglas. Walking around, there's a sea of blue solar panels with some occasional flowers and a couple bees.

It looks more pollinator-friendly than, say, gravel, but not quite pollinator nirvana. That's partly because the meadow was recently mowed to suppress weeds, a standard practice while native plants are still getting started. Pollinator meadows can take three to five years to establish, and this one has a few years to go.



Wallum Lake Solar Farm in Douglas consists of 22,400 solar panels on 30 acres. (Jesse Costa/WBUR)

Getting the pollinator-friendly stamp of approval in Massachusetts is not easy. The Douglas site's <u>"silver" certification</u>, for instance, requires that 50% of a solar farm's footprint be planted with native seeds, which must include at least three species of blooming wildflowers each season. To welcome wildlife, the farm should also include bee boxes, bird houses and gaps in the fence to let turtles and and other critters through. Regular inspections keep developers honest.

"We have pretty strict requirements," said Zara Dowling, a research fellow at the UMass Clean Energy Extension. Dowling convened the team of experts who designed the criteria, and said that the Massachusetts rules are tougher than most other states'.

"You could put a lot of clover down, that's cheap," she said. "That's going to help some generalist bee species. But we're really focused on the native pollinators."




A bumble bee pulls itself into a foxglove beardtongue flower at the Weld Hill Research Building of the Arnold Arboretum. (Jesse Costa/WBUR)

For all this work, certified farms earn a fraction of a cent more per kilowatt-hour for their solar energy. The extra money is designed to help developers recoup the costs of creating the meadow — things like seed, topsoil and labor — within the lifetime of the solar farm.

"It was done as a way to cover your costs, and for the most part it does that," Cook said. "But if there's any issues in the establishment, it doesn't cover any of the additional costs."

Cook said the meadow in Douglas has struggled with erosion; workers had to haul in new topsoil and seed to replant a couple washed-out sections. For some developers, the meadow becomes "a real millstone around the neck," Cook said.

In fact, some solar farms in the state have withdrawn from the program over financial concerns.



Lawrence Cook of PureSky Energy at Wallum Lake Solar Farm in Douglas. (Jesse Costa/WBUR)

Some developers are also skittish, said Dowling, because the state is currently reviewing its solar incentives; there's concern that the pollinator program could diminish or disappear.

This seems unlikely, given that Massachusetts' 2022 climate law requires the state's solar incentive program to include a rebate for pollinator-friendly solar. A spokesperson for the Massachusetts Department of Energy Resources said that the agency is now working on a proposal to finalize the pollinator incentive, but did not provide details.

Cook said they're sticking with their pollinator farm in Douglas regardless, because "it's the right thing to do."

Building the farm in Douglas — like many in Massachusetts — required cutting down acres of forest. The project was contentious, and Cook said he hopes the meadow can address some of the habitat loss.

"If you're going to do solar and you have to cut down trees, then I think 'pollinator' is the least you can do, to kind of reset the balance with nature," he said. "It's a different habitat. But it is a needed and important habitat, nonetheless."

While some argue that cutting down forest for a solar farm is never a good idea, pollinator meadow or no, the state has set ambitious goals for solar energy, and where to put all those solar panels will continue to be controversial. Massachusetts wants to maye from albout Angigawaits cofes alar capacity today to around 30 gigawatts by 2050, while preserving the most valuable land and forest. Some solar will go onto rooftops, but some will be built on land.

Proponents say pollinator meadows could offer a way to preserve — or even create wildlife habitat by turning barren solar farms into living ecosystems, and could make green energy a little greener.

This segment aired on November 6, 2023.

Related:

- Want to help local pollinators? Here are 15 tips
- Want to help the planet? Rethink your lawn
- Mass. can expand solar without chopping so much forest, report says
- Farms Will Harvest Food And The Sun, As Mass. Pioneers 'Dual-Use' Solar
- The world's insect population is in decline and that's bad news for humans



Barbara Moran Correspondent, Climate and Environment Barbara Moran is a correspondent on WBUR's environmental team. More...



Contact Us

(617) 353-0909

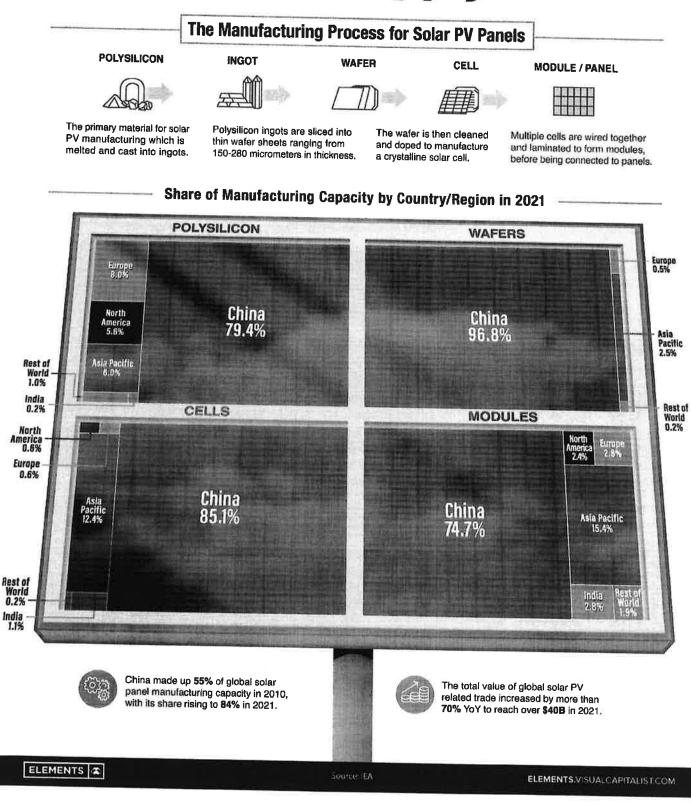
info@wbur.org

890 Commonwealth Ave. Boston, MA 02215

More ways to get in touch.

25

Who Controls the Solar Panel Supply Chain?



Use This Visualization

26

E

Received from Amber Widman

China's Dominance in the Solar Panel Supply Chain

Many governments are investing in renewable energy sources like solar power, but who controls the manufacturing of solar photovoltaic (PV) panels?

As it turns out, China owns the vast majority of the world's solar panel supply chain, controlling at least 75% of every single key stage of solar photovoltaic panel manufacturing and processing.

This visualization shows the shares held by different countries and regions of the key stages of solar panel manufacturing, using data from the International Energy Agency (IEA).

Solar Panel Manufacturing, by Country and Stage

From polysilicon production to soldering finished solar cells and modules onto panels, China has the largest share in every stage of solar panel manufacturing.

Even back in 2010, the country made the majority of the world's solar panels, but over the past 12 years, its average share of the solar panel supply chain has gone from 55% to **84%**.

China also continues to lead in terms of investment, making up almost two-thirds of global largescale solar investment. In the first half of 2022, the country invested \$41 billion, a 173% increase from the year before.

Country/Region	Solar Panel Demand	Average Share of Solar Panel Manufacturing Capacity
China	36.4%	84.0%
Europe	16.8%	2.9%
North America	17.6%	2.8%
Asia-Pacific	13.2%	9.1%
India	6.9%	1.3%
Rest of the World	9.1%	0.8%

Source: IEA

Note: Percentages may not add up to 100% due to rounding

After China, the next leading nation in solar panel manufacturing is India, which makes up almost 3% of solar module manufacturing and 1% of cell manufacturing. To help meet the country's goal of 280 gigawatts (GW) of installed solar power capacity by 2030 (currently 57.9 GW), in 2022 the Indian government allocated an additional \$2.6 billion to its production-linked incentive scheme that supports domestic solar PV panel manufacturing.

Alongside China and India, the Asia-Pacific region also makes up significant amounts of solar panel manufacturing, especially modules and cells at 15.4% and 12.4% respectively.

While Europe and North America make up more than one-third of the global demand for solar panels, both regions make up an average of just under 3% each across all stages of actually manufacturing solar panels.

Too Little Too Late to Diversify?

China's dominance of solar photovoltaic panel manufacturing is not the only stranglehold the country has on renewable energy infrastructure and materials.

When it comes to wind, in 2021 China built more offshore wind turbines than all other countries combined over the past five years, and the country is also the leading producer and processor of the rare earth minerals essential for the magnets that power turbine generators.

In its full report on solar panel manufacturing, the IEA emphasized the importance of distributing global solar panel manufacturing capacity. Recent unexpected manufacturing halts in China have resulted in the price of polysilicon rising to 10-year highs, revealing the world's dependence on China for the supply of key materials.

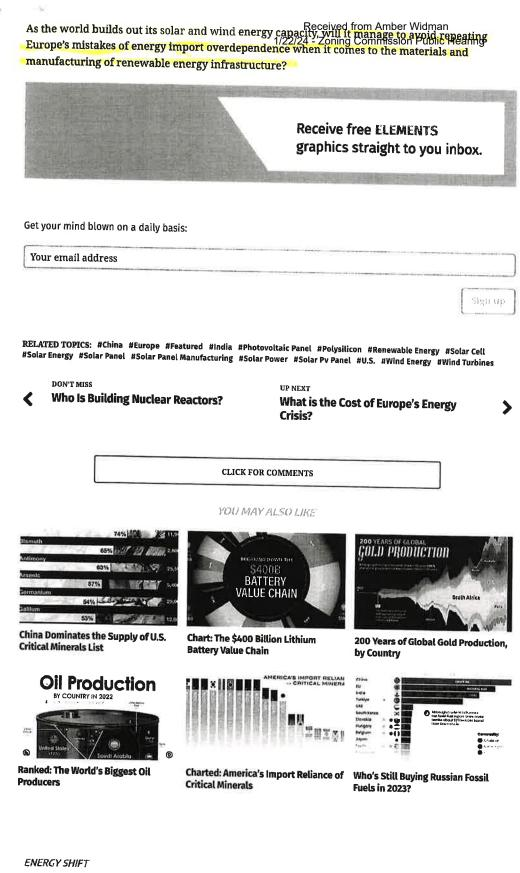
SUBSCRIBE

27

Receive updates when new visuals go live:

Your email address





China Dominates the Supply of U.S. Critical Minerals List

China was the world's leading producer of 30 out of 50 entries on the U.S. critical minerals list, according to the U.S. Geological Survey.








29 Register Sign In

< Share

Home News Sport Business Innovation Culture Travel Earth Video Live China uses Uyghur forced labour to make solar panels, says report



The global production of solar panels is using forced labour from China's Uyghur Muslims in Xinjiang province, an investigation has found.

Xinjiang produces about 45% of the world's supply of the key component, polysilicon, the research by the UK's Sheffield Hallam University says.

It says the material is obtained under a massive system of coercion, a claim denied by the Chinese authorities.

The report urges top panel makers to source the component elsewhere.

Solar panels are in huge demand because of climate change.

Polysilicon is extracted from mined quartz, and the research says the world's four biggest manufacturers use materials tainted by a massive system of coercion.

"The [Chinese] government claims that these programmes are in accordance with PRC [the People's Republic of China] law and that workers are engaged voluntarily, in a concerted government-supported effort to alleviate poverty," the report says.

"However, significant evidence - largely drawn from government and corporate sources - reveals that labour transfers are deployed in the Uyghur Region within an environment of unprecedented coercion, undergirded by the constant threat of re-

- China's hidden camps
 1/22/24 Zoning Commission Public Hearing
- Uyghur imams targeted in China's Xinjiang crackdown

• Who are the Uyghurs?

China is facing mounting criticism from around the world over its treatment of the mostly Muslim Uyghur population in the north-western Xinjiang autonomous region. Human rights groups believe China has detained more than a million Uyghurs over the past few years in what the state defines as "re-education camps".

There is evidence of Uyghurs being used as forced labour and of women being forcibly sterilised.

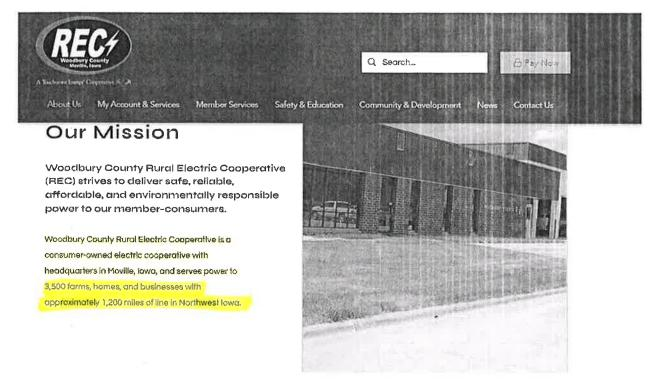


The BBC visits the camps where China's Muslims have their "thoughts transformed" The US is among several countries to have accused China of committing genocide and crimes against humanity through its repression of the Uyghurs.

China denies such allegations, saying it has been combatting separatism and Islamist militancy in the region.

Received from Christopher Widman 1/22/24 - Zoning Commission Public Hearing

15



Electricity that is supplied to the members of Woodbury County Rural Electric Cooperative is produced by two main fuel sources:

One source is failing water from the dams (Hydropower) on the Missouri River. These dams are operated by a branch of the government called Western Area Power Administration (WAPA). Hydropower is some of the cheapest power available to the members of Woodbury County REC.

The second source is coal from the mines in North Dakota and Wyoming. The coll is burned in power plants operated by Basin Electric Power Cooperative in Bismarck North Dakota. Basin Electric has some of the most efficient power plants in the industry which provides 60% of power supplied to Woodbury County REC members.

Although most of the county is now served, Woodbury County REC is in an area of steady growth. This growth is from new business and housing development moving into the metro Sioux Cify, Iowa, area. Because of these growth areas, Woodbury County REC must continually upgrade and expand its electric system to meet these needs.

Rural Electric Cooperatives strive to continue our work to meet the needs of our members and look to the future to identify areas to improve our service.

1

.

Received from Christoph 1/22/24 - Zoning Commission	3	
Waadbury County Movilia, Iowa	Q Search	A Pay Now
About Us My Account & Services Member Services Safety & Educa	ation Community & Development	News Contact Us

FOR HIM

Woodbury Count REC History

In 1935, less than 11% of all American farms had high line electric service available or any prospects of obtaining it at any time soon at a cost they could pay. In Woodbury County there were between two and three thousand farms without such service.

Recognizing this outstanding weakness in an otherwise great industrial nation, congress in 1936, through the Rural Electrification Act, attempted to find a solution to this problem. The act created a government agency called the Rural Electrification Administration (REA). REA made funds available on a loan basis, repayable over a period of years at interest, to private power companies, municipalities, cooperatives or other organizations who would use

ELECTRICITY FOR ALL WHEN NEIGHB(of central station electric service available.

It was assumed that these funds would be used largely by the then existing power companies to extend their rural service. However, few of them took advantage of the opportunity, probable because they doubted the potential for business in the area.

Finally a group of farmers in Indiana became disgusted with the lethargy and decided they were going to have the advantages of electricity on their farm even if they had to build the lines themselves, which they did. These farmer groups forming rural electric cooperatives and building their electric systems with the REA funds.

Back in Woodbury County, Iowa

D-	CA		ed from Christopher Widn oning Commission Public			4
Weedbury	County			Q		合 Pay Now
About Us	My Account & Services	Member Services	Safety & Education	Community & Development	News	Contact Us

Articles of Incorporation were drawn up and were approved by the Secretary of State on July 19, 1938. The cooperative was then a legal entity as a private corporation under the laws of the state of lowa.

On the 23rd day of July, 1938, the incorporators met to elect a Board of Directors as representatives of the members and to guide the course of the cooperative. Those elected were C.L. Brown, Merle Reed, A.S. Wendel, Loyd Baker, Ross Spencer, N.W. Topf and George Mohrhauser. The first meeting of the board was held that day and the following officers were elected: Brown, President; Mohnrhauser, Vice-President; Reed, Secretary and Wendel, Treasurer.

Plans were then formulated for the building of the first section of line. On March 9, 1939, the board employed Dale Schreiner as Project Superintendent and later named him General Manager.

The first contract for construction was let in the spring of 1939 to the Hoak Construction Company of Des Moines. The entire system was then served from one substation located about one mile east of Moville on highway 20. The office of the Cooperative was established at Moville, where it still remains, and the first of the line was energized on November 30, 1939. Wholesale power was purchased from the lowa Public Service Company.

With the reality of power now available in the rural areas, the cooperative was besieged with applications to extend the service. Hardly had the first section been completed when a new contract was let for an additional one hundred miles. This expansion continued until 1942 when World War II practically stopped all further building. During this period, from 1942 to 1946, the manager was given leave of absence to serve with the U.S. Engineer District Office in Omaha. During that time, George Rice of Mapleton, the system attorney, took over as acting manager. In 1946, the regular manager returned and expansion continued as material became available.

In 1956, power became available on a wholesale basis from the Bureau of Reclaimation; this power was brought to the substation near Hinton, Iowa. Woodbury REC together with ten other rural electric cooperatives in Northwest Iowa formed the Northwest Iowa Power Cooperative (NIPCO). NIPCO was incorporated and borrowed funds from REA to build some 750 miles of 69,000 volt transmission line from the Bureau substation to serve the eleven member cooperatives. This resulted in a material reduction in wholesale power costs.

Woodbury County Rural Electric Cooperative has approximately 1,123 miles of line serving 3,247 meters. The operation is strictly non-profit. Any revenues over and above the actual cost of delivering the power to their members is pro-rated back to these members on the basis of business done with the Cooperative. To date the Cooperative has paid out over \$3.2 million in capital credits to the membership. Today, Woodbury RECs total electric system is worth about \$20.7 million.

Although most of the county is now served, Woodbury County REC is in an area of steady growth. This growth is from new business and housing moving into the metro Sioux City, Iowa area. Because of the areas growth, Woodbury County REC must continually upgrade and expand its electric system to meet these needs. The work of rural electric cooperatives will never be completed.

		5			
REC/ Weedbury County Noville, fows			Q		合 Pay Now
About Us My Account & Services	Member Services	Safety & Education	Community & Development	News	Contact Us
Woodbury County Moville, Iowa	Му Ассо	unt 9 Services			
X	Member	Services			
1495 Humbolt Ave.	Safety &	Education			
Moville, IA 51039 Community & Development					
	News				
Email: helpdesk@woodburyrec.com	Contact	Us			
Tel: 1-800-469-3125					

© 2023 Woodbury County Rural Electric Cooperative | Non-Discrimination Statement | Privacy Policy

> with	Received from Christopher Widman	6
Landowner 🖊	Acres	
🗶 Leo Jochum	719.72	
T Gregory Jochum	543.74	
Wagner Farm Enterprises	192.5	
🗶 Anthony Harpenau 👘	189.33	
Wood Ward Douglas	119	
🖌 William Jochum	115	
₩ Bradley Jochum	115 79 Acres with Salar Ea. 79 76.2 on A6 Preservation L	rements
Ronald Wood	79	
Matthew Topf	76.2 On AG Preservation L	and
Russell Peterson	39.5	
Gwendolyn Hodges	39.5	
* Stephen Jochum	37.9	

* See attached easements.

Document Number: 2022-09651 Recorded: 8/5/2022 at 3:12:48.0 PM County Recording Fee: \$32.00 Iowa E-Filing Fee: \$3.60 Combined Fee: \$35.60 Revenue Tax: PATRICK F GILL AUDITOR & RECORDER Woodbury County, Iowa

7

Prepared by: **and Tehrn Fo:** Adam M. Runkle Starkey & Runkle, LLC 638 West Maple Street Hartville, OH 44632 **330**: **444. 9077** MEMORANDUM OF SOLAR OPTION AND LAND LEASE

THIS MEMORANDUM OF SOLAR OPTION AND LAND LEASE ("<u>Memorandum</u>") executed as of the <u>H</u> day of <u>Soly</u>, 2022 by and between <u>BRADLEY R. JOCHUM AND</u> <u>ANGELA M. JOCHUM, HUSBAND AND WIFE, AS JOINT TENANTS WITH FULL RIGHTS</u> OF SURVIVORSHIP, AND NOT AS TENANTS IN COMMON ("<u>Lessor</u>" or "<u>Grantor</u>"), whose address is 2498 Carroll Ave, Salix, IA 51052, and RENEWABLE ENERGY EQUITY PARTNERS 1, LLC, a Delaware limited liability company ("<u>Lessee</u>" or "<u>Grantee</u>"), whose address is 638 West Maple St., Hartville, OH 44632. Lessor and Lessee may hereafter be referred to as, together, the "<u>Parties</u>".

RECITALS

- A. Lessor and Lessee have entered into a certain a Solar Option and Land Lease ("Lease"), dated <u>7/94/9679</u> ("Effective Date"), whereby Lessor has agreed to lease to Lessee certain real property, together with access easement rights and an easement for the free and unobstructed collection and conversion of solar energy across said premises in Woodbury County, Iowa, and being more particularly described on the attached <u>Exhibit A</u> ("<u>Premises</u>").
- B. The Parties desire to enter into and record this Memorandum so that third parties will have notice of the interests of the Lessee in the Premises. Capitalized terms used in this, but not otherwise defined in this Memorandum shall have the meanings ascribed to them in the Lease.

NOW, THEREFORE, in consideration of the mutual covenants and obligations of the Parties contained in this Memorandum and in the Lease, and for other good and valuable consideration, the receipt and sufficiency of which are hereby acknowledged, the Parties agree as follows:

1. Lessor and Lessee have entered into the Lease to lease and demise the Premises for solar energy purposes and to grant access and solar easements, which include prohibiting any obstruction to the open and unobstructed access to the sun ("<u>Solar Easement</u>") throughout the entire

Premises to and for the benefit of the area existing horizontally three hundred and sixty degrees (360°) from any point where any "Solar Facility" is or may be located at any time from time to time (each such point referred to as a "Site") and for a distance from each Site to the boundaries of the Premises, together vertically through all space located above the surface of the Premises, that is, one hundred eighty degrees (180°) or such greater number or numbers of degrees as may be necessary to extend from each point on and along a line drawn along the surface from each point along the exterior boundary of the Premises. Pursuant to the Lease, Lessee has the exclusive right to use the Premises for solar energy purposes, together with certain related solar, access and other easement rights and other rights related to the Premises, all as more fully described in the Lease.

2. The initial term of the Lease ("<u>Option Period</u>") commences on the Effective Date and continues for a period of five years. If, prior to the expiration of the Option Period, Lessee has provided written notice to Lessor that it elects to extend the Lease term, the Lease shall be automatically extended for the Extended Term. The Extended Term shall commence on the Extended Term Date included in the Option Notice and continue until a date that is 30 years after the Extended Term Date unless sooner terminated in accordance with the terms of the Lease. Lessee has the right and option to extend the Extended Term for four additional periods of five years (each a "<u>Renewal Term</u>").

3. Subject in all respects to the terms and conditions of the Lease, Lessor has agreed that, from and after the Effective Date of the Lease, any right, title or interest created by Lessor in favor of or granted to any third party shall be subject to (i) the Lease and all of Lessee's rights, title and interests created thereby, (ii) any lien of any lender of Lessee's then in existence on the leasehold estate created by the Lease, and (iii) Lessee's right to create a lien in favor of any lender of Lessee's.

4. Lessee and any successor or assign of Lessee has the right under the Lease, without need for Lessor's consent, to do any of the following, conditionally or unconditionally, with respect to all or any portion of Lessee's right, title or interest in the Lease: hypothecate, mortgage, grant or pledge, or assign, sublease, transfer, or convey, provided that (i) any such assignment, transfer or conveyance shall not be for a period beyond the Term of the Lease; (ii) the assignee or transferee shall be subject to all of the obligations, covenants and conditions applicable to the Lessee; and (iii) Lessee shall be fully relieved from liability as to the rights, title and interest and obligations so assigned.

5. The Premises shall be held, conveyed, assigned, hypothecated, encumbered, leased, used and occupied subject to the covenants, terms and provisions set forth in this Memorandum and in the Lease, which covenants, terms and provisions shall run with the Premises, and shall be binding upon and inure to the benefit of the Parties, and the Parties' respective heirs, executors, administrators, successors and assigns.

6. The terms and conditions of the Lease are incorporated by reference into this Memorandum as if set forth fully herein at length. In the event of any conflict between the terms and provisions of the Lease and this Memorandum, the Lease shall control.

7. This Memorandum may be executed in counterparts, each of which shall be deemed an original and all of which when taken together shall constitute one and the same document.

[SIGNATURE PAGE FOLLOWS]

Received from Christopher Widman 1/22/24 - Zoning Commission Public Hearing 2022-09651 MESSED 80/85/2022 2 33 3 2 28 8 MNP Age 4 4 for 6

IN WITNESS WHEREOF, the Parties have executed this Memorandum as of the date set forth above.

LESSOR DLEY R. JOCHUM

STATE OF IOWA) SS: COUNTY OF WOODBURY

Before me, a Notary Public in and for the personally appeared BRADLEY R. JOCHUM AND ANGELA M. JOCHUM, HUSBAND AND WIFE who proved to me on the basis of satisfactory evidence to be the person whose name is subscribed to the within instrument and acknowledged to me that he executed the same in his authorized capacity, and that by his signature on the instrument, the person, or the entity upon behalf of which the person acted, executed the instrument.

I certify under PENALTY OF PERJURY under the laws of the State of Iowa that the foregoing paragraph is true and correct.

WITNESS my hand and official seal.

		Orin	τ.	
GIVEN UNDER MY HAND	AND SEAL OF OFFIC	CE on this a day	of July	,
2022.				

*

Signature Austin butzmann (seal)

1.

119

Received from Christopher Widman 1/22/24 - Zoning Commission Public Hearing 2022-09651 MESCE08/8/5/22/22/20332/2:28/87/MNP Rage 55fc666

LESSEE

RENEWABLE ENERGY EQUITY PARTNERS 1, a Delaware limited liability company

By:

Name: Erik Klein


Title: President

STATE OF OHIO)) SS: COUNTY OF STARK)

BEFORE ME, the undersigned authority, a Notary Public in and for said state, on this day personally appeared before me ERIK KLEIN, President, known or proved on acceptable evidence to me to be the person whose name is subscribed to the foregoing instrument, and acknowledged to me that he executed the same for the purposes and consideration therein expressed.

GIVEN UNDER MY HAND AND SEAL OF OFFICE on this 24 day of , 2022.

County of Residence My Commission Expires:



ADAM M. RUNKLE Attorney at Law NOTARY PUBLIC, STATE OF OHIO My Commission Has No Expitation Date Saction 147.03 O.R.C. Received from Christopher Widman 1/22/24 - Zoning Commission Public Hearing 2022-09651 MESCED8/8/5/2222 23:32:249 PMNP Eggs 6 0fc6 6

EXHIBIT A

Legal Description of Property

All of the following tracts or parcels of land, situated in Woodbury County, State of Iowa, consisting of 79 acres, more particularly described as follows:

The West Half of the Northwest Quarter (W_2 -NW₄) of Section Twelve (12), Township Eighty-seven (87) North, Range Forty-seven (47), West of the Fifth Principal Meridian, in the County of Woodbury and State of Iowa.

Deed Reference: Volume 731, Page 3031 of the Office of the Recorder of Woodbury County, Iowa.

PPN: 874712100003 (40.00 acres) and 874712100001 (39.00 acres)

Document Number: 2022-09652 Recorded: 8/5/2022 at 3:12:48.0 PM County Recording Fee: \$52.00 Iowa E-Filing Fee: \$3.97 Combined Fee: \$55.97 Revenue Tax: PATRICK F GILL AUDITOR & RECORDER Woodbury County, Iowa

Prepared by: and the Adam M. Runkle Starkey & Runkle, LLC 638 West Maple Street Hartville, OH 44632 330.499. 9071 MEMORANDUM OF SOLAR OPTION AND LAND LEASE

THIS MEMORANDUM OF SOLAR OPTION AND LAND LEASE ("<u>Memorandum</u>") executed as of the <u>24</u> day of <u>24</u>, 2022 by and between <u>GREGORY J. JOCHUM AND</u> <u>KRISTA D. JOCHUM, HUSBAND AND WIFE, AS JOINT TENANTS WITH FULL RIGHTS</u> OF SURVIVORSHIP, AND NOT AS TENANTS IN COMMON, A.K.A. GREGORY J. JOCHUM AND KRISTA D. JOCHUM, HUSBAND AND WIFE, AS JOINT TENANTS WITH RIGHT OF SURVIVORSHIP ("<u>Lessor</u>" or "<u>Grantor</u>"), whose address is 1629 270th St., Salix, IA 51052, and RENEWABLE ENERGY EQUITY PARTNERS 1, LLC, a Delaware limited liability company ("<u>Lessee</u>" or "<u>Grantee</u>"), whose address is 638 West Maple St., Hartville, OH 44632. Lessor and Lessee may hereafter be referred to as, together, the "<u>Parties</u>".

RECITALS

- A. Lessor and Lessee have entered into a certain a Solar Option and Land Lease ("Lease"), dated <u>1/04/9079</u> ("Effective Date"), whereby Lessor has agreed to lease to Lessee certain real property, together with access easement rights and an easement for the free and unobstructed collection and conversion of solar energy across said premises in Crawford County, Iowa, and being more particularly described on the attached <u>Exhibit A</u> ("<u>Premises</u>").
- B. The Parties desire to enter into and record this Memorandum so that third parties will have notice of the interests of the Lessee in the Premises. Capitalized terms used in this, but not otherwise defined in this Memorandum shall have the meanings ascribed to them in the Lease.

NOW, THEREFORE, in consideration of the mutual covenants and obligations of the Parties contained in this Memorandum and in the Lease, and for other good and valuable consideration, the receipt and sufficiency of which are hereby acknowledged, the Parties agree as follows:

1. Lessor and Lessee have entered into the Lease to lease and demise the Premises for solar energy purposes and to grant access and solar easements, which include prohibiting any

obstruction to the open and unobstructed access to the sun ("<u>Solar Easement</u>") throughout the entire Premises to and for the benefit of the area existing horizontally three hundred and sixty degrees (360°) from any point where any "<u>Solar Facility</u>" is or may be located at any time from time to time (each such point referred to as a "<u>Site</u>") and for a distance from each Site to the boundaries of the Premises, together vertically through all space located above the surface of the Premises, that is, one hundred eighty degrees (180°) or such greater number or numbers of degrees as may be necessary to extend from each point on and along a line drawn along the surface from each point along the exterior boundary of the Premises through each Site to the Lease, Lessee has the exclusive right to use the Premises for solar energy purposes, together with certain related solar, access and other easement rights and other rights related to the Premises, all as more fully described in the Lease.

2. The initial term of the Lease ("<u>Option Period</u>") commences on the Effective Date and continues for a period of five years. If, prior to the expiration of the Option Period, Lessee has provided written notice to Lessor that it elects to extend the Lease term, the Lease shall be automatically extended for the Extended Term. The Extended Term shall commence on the Extended Term Date included in the Option Notice and continue until a date that is 30 years after the Extended Term Date unless sooner terminated in accordance with the terms of the Lease. Lessee has the right and option to extend the Extended Term for four additional periods of five years (each a "<u>Renewal Term</u>").

3. Subject in all respects to the terms and conditions of the Lease, Lessor has agreed that, from and after the Effective Date of the Lease, any right, title or interest created by Lessor in favor of or granted to any third party shall be subject to (i) the Lease and all of Lessee's rights, title and interests created thereby, (ii) any lien of any lender of Lessee's then in existence on the leasehold estate created by the Lease, and (iii) Lessee's right to create a lien in favor of any lender of Lessee's.

4. Lessee and any successor or assign of Lessee has the right under the Lease, without need for Lessor's consent, to do any of the following, conditionally or unconditionally, with respect to all or any portion of Lessee's right, title or interest in the Lease: hypothecate, mortgage, grant or pledge, or assign, sublease, transfer, or convey, provided that (i) any such assignment, transfer or conveyance shall not be for a period beyond the Term of the Lease; (ii) the assignee or transferee shall be subject to all of the obligations, covenants and conditions applicable to the Lessee; and (iii) Lessee shall be fully relieved from liability as to the rights, title and interest and obligations so assigned.

5. The Premises shall be held, conveyed, assigned, hypothecated, encumbered, leased, used and occupied subject to the covenants, terms and provisions set forth in this Memorandum and in the Lease, which covenants, terms and provisions shall run with the Premises, and shall be binding upon and inure to the benefit of the Parties, and the Parties' respective heirs, executors, administrators, successors and assigns.

6. The terms and conditions of the Lease are incorporated by reference into this Memorandum as if set forth fully herein at length. In the event of any conflict between the terms and provisions of the Lease and this Memorandum, the Lease shall control.

7. This Memorandum may be executed in counterparts, each of which shall be deemed an original and all of which when taken together shall constitute one and the same document.

[SIGNATURE PAGE FOLLOWS]

IN WITNESS WHEREOF, the Parties have executed this Memorandum as of the date set forth above.

LESSOR

FREGORY J. JOCHUM

STATE OF IOWA) COUNTY OF WOODBURY) SS:

Before me, a Notary Public in and for the personally appeared GREGORY J. JOCHUM AND KRISTA D. JOCHUM, HUSBAND AND WIFE, who proved to me on the basis of satisfactory evidence to be the person whose name is subscribed to the within instrument and acknowledged to me that he executed the same in his authorized capacity, and that by his signature on the instrument, the person, or the entity upon behalf of which the person acted, executed the instrument.

I certify under PENALTY OF PERJURY under the laws of the State of Iowa that the foregoing paragraph is true and correct.

WITNESS my hand and official seal.

GIVEN UNDER MY HAND AND SEAL OF OFFICE on this 25 day of July_____, 2022.

AUSTIN GUTZMANN Commission Number 819693 MY COMMISSION EXPIRES AUGUST 21, 2022

Signature Austin Gutzmann (seal)

LESSEE

RENEWABLE ENERGY EQUITY PARTNERS 1, a Delaware limited liability company

By:

Name: Erik Klein

Title: President

STATE OF OHIO)) SS: COUNTY OF STARK)

BEFORE ME, the undersigned authority, a Notary Public in and for said state, on this day personally appeared before me ERIK KLEIN, President, known or proved on acceptable evidence to me to be the person whose name is subscribed to the foregoing instrument, and acknowledged to me that he executed the same for the purposes and consideration therein expressed.

GIVEN UNDER MY HAND AND SEAL OF OFFICE on this 24 day of 2022.

Nam



ADAM M. RUNKLE Attorney at Law NOTARY PUBLIC, STATE OF OHIO My Commission Has No Expiration Date Section 147.03 O.R.C.

EXHIBIT A

DESCRIPTION OF PREMISES

All of the following tracts or parcels of land, situated in Woodbury County, State of Iowa, consisting of **441.33** acres, more particularly described as follows:

Parcel 1:

The Northwest Quarter of the Southeast Quarter (NW 1/4 SE 1/4) of Section Thirty-four (34), Township Eighty-seven (87) North, Range Forty-seven (47) West of the 5th P.M., Woodbury County, Iowa, Except the West One Thousand Two Hundred Ninety-one and Seven Tenths (1291.7) Feet of the North Two Hundred Forty-one and Seven Tenths (241.7) Feet thereof.

Deed Reference: Volume 621, Page 841 of the Office of the Recorder of Woodbury County, Iowa.

PPN: 874734401006 (32.79 acres)

Parcel 2:

The West Half (W¹₂) of the Southwest Quarter (SW¹₄) of Section Twenty-six (26), Township Eighty-seven (87) North, Range Forty-seven (47), West of the Fifth Principal Meridian, in the County of Woodbury and State of Iowa.

LESS AND EXCEPT the Southwest Quarter (SW ¹/₄) of the Southwest Quarter (SW ¹/₄) of Section Twenty-Six (26), Township Eighty-seven (87) North, Range Forty-seven (47), West of the Fifth Principal Meridian, in the County of Woodbury and State of Iowa.

Deed Reference: Volume 657, Page 312 of the Office of the Recorder of Woodbury County, Iowa.

PPN: 874726300001 (40.00 acres)

Received from Christopher Widman 1/22/24 - Zoning Commission Public Hearing 2022-09652 MESCED&050/202220332:2& PMP Received 7 of of 010

Parcel 3:

All that part of the Northeast Quarter (NE1/4) of the Southeast Quarter (SE1/4) of Section Thirty-four (34) described as follows: Beginning at the Southeast corner of said NE1/4 of the SE1/4, of said Section 34; thence West 1311.2 feet; thence North 278 feet; thence East 1311.2 feet to the East line of said NE1/4 of the SE1/4; thence South 278 feet to the place of beginning,

Excepting therefrom that part of said premises described as follows: Beginning at the Southeast corner of the said NE1/4 of the SE1/4, of said Section 34; thence North 278 feet; thence West 33 feet; thence South 88 feet; thence West 150 feet; thence South 6 feet; thence West 73 feet; thence South 74 feet; thence East 223 feet; thence South 110 feet; thence East 33 feet to the place of beginning, all in Township 87, North, Range 47, West of the 5th P.M., in the County of Woodbury and State of Iowa;

And also excepting therefrom that part of said premises described as follows: All that part of Lot One (1) of the Auditor's Plat in the Northeast Quarter of the Southeast Quarter (NE1/4-SE1/4) of Section Thirty Four (34), Township Eighty Seven (87) North, Range Forty Seven (47) West of the Fifth (5th) Principal Meridian, Woodbury County, Iowa, described as commencing at the Southeast (SE) corner of the NE1/4-SE1/4; thence North 00°00'00" East along the East line of the NE1/4-SE1/4 a distance of 189.60 feet; thence North 89°02'03" West a distance of 33.00 feet to the Point of Beginning, thence continuing North 89°02'03" West a distance of 150.02 feet; thence South 00°00'00" West a distance of 6.00 feet; thence North 89°02'03" West a distance of 73.01 feet, thence North 00°00'00" East a distance of 94.34 feet; thence South 88°57'27" East a distance of 223.04 feet; thence South 00°00'00" West a distance of 88.04 feet to the Point of Beginning. Tract contains 0.46 acres.

Note: The East line of the Northeast Quarter of the Southeast Quarter (NE1/4-SE1/4) of Section 34-87-47 is assumed to bear North 00°00'00" East.

Deed Reference: Volume 686, Page 9387 of the Office of the Recorder of Woodbury County, Iowa.

PPN: 874734426014 (7.3 acres)

Parcel 4:

The Southeast Quarter (SE¹/₄) of the Northwest Quarter (NW¹/₄) and the Northeast Quarter (NE¹/₄) of the Southwest Quarter (SW¹/₄) of Section Twenty-Three (23), Township Eighty-Seven (87), North, Range Forty-Seven (47), West of the Fifth Principal Meridican, in the County of Woodbury and State of Iowa.

Deed Reference: Volume 692, Page 1409 of the Office of the Recorder of Woodbury County, Iowa.

PPN: 874723100004 (39.00 acres), 874723300002 (39.00 acres)

Received from Christopher Widman 1/22/24 - Zoning Commission Public Hearing 2022-09652 MESCED 303/5/2222 D332/288 MNP Rage & &fof CI 0

Parcel 5:

The Northeast Quarter of the Southwest Quarter (NE1/4 SW1/4), and the Northwest Quarter (NW1/4) of Section Twenty-six (26), Township Eighty-seven (87) North, Range Forty-seven (47), West of the 5th Principal Meridian, in the County of Woodbury and State of Iowa, except that part described as:

All that part of the Southeast Quarter (SE1/4) of the Northwest Quarter (NW1/4) of Section Twenty-six (26), Township Eighty-seven (87) North, Range Forty-seven (47) West of the Fifth (5th) Principal Meridian, Woodbury County, Iowa, commencing at the North Quarter (N1/4) corner of said Section Twenty-six (26), Township Eighty-seven (87) North, Range Forty-seven (47), thence South along the North-South Half Section Line of said Section, One Thousand Three Hundred Fifteen and Seventy Hundredths feet (1,315.70') to the North Onesixteenth (N 1/16) corner on sald Half Section Line, being the Point of Beginning, thence continuing South along said North-South Half Section Line, Six Hundred Sixty-three feet (663.00'), thence North Eighty-eight Degrees, Twenty-two minutes, Five seconds (N 88° 22' 05") West parallel with the North line of the Southeast Quarter (SE1/4) of the Northwest Quarter (NW1/4) of said Section Twenty-six (26), Township Eighty-seven (87) North, Range Forty-seven (47), Three Hundred Sixty-two feet (362.00'), thence North parallel with said North-South Half Section Line, Six Hundred Sixty-three feet (663.00') to the North line of said Southeast Quarter (SE1/4) of the Northwest Quarter (NW1/4), thence South Eighty-eight Degrees, Twenty-two minutes, Five seconds (S 88° 22' 05") East along said North line, Three Hundred Sixty-two feet (362.00') to the Point of Beginning.

Deed Reference: Volume 697, Page 6682 of the Office of the Recorder of Woodbury County, Iowa.

PPN: 874726100001 (39.00 acres), 874726100002 (38.00 acres), 874726100003 (40.00 acres), 874726100004 (33.99 acres), 874726300003 (19.5 acres), 874726300004 (19.5 acres)

Parcel 6:

The East Half of the East Half of the Northeast Quarter $(E_2-E_2-NE_2)$ of Section Eleven (11), Township Eighty-seven (87) North, Range Forty-seven (47), West of the Fifth Principal Meridian, in the County of Woodbury and State of Iowa.

Deed Reference: Volume 731, Page 3035 of the Office of the Recorder of Woodbury County, Iowa.

PPN: 874711200006 (19.5 acres), 874711200008 (20.00 acres)

Received from Christopher Widman 1/22/24 - Zoning Commission Public Hearing 2022-09652 MESCED 886/2/22/20312:288 MNP Roger © Stof 0.0

Parcel 7:

Lot Ten (10), except the Northeast Eight (8) acres thereof, in the Auditor's Plat of Sections Thirty-four (34) and Thirty-five (35), Township Eighty-seven (87) North, Range Forty-seven (47), Town of Salix, West of the 5th P.M., Woodbury County, Iowa, also known as Part of Lot Ten (10), Auditor's Plat of Salix, Section Thirty-four (34) and Section Thirty-five (35), Township Eighty-seven (87) North, Range Forty-seven (47), West of the 5th P.M., Woodbury County, Iowa, also known and described as:

All that part of the South half (S 1/2) of the Southwest Quarter (SW 1/4) of Section Thirty-Five (35), Township Eight-Seven (87), North Range Forty-Seven (47), West of the 5th P.M., in the County of Woodbury, State of Iowa, lying West of a line parallel with and 50 feet distant westerly at right angles from the center line of the Sloux City & Pacific Rail Road as said rail road is constructed and operated over and across the South Half (S 1/2) of the Southwest Quarter (SW 1/4) of said Section 35, and south of the South line of that tract of land conveyed by Missouri Valley Land Company to John Hennessy, Blshop, by warranty deed filed May 8, 1889, recorded in Deed Record 29, Page 392, and also south of the South line of Walnut Street in the Town of Salix, as said street is laid down and described in the Plat of the Second Addition to said Town recorded in Plat Book 9, Page 1.

EXCEPTING therefrom the un-vacated part of Harrington's Addition to the Town of Salix, Iowa, recorded in Plat Book 10, Page 29 (Certificates of Vacation filed October 3, 1892 in Book 57, Page 117 and filed April 15, 1893 in Book 57, Page 319) and

ALSO EXCEPTING therefrom that tract conveyed by Michael Harrington and Jane J. Harrington, husband and wife to Consolidated Independent School District of Salix, by warranty deed filed May 6, 1920, recorded in Deed Record 75, Page 415, described as follows:

Commencing at a point 60 feet south of the North line of the Southwest Quarter (SW 1/4) of the Southwest Quarter (SW 1/4) of Section 35, Township 87, North Range 47, West of the 5th P.M., and 968.3 feet east of the Northwest corner of said SW 1/4 of the SW 1/4 of said Section 35, said point being on the South line of Walnut Street, where the West line of Talbot Street projects south and intersects the said South line, in the Town of Salix, Iowa; thence south on the said West line of Talbot Street projected, 372 feet, thence east on a line parallel with the said South line of said Walnut Street 1045 feet to the West line of the highway which parallels the Chicago and Northwestern Rallway and known as the King of Trails; thence Northwesterly along said West line of said Street 830 feet to the place of beginning.

Deed Reference: Instrument No. 2021-17984 of the Office of the Recorder of Woodbury County, Iowa.

PPN: 874735351010 (52.00 acres)

Parcel 8:

That part of the NE4 of the SE4 of Section 34, Township 87 North, Range 47 West of the 5th P.M., in Woodbury County, Iowa described as follows: Commencing at the Southeast corner of said NE4 of the SE4, thence North $00^{\circ}00'00"$ East for a distance of 278.0 feet; thence North $90^{\circ}00'00"$ West for a distance of 33.0 feet; thence continuing North $90^{\circ}00'00"$ West for a distance of 670.0 feet to the point of beginning; thence North $00^{\circ}00'00"$ East for a distance of 118.5 feet; thence North $90^{\circ}00'00"$ West for a distance South $00^{\circ}00'00"$ West for a distance of 118.5 feet; thence South $90^{\circ}00'00"$ East for a distance of 641.20 feet to the point of beginning.

Deed Reference: Volume 683, Page 11317 of the Office of the Recorder of Woodbury County, Iowa.

PPN: 874734426006 (1.75 acres)

Document Number: 2022-09653 Recorded: 8/5/2022 at 3:12:48.0 PM County Recording Fee: \$32.00 Iowa E-Filing Fee: \$3.60 Combined Fee: \$35.60 Revenue Tax: PATRICK F GILL AUDITOR & RECORDER Woodbury County, Iowa

Prepared by: **11** Color to: Adam M. Runkle Starkey & Runkle, LLC 638 West Maple Street Hartville, OH 44632 **330.494-9077** MEMORANDUM OF SOLAR OPTION AND LAND LEASE

THIS MEMORANDUM OF SOLAR OPTION AND LAND LEASE ("<u>Memorandum</u>") executed as of the day of ______, 2022 by and between KRISTA DIANE JOCHUM AND GREGORY J. JOCHUM, WIFE AND HUSBAND, AS JOINT TENANTS WITH FULL RIGHTS OF SURVIVORSHIP, AND NOT AS TENANTS IN COMMON ("<u>Lessor</u>" or "<u>Grantor</u>"), whose address is 1629 270th St. Ave, Salix, IA 51052, and RENEWABLE ENERGY EQUITY PARTNERS 1, LLC, a Delaware limited liability company ("<u>Lessee</u>" or "<u>Grantee</u>"), whose address is 638 West Maple St., Hartville, OH 44632. Lessor and Lessee may hereafter be referred to as, together, the "<u>Parties</u>".

RECITALS

- A. Lessor and Lessee have entered into a certain a Solar Option and Land Lease ("Lease"), dated <u>+/94/2000</u> ("Effective Date"), whereby Lessor has agreed to lease to Lessee certain real property, together with access easement rights and an easement for the free and unobstructed collection and conversion of solar energy across said premises in Crawford County, Iowa, and being more particularly described on the attached <u>Exhibit A</u> ("<u>Premises</u>").
- B. The Parties desire to enter into and record this Memorandum so that third parties will have notice of the interests of the Lessee in the Premises. Capitalized terms used in this, but not otherwise defined in this Memorandum shall have the meanings ascribed to them in the Lease.

NOW, THEREFORE, in consideration of the mutual covenants and obligations of the Parties contained in this Memorandum and in the Lease, and for other good and valuable consideration, the receipt and sufficiency of which are hereby acknowledged, the Parties agree as follows:

1. Lessor and Lessee have entered into the Lease to lease and demise the Premises for solar energy purposes and to grant access and solar easements, which include prohibiting any obstruction to the open and unobstructed access to the sun ("<u>Solar Easement</u>") throughout the entire

Premises to and for the benefit of the area existing horizontally three hundred and sixty degrees (360°) from any point where any "Solar Facility" is or may be located at any time from time to time (each such point referred to as a "Site") and for a distance from each Site to the boundaries of the Premises, together vertically through all space located above the surface of the Premises, that is, one hundred eighty degrees (180°) or such greater number or numbers of degrees as may be necessary to extend from each point on and along a line drawn along the surface from each point along the exterior boundary of the Premises. Pursuant to the Lease, Lessee has the exclusive right to use the Premises for solar energy purposes, together with certain related solar, access and other easement rights and other rights related to the Premises, all as more fully described in the Lease.

2. The initial term of the Lease ("<u>Option Period</u>") commences on the Effective Date and continues for a period of five years. If, prior to the expiration of the Option Period, Lessee has provided written notice to Lessor that it elects to extend the Lease term, the Lease shall be automatically extended for the Extended Term. The Extended Term shall commence on the Extended Term Date included in the Option Notice and continue until a date that is 30 years after the Extended Term Date unless sooner terminated in accordance with the terms of the Lease. Lessee has the right and option to extend the Extended Term for four additional periods of five years (each a "<u>Renewal Term</u>").

3. Subject in all respects to the terms and conditions of the Lease, Lessor has agreed that, from and after the Effective Date of the Lease, any right, title or interest created by Lessor in favor of or granted to any third party shall be subject to (i) the Lease and all of Lessee's rights, title and interests created thereby, (ii) any lien of any lender of Lessee's then in existence on the leasehold estate created by the Lease, and (iii) Lessee's right to create a lien in favor of any lender of Lessee's.

4. Lessee and any successor or assign of Lessee has the right under the Lease, without need for Lessor's consent, to do any of the following, conditionally or unconditionally, with respect to all or any portion of Lessee's right, title or interest in the Lease: hypothecate, mortgage, grant or pledge, or assign, sublease, transfer, or convey, provided that (i) any such assignment, transfer or conveyance shall not be for a period beyond the Term of the Lease; (ii) the assignee or transferee shall be subject to all of the obligations, covenants and conditions applicable to the Lessee; and (iii) Lessee shall be fully relieved from liability as to the rights, title and interest and obligations so assigned.

5. The Premises shall be held, conveyed, assigned, hypothecated, encumbered, leased, used and occupied subject to the covenants, terms and provisions set forth in this Memorandum and in the Lease, which covenants, terms and provisions shall run with the Premises, and shall be binding upon and inure to the benefit of the Parties, and the Parties' respective heirs, executors, administrators, successors and assigns.

6. The terms and conditions of the Lease are incorporated by reference into this Memorandum as if set forth fully herein at length. In the event of any conflict between the terms and provisions of the Lease and this Memorandum, the Lease shall control.

7. This Memorandum may be executed in counterparts, each of which shall be deemed an original and all of which when taken together shall constitute one and the same document.

[SIGNATURE PAGE FOLLOWS]

.....

IN WITNESS WHEREOF, the Parties have executed this Memorandum as of the date set forth above.

LESSOR

Tchun DIANE JOCHUM

GREGORY J. JOCH

STATE OF IOWA

SS:

)

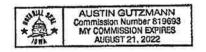
COUNTY OF WOODBURY

Before me, a Notary Public in and for the personally appeared KRISTA DIANE JOCHUM AND GREGORY J. JOCHUM, WIFE AND HUSBAND, who proved to me on the basis of satisfactory evidence to be the person whose name is subscribed to the within instrument and acknowledged to me that he executed the same in his authorized capacity, and that by his signature on the instrument, the person, or the entity upon behalf of which the person acted, executed the instrument.

I certify under PENALTY OF PERJURY under the laws of the State of Iowa that the foregoing paragraph is true and correct.

WITNESS my hand and official seal.

GIVEN UNDER MY HAND AND SEAL 2022.	OF OFFICE on this 25^{1}	day of July,
		19627



Signature Austin Gutemann (seal)

LESSEE

RENEWABLE ENERGY EQUITY PARTNERS 1, a Delaware limited liability company

Bv:

Name: Erik Klein

Title: President

STATE OF OHIO)) SS: COUNTY OF STARK)

BEFORE ME, the undersigned authority, a Notary Public in and for said state, on this day personally appeared before me ERIK KLEIN, President, known or proved on acceptable evidence to me to be the person whose name is subscribed to the foregoing instrument, and acknowledged to me that he executed the same for the purposes and consideration therein expressed.

GIVEN	UNDER MY , 2022.	HAND	AND	SEAL	OF	OFFICE	on	tbis	29	day	of
Jely	.2022 و				C	len 1	1	2			

Name: County of Residence My Commission Expires:



ADAM M. RUNKLE Attorney at Law NOTARY PUBLIC, STATE OF OHIO My Commission Has No Expiration Date Section 147.03 O.R.C.

Received from Christopher Widman 1/22/24 - Zoning Commission Public Hearing

2022-09653 MESSED 878 672 022 2 3 3 2 2 3 8 MNP 8 3 6 6 6 6 6

EXHIBIT A

Legal Description of Property

All of the following tracts or parcels of land, situated in Woodbury County, State of Iowa, consisting of 156.16 acres, more particularly described as follows:

The Northeast Quarter (NE1/4) of Section Thirty-one (31), Township Eighty-seven (87) North, Range Forty-six (46), West of the 5th P.M., in the County of Woodbury and State of Iowa, EXCEPT for the following 2.11 acres described below:

That portion of the Northwest Quarter (NW1/4) of the Northeast Quarter (NE1/4) of Section Thirty-one (31), Township Eighty-seven (87) North, Range Forty-six (46) West of the Fifth Principal Meridian, Woodbury County, Iowa, described as follows: Beginning at the North quarter (N 1/4) corner of said Section Thirty-one (31); thence North Ninety Degrees Zero Minutes Zero Seconds (N 90°00'00") East along the north line of the Northeast Quarter (NE1/4) of said Section Thirty-one (31) for a distance of Three Hundred Fifty-six and Eighty-three Hundredths feet (356.83'); thence South Four Degrees Thirty-nine Minutes Thirtyseven Seconds (S 04°39'37") East for a distance of Two Hundred Fifty-nine and Twenty-four Hundredths feet (259.24'); thence North Eighty-seven Degrees Forty-four Minutes Sixteen Seconds (N 87°44'16") West for a distance of Three Hundred Seventy-seven and Fifty-one Hundredths feet (377.51') to the west line of said Northeast Quarter (NE1/4); thence North Zero Degrees Nine Minutes Thirty-one Seconds (N 00°09'31") West along said west line for a distance of Two Hundred Forty-three and Fortyeight Hundredths feet (243.48') to the Point of Beginning, containing 2.11 acres, including 0.27 acres of public right-ofway.

Note: The North line of said Section 31 is assumed to bear North 90°00'00" East.

Deed Reference: Volume 753, Page 1849 of the Office of the Recorder of Woodbury County, Iowa.

PPN: 874631200002 (39.00 acres), 874631200003 (40.00 acres), 874631200004 (40.00 acres), and 874631200006 (37.16 acres),

Document Number: 2022-09654 Recorded: 8/5/2022 at 3:12:48.0 PM County Recording Fee: \$37.00 Iowa E-Filing Fee: \$3.69 Combined Fee: \$40.69 Revenue Tax: PATRICK F GILL AUDITOR & RECORDER Woodbury County, Iowa

Prepared by: 4nd cchurn to: Adam M. Runkle Starkey & Runkle, LLC 638 West Maple Street Hartville, OH 44632 330, 494, 9011

MEMORANDUM OF SOLAR OPTION AND LAND LEASE

THIS MEMORANDUM OF SOLAR OPTION AND LAND LEASE ("<u>Memorandum</u>") executed as of the <u>24</u> day of <u>309</u>, 2022 by and between LEO R. JOCHUM AND BEVERLY A. JOCHUM, HUSBAND AND WIFE, AS TENANTS IN COMMON ("<u>Lessor</u>" or "<u>Grantor</u>"), whose address is 1691 250th St., Salix, IA 51052, and RENEWABLE ENERGY EQUITY PARTNERS 1, LLC, a Delaware limited liability company ("<u>Lessee</u>" or "<u>Grantee</u>"), whose address is 638 West Maple St., Hartville, OH 44632. Lessor and Lessee may hereafter be referred to as, together, the "<u>Parties</u>".

RECITALS

- A. Lessor and Lessee have entered into a certain a Solar Option and Land Lease ("Lease"), dated <u>7/bn/bood</u> ("Effective Date"), whereby Lessor has agreed to lease to Lessee certain real property, together with access easement rights and an easement for the free and unobstructed collection and conversion of solar energy across said premises in Crawford County, Iowa, and being more particularly described on the attached <u>Exhibit A</u> ("Premises").
- B. The Parties desire to enter into and record this Memorandum so that third parties will have notice of the interests of the Lessee in the Premises. Capitalized terms used in this, but not otherwise defined in this Memorandum shall have the meanings ascribed to them in the Lease.

NOW, THEREFORE, in consideration of the mutual covenants and obligations of the Parties contained in this Memorandum and in the Lease, and for other good and valuable consideration, the receipt and sufficiency of which are hereby acknowledged, the Parties agree as follows:

1. Lessor and Lessee have entered into the Lease to lease and demise the Premises for solar energy purposes and to grant access and solar easements, which include prohibiting any

obstruction to the open and unobstructed access to the sun ("<u>Solar Easement</u>") throughout the entire Premises to and for the benefit of the area existing horizontally three hundred and sixty degrees (360°) from any point where any "<u>Solar Facility</u>" is or may be located at any time from time to time (each such point referred to as a "<u>Site</u>") and for a distance from each Site to the boundaries of the Premises, together vertically through all space located above the surface of the Premises, that is, one hundred eighty degrees (180°) or such greater number or numbers of degrees as may be necessary to extend from each point on and along a line drawn along the surface from each point along the exterior boundary of the Premises through each Site to each point and on and along such line to the opposite exterior boundary of the Premises. Pursuant to the Lease, Lessee has the exclusive right to use the Premises for solar energy purposes, together with certain related solar, access and other easement rights and other rights related to the Premises, all as more fully described in the Lease.

2. The initial term of the Lease ("Option Period") commences on the Effective Date and continues for a period of five years. If, prior to the expiration of the Option Period, Lessee has provided written notice to Lessor that it elects to extend the Lease term, the Lease shall be automatically extended for the Extended Term. The Extended Term shall commence on the Extended Term Date included in the Option Notice and continue until a date that is 30 years after the Extended Term Date unless sooner terminated in accordance with the terms of the Lease. Lessee has the right and option to extend the Extended Term for four additional periods of five years (each a "<u>Renewal Term</u>").

3. Subject in all respects to the terms and conditions of the Lease, Lessor has agreed that, from and after the Effective Date of the Lease, any right, title or interest created by Lessor in favor of or granted to any third party shall be subject to (i) the Lease and all of Lessee's rights, title and interests created thereby, (ii) any lien of any lender of Lessee's then in existence on the leasehold estate created by the Lease, and (iii) Lessee's right to create a lien in favor of any lender of Lessee's.

4. Lessee and any successor or assign of Lessee has the right under the Lease, without need for Lessor's consent, to do any of the following, conditionally or unconditionally, with respect to all or any portion of Lessee's right, title or interest in the Lease: hypothecate, mortgage, grant or pledge, or assign, sublease, transfer, or convey, provided that (i) any such assignment, transfer or conveyance shall not be for a period beyond the Term of the Lease; (ii) the assignee or transferee shall be subject to all of the obligations, covenants and conditions applicable to the Lessee; and (iii) Lessee shall be fully relieved from liability as to the rights, title and interest and obligations so assigned.

5. The Premises shall be held, conveyed, assigned, hypothecated, encumbered, leased, used and occupied subject to the covenants, terms and provisions set forth in this Memorandum and in the Lease, which covenants, terms and provisions shall run with the Premises, and shall be binding upon and inure to the benefit of the Parties, and the Parties' respective heirs, executors, administrators, successors and assigns.

6. The terms and conditions of the Lease are incorporated by reference into this Memorandum as if set forth fully herein at length. In the event of any conflict between the terms and provisions of the Lease and this Memorandum, the Lease shall control.

7. This Memorandum may be executed in counterparts, each of which shall be deemed an original and all of which when taken together shall constitute one and the same document.

[SIGNATURE PAGE FOLLOWS]

Received from Christopher Widman 1/22/24 - Zoning Commission Public Hearing 2022-09654 MESSED8/85/5/22/22/2033/2/28/87/MNP Rate & \$607.7

IN WITNESS WHEREOF, the Parties have executed this Memorandum as of the date set forth above.

LESSOR

STATE OF IOWA

SS:

COUNTY OF WOODBURY

Before me, a Notary Public in and for the personally appeared LEO R. JOCHUM AND BEVERLY A. JOCHUM, HUSBAND AND WIFE, who proved to me on the basis of satisfactory evidence to be the person whose name is subscribed to the within instrument and acknowledged to me that he executed the same in his authorized capacity, and that by his signature on the instrument, the person, or the entity upon behalf of which the person acted, executed the instrument.

I certify under PENALTY OF PERJURY under the laws of the State of Iowa that the foregoing paragraph is true and correct.

WITNESS my hand and official seal.

GIVEN UNDER MY HAND AND SEAL 2022.	OF OFFICE on this $\frac{25}{25}$	_day of <u>Ju</u>	dy

AUSTIN GUTZMANN Commission Number 819693 MY COMMISSION EXPIRES AUGUST 21, 2022

Signature Austin Gutzmann (seal)

LESSEE

RENEWABLE ENERGY EQUITY PARTNERS 1, a Delaware limited liability company

By:

Name: Erik Klein

Title: President

STATE OF OHIO)) SS: COUNTY OF STARK)

BEFORE ME, the undersigned authority, a Notary Public in and for said state, on this day personally appeared before me ERIK KLEIN, President, known or proved on acceptable evidence to me to be the person whose name is subscribed to the foregoing instrument, and acknowledged to me that he executed the same for the purposes and consideration therein expressed.

GIVEN UNDER MY HAND AND SEAL OF OFFICE on this <u>29</u> day of ______, 2022.

Name:



ADAM M. RUNKLE Attorney at Law NOTARY PUBLIC, STATE OF OHIO My Commission Has No Expiration Data Section 147.03 O.R.C.

EXHIBIT A

Legal Description of Property

All of the following tracts or parcels of land, situated in Woodbury County, State of Iowa, consisting of **719.72** acres, more particularly described as follows:

Parcel 1:

The Southeast Quarter (S.E. 4) of Section 14, Township Eighty-Seven (87) North, Range Forty Seven west of the Fifth Frincipal Meridian

LESS AND EXCEPT the following as recorded in Volume 92, Page 1471 of the Office of the Recorder of Woodbury County, Iowa:

The South West Quarter (SW4) of the South West Quarter (SW4) of the South East Quarter (SE4) Section Fourteen (14), Township Eighty-seven (87), North Range 47, West of the 5th P.M.

consisting of 10 acres more or less

Deed Reference: Volume 84, Page 901 of the Office of the Recorder of Woodbury County, Iowa.

PPN: 874714400001 (39.00 acres), 874714400002 (40.00 acres), 874714400004 (29.00 acres) and 874714400005 (39.00 acres)

Parcel 2:

The Southeast Quarter (SE 1/4) of Section Two (2), Township Hightyseven (87) North, Range Forty-seven (47), West of the 5th P.M., Woodbury County, State of Iowa

Deed Reference: Volume 117, Page 1830 of the Office of the Recorder of Woodbury County, Iowa.

PPN: 874702400001 (19.5 acres), 874702400002 (19.5 acres), 874702400003 (38.00 acres), 874702400005 (20 acres), 874702400006 (39 acres) and 874702400042 (19.53 acres)

Parcel 3:

34

2022-09654 MESSED 87865/20202 2033 2:24 8 PRNP Ageg & o for 7

The South Half (S5) of the Southeast Quarter (SE2) of Section Thirtyfour (34), Township Eighty-seven (87) North, Range Forty-seven (47), West of the Fifth Principal Meridian, in the County of Woodbury and State of Iowa, except 5.34 acres, more or less, conveyed to the State of Iowa in the Warranty Deed recorded in Book 859, Page 602.

Deed Reference: Volume 601, Page 1230 of the Office of the Recorder of Woodbury County, Iowa.

PPN: 874734452001 (34.39 acres) and 874734476001 (39.00 acres)

Parcel 4:

The Northeast Quarter (NE1/4) and the North Forty (40) acres of the West Half (W1/2) of the Southeast Quarter (SE1/4) of Section Twenty-Three (23), Township Eighty-Seven (87), Range Forty-Seven (47), West of the Fifth Principal Meridian, in the County of Woodbury and State of Iowa, except the following described tract: Commencing at the North 1/4 comer of said Section 23; thence South 0°00'00" West along the West line of the Northeast 1/4 of said Section 23 for 2099.66 feet to the point of beginning: thence South 0°00'00" West along the West line of along said West line for 476.25 feet; thence South 88°59'56" East for 411.00 feet; thence North 0°00'00" East 4.493 acres, more or less.

Subject to and together with all easements, covenants and restrictions of record, if any.

Deed Reference: Volume 694, Page 6250 of the Office of the Recorder of Woodbury County, Iowa.

PPN: 874723200002 (38.26 acres), 874723200001 (37.27 acres), 874723200004 (40.00 acres), 874723200005 (34.87 acres), and 874723400001 (39.00 acres)

Parcel 5:

The West Half of the Northeast Quarter (W 1/2 - NE 1/4) and the West Half of the East Half of the Northeast Quarter (W1/2-E1/2-NE1/4) of Section Eleven (11), and the East Half of the East Half of the Northwest Quarter (E1/2-E1/2-NW1/4) of Section Twelve (12), (except the right-of-way of the Chicago, Milwaukee, St. Paul & Pacific Railroad across the East Half (E₂) of the Northwest Quarter (NW4) of said Section Twelve (12)), all in Township Eighty-seven (87) North, Range Forty-seven (47), West of the Fifth Principal Meridian, in the County of Woodbury and State of Iowa, subject to easements and restrictions of record.

Deed Reference: Volume 731, Page 3027 of the Office of the Recorder of Woodbury County, Iowa.

PPN: 874711200001 (38.00 acres), 874711200003 (39.00 acres), 874711200005 (19.5 acres), 874711200007 (20.00 acres), 874712100007 (17.90 acres), and 874712100009 (20.00)

144

Document Number: 2022-09655 Recorded: 8/5/2022 at 3:12:48.0 PM County Recording Fee: \$32.00 Iowa E-Filing Fee: \$3.60 Combined Fee: \$35.60 Revenue Tax: PATRICK F GILL AUDITOR & RECORDER Woodbury County, Iowa

Prepared by: **And return to:** Adam M. Runkle Starkey & Runkle, LLC 638 West Maple Street Hartville, OH 44632 **330.9949.9077**

MEMORANDUM OF SOLAR OPTION AND LAND LEASE

THIS MEMORANDUM OF SOLAR OPTION AND LAND LEASE ("<u>Memorandum</u>") executed as of the 24 day of ______, 2022 by and between <u>STEPHEN J. JOCHUM, A</u> <u>SINGLE PERSON ("Lessor" or "Grantor")</u>, whose address is 2498 Carroll Ave, Salix, IA 51052, and RENEWABLE ENERGY EQUITY PARTNERS 1, LLC, a Delaware limited liability company ("<u>Lessee</u>" or "<u>Grantee</u>"), whose address is 638 West Maple St., Hartville, OH 44632. Lessor and Lessee may hereafter be referred to as, together, the "<u>Parties</u>".

RECITALS

- A. Lessor and Lessee have entered into a certain a Solar Option and Land Lease ("Lease"), dated <u>7/86</u> ("Effective Date"), whereby Lessor has agreed to lease to Lessee certain real property, together with access easement rights and an easement for the free and unobstructed collection and conversion of solar energy across said premises in Woodbury County, Iowa, and being more particularly described on the attached Exhibit A ("Premises").
- B. The Parties desire to enter into and record this Memorandum so that third parties will have notice of the interests of the Lessee in the Premises. Capitalized terms used in this, but not otherwise defined in this Memorandum shall have the meanings ascribed to them in the Lease.

NOW, THEREFORE, in consideration of the mutual covenants and obligations of the Parties contained in this Memorandum and in the Lease, and for other good and valuable consideration, the receipt and sufficiency of which are hereby acknowledged, the Parties agree as follows:

1. Lessor and Lessee have entered into the Lease to lease and demise the Premises for solar energy purposes and to grant access and solar easements, which include prohibiting any obstruction to the open and unobstructed access to the sun ("<u>Solar Easement</u>") throughout the entire Premises to and for the benefit of the area existing horizontally three hundred and sixty degrees

(360°) from any point where any "<u>Solar Facility</u>" is or may be located at any time from time to time (each such point referred to as a "<u>Site</u>") and for a distance from each Site to the boundaries of the Premises, together vertically through all space located above the surface of the Premises, that is, one hundred eighty degrees (180°) or such greater number or numbers of degrees as may be necessary to extend from each point on and along a line drawn along the surface from each point along the exterior boundary of the Premises through each Site to each point and on and along such line to the opposite exterior boundary of the Premises. Pursuant to the Lease, Lessee has the exclusive right to use the Premises for solar energy purposes, together with certain related solar, access and other easement rights and other rights related to the Premises, all as more fully described in the Lease.

2. The initial term of the Lease ("<u>Option Period</u>") commences on the Effective Date and continues for a period of five years. If, prior to the expiration of the Option Period, Lessee has provided written notice to Lessor that it elects to extend the Lease term, the Lease shall be automatically extended for the Extended Term. The Extended Term shall commence on the Extended Term Date included in the Option Notice and continue until a date that is 30 years after the Extended Term Date unless sooner terminated in accordance with the terms of the Lease. Lessee has the right and option to extend the Extended Term for four additional periods of five years (each a "<u>Renewal Term</u>").

3. Subject in all respects to the terms and conditions of the Lease, Lessor has agreed that, from and after the Effective Date of the Lease, any right, title or interest created by Lessor in favor of or granted to any third party shall be subject to (i) the Lease and all of Lessee's rights, title and interests created thereby, (ii) any lien of any lender of Lessee's then in existence on the leasehold estate created by the Lease, and (iii) Lessee's right to create a lien in favor of any lender of Lessee's.

4. Lessee and any successor or assign of Lessee has the right under the Lease, without need for Lessor's consent, to do any of the following, conditionally or unconditionally, with respect to all or any portion of Lessee's right, title or interest in the Lease: hypothecate, mortgage, grant or pledge, or assign, sublease, transfer, or convey, provided that (i) any such assignment, transfer or conveyance shall not be for a period beyond the Term of the Lease; (ii) the assignee or transferee shall be subject to all of the obligations, covenants and conditions applicable to the Lessee; and (iii) Lessee shall be fully relieved from liability as to the rights, title and interest and obligations so assigned.

5. The Premises shall be held, conveyed, assigned, hypothecated, encumbered, leased, used and occupied subject to the covenants, terms and provisions set forth in this Memorandum and in the Lease, which covenants, terms and provisions shall run with the Premises, and shall be binding upon and inure to the benefit of the Parties, and the Parties' respective heirs, executors, administrators, successors and assigns.

6. The terms and conditions of the Lease are incorporated by reference into this Memorandum as if set forth fully herein at length. In the event of any conflict between the terms and provisions of the Lease and this Memorandum, the Lease shall control.

Received from Christopher Widman 1/22/24 - Zoning Commission Public Hearing 2022-09655 MESCED8/8/5/22/22/23/3/2/24/8/PMNP Rate & 3fc6 6

7. This Memorandum may be executed in counterparts, each of which shall be deemed an original and all of which when taken together shall constitute one and the same document.

[SIGNATURE PAGE FOLLOWS]

IN WITNESS WHEREOF, the undersigned have caused this Solar Option and Land Lease to be executed as of the Effective Date.

LESSOR: STEPHEN

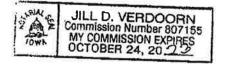
STATE OF IOWA)	66
COUNTY OF WOODBURY)	SS:

Before me, a Notary Public in and for the personally appeared STEPHEN J. JOCHUM who proved to me on the basis of satisfactory evidence to be the person whose name is subscribed to the within instrument and acknowledged to me that he executed the same in his authorized capacity, and that by his signature on the instrument, the person, or the entity upon behalf of which the person acted, executed the instrument.

I certify under PENALTY OF PERJURY under the laws of the State of Iowa that the foregoing paragraph is true and correct.

WITNESS my hand and official seal.

GIVEN UNDER MY HAND AND SEAL OF OFFICE on this 27 day of July 2022.	»
---	---



(scal)

LESSEE

RENEWABLE ENERGY EQUITY PARTNERS 1, a Delaware limited liability company

By:

Name: Erik Klein

Title: President

STATE OF OHIO)) SS: COUNTY OF STARK)

BEFORE ME, the undersigned authority, a Notary Public in and for said state, on this day personally appeared before me ERIK KLEIN, President, known or proved on acceptable evidence to me to be the person whose name is subscribed to the foregoing instrument, and acknowledged to me that he executed the same for the purposes and consideration therein expressed.

GIVEN UNDER MY HAND AND SEAL OF OFFICE on this 29 day of ______, 2022.

ADAM M. RUNKLE Attorney at Law NOTARY PUBLIC, STATE OF OHIO Wy Commission Has No Expiration Bate Section 147.03 O.R.C.

Name:	
County of Residence	
My Commission Expire	28:

EXHIBIT A

Legal Description of Property

All of the following tracts or parcels of land, situated in Woodbury County, State of Iowa, consisting of 37.9 acres, more particularly described as follows:

The West Half of the East Half of the Northwest Quarter (W2-E2-NW2) of Section Twelve (12), Township Eighty-seven (87) North, Range Forty-seven (47), West of the Fifth Principal Meridian, in the County of Woodbury and State of Towa.

Deed Reference: Volume 731, Page 3039 of the Office of the Recorder of Woodbury County, Iowa.

PPN: 874712100006 (17.9 acres) and 874712100008 (20.00 acres)

Document Number: 2022-09656 Recorded: 8/5/2022 at 3:12:48.0 PM County Recording Fee: \$32.00 Iowa E-Filing Fee: \$3.60 Combined Fee: \$35.60 Revenue Tax: PATRICK F GILL AUDITOR & RECORDER Woodbury County, Iowa

Prepared by: **and iChom to:** Adam M. Runkle Starkey & Runkle, LLC 638 West Maple Street Hartville, OH 44632 **3-30.4 9077** MEMORANDUM OF SOLAR OPTION AND LAND LEASE

THIS MEMORANDUM OF SOLAR OPTION AND LAND LEASE ("<u>Memorandum</u>") executed as of the <u>24</u> day of ______, 2022 by and between <u>WILLIAM P. JOCHUM</u> ("<u>Lessor</u>" or "<u>Grantor</u>"), whose address is 4620 Polk St., Sioux City, IA 51108, and RENEWABLE ENERGY EQUITY PARTNERS 1, LLC, a Delaware limited liability company ("<u>Lessee</u>" or "<u>Grantee</u>"), whose address is 638 West Maple St., Hartville, OH 44632. Lessor and Lessee may hereafter be referred to as, together, the "<u>Parties</u>".

RECITALS

- A. Lessor and Lessee have entered into a certain a Solar Option and Land Lease ("Lease"), dated <u>7/24/2022</u> ("Effective Date"), whereby Lessor has agreed to lease to Lessee certain real property, together with access easement rights and an easement for the free and unobstructed collection and conversion of solar energy across said premises in Woodbury County, Iowa, and being more particularly described on the attached <u>Exhibit A</u> ("Premises").
- B. The Parties desire to enter into and record this Memorandum so that third parties will have notice of the interests of the Lessee in the Premises. Capitalized terms used in this, but not otherwise defined in this Memorandum shall have the meanings ascribed to them in the Lease.

NOW, THEREFORE, in consideration of the mutual covenants and obligations of the Parties contained in this Memorandum and in the Lease, and for other good and valuable consideration, the receipt and sufficiency of which are hereby acknowledged, the Parties agree as follows:

1. Lessor and Lessee have entered into the Lease to lease and demise the Premises for solar energy purposes and to grant access and solar easements, which include prohibiting any obstruction to the open and unobstructed access to the sun ("<u>Solar Easement</u>") throughout the entire Premises to and for the benefit of the area existing horizontally three hundred and sixty degrees (360°) from any point where any "<u>Solar Facility</u>" is or may be located at any time from time to

time (each such point referred to as a "Site") and for a distance from each Site to the boundaries of the Premises, together vertically through all space located above the surface of the Premises, that is, one hundred eighty degrees (180°) or such greater number or numbers of degrees as may be necessary to extend from each point on and along a line drawn along the surface from each point along the exterior boundary of the Premises through each Site to each point and on and along such line to the opposite exterior boundary of the Premises. Pursuant to the Lease, Lessee has the exclusive right to use the Premises for solar energy purposes, together with certain related solar, access and other easement rights and other rights related to the Premises, all as more fully described in the Lease.

2. The initial term of the Lease ("<u>Option Period</u>") commences on the Effective Date and continues for a period of five years. If, prior to the expiration of the Option Period, Lessee has provided written notice to Lessor that it elects to extend the Lease term, the Lease shall be automatically extended for the Extended Term. The Extended Term shall commence on the Extended Term Date included in the Option Notice and continue until a date that is 30 years after the Extended Term Date unless sooner terminated in accordance with the terms of the Lease. Lessee has the right and option to extend the Extended Term for four additional periods of five years (each a "<u>Renewal Term</u>").

3. Subject in all respects to the terms and conditions of the Lease, Lessor has agreed that, from and after the Effective Date of the Lease, any right, title or interest created by Lessor in favor of or granted to any third party shall be subject to (i) the Lease and all of Lessee's rights, title and interests created thereby, (ii) any lien of any lender of Lessee's then in existence on the leasehold estate created by the Lease, and (iii) Lessee's right to create a lien in favor of any lender of Lessee's.

4. Lessee and any successor or assign of Lessee has the right under the Lease, without need for Lessor's consent, to do any of the following, conditionally or unconditionally, with respect to all or any portion of Lessee's right, title or interest in the Lease: hypothecate, mortgage, grant or pledge, or assign, sublease, transfer, or convey, provided that (i) any such assignment, transfer or conveyance shall not be for a period beyond the Term of the Lease; (ii) the assignee or transferee shall be subject to all of the obligations, covenants and conditions applicable to the Lessee; and (iii) Lessee shall be fully relieved from liability as to the rights, title and interest and obligations so assigned.

5. The Premises shall be held, conveyed, assigned, hypothecated, encumbered, leased, used and occupied subject to the covenants, terms and provisions set forth in this Memorandum and in the Lease, which covenants, terms and provisions shall run with the Premises, and shall be binding upon and inure to the benefit of the Parties, and the Parties' respective heirs, executors, administrators, successors and assigns.

6. The terms and conditions of the Lease are incorporated by reference into this Memorandum as if set forth fully herein at length. In the event of any conflict between the terms and provisions of the Lease and this Memorandum, the Lease shall control.

7. This Memorandum may be executed in counterparts, each of which shall be deemed an original and all of which when taken together shall constitute one and the same document.

[SIGNATURE PAGE FOLLOWS]

IN WITNESS WHEREOF, the undersigned have caused this Solar Option and Land Lease to be executed as of the Effective Date.

LESSOR:

Jochum WILLIAM P. JOCHUM

STATE OF IOWA SS: COUNTY OF WOODBURY

Before me, a Notary Public in and for the personally appeared WILLIAM P. JOCHUM, who proved to me on the basis of satisfactory evidence to be the person whose name is subscribed to the within instrument and acknowledged to me that he executed the same in his authorized capacity, and that by his signature on the instrument, the person, or the entity upon behalf of which the person acted, executed the instrument.

I certify under PENALTY OF PERJURY under the laws of the State of Iowa that the foregoing paragraph is true and correct.

WITNESS my hand and official seal.

GIVEN UNDER MY HAND AND SEAL OF OFFICE on this 25th day of Suly 2022.

|--|

Signature

Austin Gutzmann (seal)

Received from Christopher Widman 1/22/24 - Zoning Commission Public Hearing 2022-09656 MESCE08/8/5/2222 2332 2:38 PMNP Rept 6 5 fc8 6

LESSEE

RENEWABLE ENERGY EQUITY PARTNERS 1, a Delaware limited liability company

By:

Name: Erik Klein

Title: President

STATE OF OHIO)) SS: COUNTY OF STARK)

BEFORE ME, the undersigned authority, a Notary Public in and for said state, on this day personally appeared before me ERIK KLEIN, President, known or proved on acceptable evidence to me to be the person whose name is subscribed to the foregoing instrument, and acknowledged to me that he executed the same for the purposes and consideration therein expressed.

GIVEN UNDER MY HAND AND SEAL OF OFFICE on this 29 day of ______, 2022.

County of Residence ______ My Commission Expires: _____



ADAM M. RUNKLE Attorney at Law NOTARY PUBLIC, STATE OF CHIO by Commission Has No Explosion Date Section 147.03 O.R.C.

EXHIBIT A

Legal Description of Property

All of the following tracts or parcels of land, situated in Woodbury County, State of Iowa, consisting of 115 acres, more particularly described as follows:

The West Half (W ½) of the Southeast Quarter (SE ¼), (except the North forty (40) acres thereof), of Section Twenty-three (23) and the West Half (W ½) of the Northeast Quarter (NE ½) of Section Twenty-six (26), Township Eighty-seven (87), North, Range Forty-seven (47), West of the Fifth Principal Meridian, in the County of Woodbury and State of Iowa.

Deed Reference: Volume 1213, Page 11 AND Volume 725, Page 6184 of the Office of the Recorder of Woodbury County, Iowa.

PPN: 874723400003 (38.00 acres) and 874726200001 (38.00 acres), 874726200003 (39.00 acres)

Document Number: 2022-09649 Recorded: 8/5/2022 at 3:12:48.0 PM County Recording Fee: \$32.00 Iowa E-Filing Fee: \$3.60 Combined Fee: \$35.60 Revenue Tax: PATRICK F GILL AUDITOR & RECORDER Woodbury County, Iowa

Prepared by: **and reton to:** Adam M. Runkle Starkey & Runkle, LLC 638 West Maple Street Hartville, OH 44632 **330. 494. 9071**

MEMORANDUM OF SOLAR OPTION AND LAND LEASE

THIS MEMORANDUM OF SOLAR OPTION AND LAND LEASE ("Memorandum") executed as of the 26 day of ______, 2022 by and between ANTHONY J. HARPENAU AND DEBORAH L. HARPENAU, HUSBAND AND WIFE, AS JOINT TENANTS WITH FULL RIGHTS OF SURVIVORSHIP, AND NOT AS TENANTS IN COMMON ("Lessor" or "Grantor"), whose address is 2498 Carroll Ave, Salix, IA 51052, and RENEWABLE ENERGY EQUITY PARTNERS 1, LLC, a Delaware limited liability company ("Lessee" or "Grantee"), whose address is 638 West Maple St., Hartville, OH 44632. Lessor and Lessee may hereafter be referred to as, together, the "Parties".

RECITALS

- A. Lessor and Lessee have entered into a certain a Solar Option and Land Lease ("Lease"), dated <u>**7/01/0002**</u> ("Effective Date"), whereby Lessor has agreed to lease to Lessee certain real property, together with access easement rights and an easement for the free and unobstructed collection and conversion of solar energy across said premises in Woodbury County, Iowa, and being more particularly described on the attached <u>Exhibit A</u> ("<u>Premises</u>").
- B. The Parties desire to enter into and record this Memorandum so that third parties will have notice of the interests of the Lessee in the Premises. Capitalized terms used in this, but not otherwise defined in this Memorandum shall have the meanings ascribed to them in the Lease.

NOW, THEREFORE, in consideration of the mutual covenants and obligations of the Parties contained in this Memorandum and in the Lease, and for other good and valuable consideration, the receipt and sufficiency of which are hereby acknowledged, the Parties agree as follows:

1. Lessor and Lessee have entered into the Lease to lease and demise the Premises for solar energy purposes and to grant access and solar easements, which include prohibiting any

obstruction to the open and unobstructed access to the sun ("Solar Easement") throughout the entire Premises to and for the benefit of the area existing horizontally three hundred and sixty degrees (360°) from any point where any "Solar Facility" is or may be located at any time from time to time (each such point referred to as a "Site") and for a distance from each Site to the boundaries of the Premises, together vertically through all space located above the surface of the Premises, that is, one hundred eighty degrees (180°) or such greater number or numbers of degrees as may be necessary to extend from each point on and along a line drawn along the surface from each point along the exterior boundary of the Premises through each Site to each point and on and along such line to the opposite exterior boundary of the Premises. Pursuant to the Lease, Lessee has the exclusive right to use the Premises for solar energy purposes, together with certain related solar, access and other easement rights and other rights related to the Premises, all as more fully described in the Lease.

2. The initial term of the Lease ("<u>Option Period</u>") commences on the Effective Date and continues for a period of five years. If, prior to the expiration of the Option Period, Lessee has provided written notice to Lessor that it elects to extend the Lease term, the Lease shall be automatically extended for the Extended Term. The Extended Term shall commence on the Extended Term Date included in the Option Notice and continue until a date that is 30 years after the Extended Term Date unless sooner terminated in accordance with the terms of the Lease. Lessee has the right and option to extend the Extended Term for four additional periods of five years (each a "<u>Renewal Term</u>").

3. Subject in all respects to the terms and conditions of the Lease, Lessor has agreed that, from and after the Effective Date of the Lease, any right, title or interest created by Lessor in favor of or granted to any third party shall be subject to (i) the Lease and all of Lessee's rights, title and interests created thereby, (ii) any lien of any lender of Lessee's then in existence on the leasehold estate created by the Lease, and (iii) Lessee's right to create a lien in favor of any lender of Lessee's.

4. Lessee and any successor or assign of Lessee has the right under the Lease, without need for Lessor's consent, to do any of the following, conditionally or unconditionally, with respect to all or any portion of Lessee's right, title or interest in the Lease: hypothecate, mortgage, grant or pledge, or assign, sublease, transfer, or convey, provided that (i) any such assignment, transfer or conveyance shall not be for a period beyond the Term of the Lease; (ii) the assignce or transferee shall be subject to all of the obligations, covenants and conditions applicable to the Lessee; and (iii) Lessee shall be fully relieved from liability as to the rights, title and interest and obligations so assigned.

5. The Premises shall be held, conveyed, assigned, hypothecated, encumbered, leased, used and occupied subject to the covenants, terms and provisions set forth in this Memorandum and in the Lease, which covenants, terms and provisions shall run with the Premises, and shall be binding upon and inure to the benefit of the Parties, and the Parties' respective heirs, executors, administrators, successors and assigns.

6. The terms and conditions of the Lease are incorporated by reference into this Memorandum as if set forth fully herein at length. In the event of any conflict between the terms and provisions of the Lease and this Memorandum, the Lease shall control.

7. This Memorandum may be executed in counterparts, each of which shall be deemed an original and all of which when taken together shall constitute one and the same document.

[SIGNATURE PAGE FOLLOWS]

Received from Christopher Widman 1/22/24 - Zoning Commission Public Hearing 2022-09649 MESCED8/8/5/2/22/20332:28/8/PMNP Rage 4 45/06 6

IN WITNESS WHEREOF, the Parties have executed this Memorandum as of the date set forth above.

LESSOR

DEBORAH L. HARPEN

STATE OF IOWA

SS:

COUNTY OF WOODBURY

Before me, a Notary Public in and for the personally appeared ANTHONY J. HARPENAU AND DEBORAH L. HARPENAU, HUSBAND AND WIFE who proved to me on the basis of satisfactory evidence to be the person whose name is subscribed to the within instrument and acknowledged to me that he executed the same in his authorized capacity, and that by his signature on the instrument, the person, or the entity upon behalf of which the person acted, executed the instrument.

I certify under PENALTY OF PERJURY under the laws of the State of Iowa that the foregoing paragraph is true and correct.

WITNESS my hand and official seal.

GIVEN UNDER MY HAND AND SEAL OF OFFICE on this 25th day of July _____

AUSTIN GUTZMANN Commission Number 819693 MY COMMISSION EXPIRES AUGUST 21, 2022

Signature (seal)

ustin Gutzmann

LESSEE

RENEWABLE ENERGY EQUITY PARTNERS 1, a Delaware limited liability company

By:

Name: Erik Klein

Title: President

STATE OF OHIO)) SS: COUNTY OF STARK)

BEFORE ME, the undersigned authority, a Notary Public in and for said state, on this day personally appeared before me ERIK KLEIN, President, known or proved on acceptable evidence to me to be the person whose name is subscribed to the foregoing instrument, and acknowledged to me that he executed the same for the purposes and consideration therein expressed.

GIVEN UNDER MY HAND AND SEAL OF OFFICE on this $\frac{\partial q}{\partial q}$ day of ,2022.

Name: County of Residence My Commission Expires:

ADAM M. RUNKLE Attorney at Law NOTARY PUBLIC, STATE OF OHIO My Commission Has No Expiration Date Section 147.03 O.R.C. Received from Christopher Widman 1/22/24 - Zoning Commission Public Hearing

2022-09649 MESSED 80850 20202 20 33 2 28 8 PANP AGRE 6 6 for 6

EXHIBIT A

Legal Description of Property

All of the following tracts or parcels of land, situated in Woodbury County, State of Iowa, consisting of 189.66 acres, more particularly described as follows:

The Southeast Quarter (SE 1/4) and the East Half (E 1/2) of the East Half (E 1/2) of the Southwest Quarter (SW 1/4) of Section Thirty-six (36), Township Eighty-seven (87) North, Range Forty-seven (47) West of the Fifth Principal Meridian, in the County of Woodbury and State of Iowa, except that part described as follows: All that part of the Southeast Quarter (SE 1/4) of the Southwest Quarter (SW1/4) of Section Thirty Six (36), Township Eighty Seven (87) North, Range Forty Seven (47) West of the Fifth Principal Meridian, Woodbury County, Iowa, described as commencing at the South Quarter (S 1/4) corner of sald Section Thirty Six (36), Township Eighty Seven (87) North, Range Forty Seven (47), thence due West along the South line of the Southwest Quarter (SW 1/4) of Section Thirty Six (36), Township Eighty Seven (87), Range Forty Seven (47), Two Hundred Eightyseven and Twenty Hundredths feet (287.20') to the Point of Beginning, thence continuing due West along said South line Three Hundred Sixty One and Fifty Hundredths feet (361.50'), thence North One Degree Fifty-two Minutes Zero Seconds (N 01*52'00") West Three Hundred Sixty One and Fifty Hundredths feet (361.50'), thence due East parallel with the South line of the Southwest Quarter (SW 1/4) of Section Thirty Six (36), Township Eighty Seven (87), Range Forty Seven (47), Three Hundred Sixty One and Fifty Hundredths feet (361.50'), thence South One Degree Fifty-two Minutes Zero Seconds (S 01°52'00") East Three Hundred Sixty One and Fifty Hundredths feet (361.50') to the Point of Beginning. Tract contains 3.00 acres including Public Road, and 2.38 acres, excluding Public Road.

Note: The South line of the Southwest Quarter (SW 1/4) of Section 36-87-47 is assumed to bear due West.

Deed Reference: Volume 722, Page 9076 of the Office of the Recorder of Woodbury County, Iowa.

PPN: 874736400002 (39.00 acres), 874736400003 (37.58 acres), 874736400004 (36.62 acres), 874736300005 (36.46 acres), and 874736400001 (40.00 acres)

Received from Peter Widman 1/22/24 - Zoning Commission Public Hearing

Thomas Jefferson Institute For Public Policy

Support	TJI
---------	-----

Q Search

bout		Issues	Opinio
------	--	--------	--------

)Li



Subscribe



Solar installations hasten loss of Virginia farmland

by Barbara Hollingsworth posted under Agriculture, Energy, Energy / Environment, News

Virginia lost about 2,000 acres of productive farmland per week in 2021, according to data released in February by the U.S. Department of Agriculture. There are many reasons why farmers sell off their land, including development pressures, lack of interest by younger members of farming families, and the difficulties of turning a profit in the face of everchanging market and weather conditions.

But there is now a new threat to Virginia's agricultural base, which has a \$70 billion economic impact on the commonwealth annually, according to the Virginia Farm Bureau.

Related Posts



Democrats Preserve **Electric** Car Mandate, But Promise Review of Virginia Net Zero Laws

Jan. 18, 2024



Gov. Youngkin's tax plan will unleash opportunity

Jan. 17, 2024

Recent Posts



1

In 2015, there were no utility-sized solar "farms" in Virginia. Now there are 44, with more on the drawing boards.

That's because in 2020, the Virginia General Assembly passed, and then Gov. Ralph Northam signed, the Virginia Clean Economy Act, which requires the two largest electric utilities in the state, Dominion Energy and Appalachian Power, to become "carbon free" by 2045 and 2050 respectively. The law sparked a flurry of multi-million-dollar investments in solar installations throughout the commonwealth.

But has this rapid rush to install solar panels on thousands of acres of Virginia countryside been wise, given the fact that Virginia's population is growing, solar facilities require a huge amount of rural land that could be used for agriculture, and due to a variety of factors including drought, military incursions overseas and supply chain failures, even President loe Biden has said that the United States is now facing a potential food shortage?

Only three states had more solar energy installations than Virginia in 2021, according to Bill Shobe, energy economist at the University of Virginia. But it's still a fraction of the total electricity used by Virginians.

According to the U.S. Energy Information Administration, as of January 2022, natural gas accounted for nearly half (48 percent) of all utility-scale electricity generation in Virginia, followed by nuclear (33 percent), coal (10 percent) and renewables (8 percent) - of which solar accounted for only 4 percent. So the real-life effects of a massive switch to solar energy has yet to be felt by most Virginians living in urban and suburban areas.

But rural Virginians are already seeing the effects of allowing industrial-size solar "farms" to replace real farms.

Not surprisingly, the vast majority of these new solar installations are being built in rural communities, particularly in Southside and Central Virginia where land is more plentiful than money and local public officials often struggle to pay the bills.

According to the <u>Virginia Solar Initiative</u>, a statewide survey released in April by U.Va.'s Weldon Cooper Center and the Virginia Department of Energy, 51 local governmental authorities have been approached for



Requires Allies and a Path Through the Mines

lan. 8, 2024



The Case for WMATA **Bankruptcy**'

Dec. 14, 2023



Is Making the SAT/ACT Optional Better or Worse for **Both Colleges** and Students?

Nov. 17, 2023

permission to erect large-scale solal/27/3tal fan BAS977716879 Jut Schlen BAs, and 44 have already approved such applications.

The latest was the Charlotte County Board of Supervisors' <u>approval</u> in July of a conditional use permit to allow a gigantic 877-megawatt solar installation to be erected on 21,000 acres, which will be one of the largest such facilities east of the Mississippi River. Dominion Energy, which plans on purchasing the solar farm from Reston-based Randolph Solar after it's built, sweetened the deal by promising the county that it would accelerate its \$1 million payment for a previously approved solar project.

A 1,330-acre solar "farm" got the green light in <u>King William County</u>, as did a smaller 268-acre solar facility approved by the <u>Henry County</u> Board of Zoning Appeals.

Rural officials are being courted by solar developers, many from out of state, who offer financial incentives if they vote for special use permits to allow these industrial facilities to be built on land zoned for agriculture. In fact, one of the Virgina Solar Initiative survey participants <u>wrote</u> that local leaders "are keenly aware that solar energy production is highly land-consumptive and that solar energy providers want the lower cost farmland with no development improvements" — in other words, land that is already producing food or could quickly be converted to crop production.

"Once the facility is built, it's paying into the tax base without making any substantial demands on local services," Shobe told Virginia Public Radio. "For localities rich in land resources, this can be a very substantial contribution."

But when local officials focus on the short-term financial benefits without thinking about the future ramifications of allowing these industrial power plants on land that is supposed to be reserved for agriculture, they may be trading one form of environmental degradation for another.

For example, <u>Dr. Rattan Lal</u>, Distinguished Professor of Soil Science at Ohio State University, points out that soil sequesters more than three times the amount of carbon locked in all the plants and animals on Earth. Yet construction and maintenance of industrial-size solar facilities prevents the natural process of soil replenishment from occurring.

And as the Essex County Conservation Alliance points out, farmland lost is farmland lost forever."

So ironically, the legislature's requirement that the largest utilities in Virginia become "carbon free" in less than 25 years means that there will be a lot more carbon-sequestering farmland lost in the commonwealth.

How much? Solar farms require as much as six to eight acres to produce just one megawatt of electricity. Up to 104,000 acres of forest/farmland would have to be sheathed in solar panels made of glass and highly toxic metals like lead and cadmium telluride to produce about 13,000 megawatts of electricity. And that's only when the sun shines.

Soil degradation is not the only problem. Denuded landscape is more prone to erosion, meaning that nutrients are more likely to be washed into the watershed and wind up in Chesapeake Bay, which the commonwealth is already spending millions of dollars to prevent. In March, the Virginia Department of Environmental Quality announced that starting in 2025, solar panels would be considered "<u>unconnected impervious areas</u> when performing post-development water quality calculations" of stormwater runoff, which will likely increase the cost of these installations.

Earlier this year, Gov. Glenn Youngkin signed <u>House Bill 206</u>, which says that if the DEQ finds a potential "significant adverse impact on wildlife, historic resources, prime agricultural soils, or forest lands," the solar facility in question would be required to submit a mitigation plan for public comment. The bill states that disturbing more than 10 acres of prime agricultural land, 50 acres of contiguous forest, and registered forest land automatically requires a mitigation plan.

These mitigation efforts will raise the price of solar-generated power for Virginia consumers even though the cost of the solar panels themselves, most of which are now made in China, have come down in recent years.

Michael Shellenberger, author of "Apocalypse Never," told the Thomas Jefferson Institute's <u>Virginia Energy Consumer Conference</u> last October that solar panels are cheaper now due to multi-billion-dollar subsidies by the Chinese government, which uses dirty coal and forced labor to produce them. He also noted that "there is no plan" to deal with the huge amount of <u>hazardous waste</u> from obsolete solar panels once they have reached the end of their 15-to-25-year life span.

That means that some solar farms el/2212d Imites in 2002 With start becoming hazardous waste sites in 2036, even before the Virginia Clean Economy Act's "carbon free" mandates kick in.

"Once you deal with the cost of the waste, electricity from solar ends up being four times higher than they had anticipated," Shellenberger, <u>TIME</u> <u>Magazine's 2008 "Hero of the Environment</u>, pointed out. "I changed my mind about renewables when I understood that they require significantly more land," he added. "Princeton University just confirmed about 300 times more land on average to generate the same amount of electricity from a wind farm or a solar farm as from a natural gas or nuclear plant."

Thanks to the General Assembly, Virginia is on track to lose a massive amount of food-growing and carbon-sequestering farmland for an inefficient and intermittent technology that could quadruple electricity prices and create thousands of acres of toxic waste.

Local officials who are thinking about approving special use permits to allow more industrial-sized solar facilities to be built on agricultural land in their jurisdictions owe it to their constituents to tally up all of the potential future costs – especially the loss of irreplaceable farmland – as well as the benefits before signing off on this supposedly "free" form of energy production.



Barbara Hollingsworth is a Visiting Fellow with the Thomas Jefferson Institute and a former editorial page editor with the Fredericksburg Free Lance-Star. She may be reached at <u>BarbHoll3@gmail.com</u>.

Five Reasons To Reject
 Offshore Wind Project
 (The video shows Number
 Five)

No MVP in this Trading ≫ Deal?

OPINION GUEST ESSAY

Are There Better Places to Put Large Solar Farms Than These Forests?

By Gabriel Popkin

1

Mr. Popkin is an independent journalist who writes about science and the environment. He has written extensively about threats to trees and forests. Sept. 21, 2022

CHARLOTTE COURT HOUSE, Va. — In Charlotte County, population 11,448, forests and farms slope gently toward pretty little streams. The Roanoke River, whose floodplain includes one of the most ecologically valuable and intact forests in the Mid-Atlantic, forms the county's southwestern border.

On a recent driving tour, a local conservationist, P.K. Pettus, told me she's already grieving the eventual loss of much of this beautiful landscape. The Randolph Solar Project, a 4,500-acre project that will take out some 3,500 acres of forest during construction, was approved in July to join at least five other solar farms built or planned here thanks to several huge transmission lines that crisscross the county. When built, it will become one of the largest solar installations east of the Rocky Mountains. Although she is all for clean energy, Ms. Pettus opposed the project's immense size, fearing it would destroy forests, disrupt soil and pollute streams and rivers in the place she calls home.

"I was so excited and hoped to see solar canopies over parking lots, solar panels on rooftops, solar panels on big box stores" after Virginia passed a 2020 law requiring the elimination of fossil fuels from its power sector by 2050, Ms. Pettus says. "I never dreamed it would involve so much deforestation and grading in a place I deeply care about."

The conflict Ms. Pettus described is becoming increasingly common in rural Virginia, where a recent boom in solar farm construction has given many people pause. Conservationists and farmland advocates argue that the solar gold rush is displacing valuable forests and farms when panels could instead be going on already developed or degraded land, including abandoned industrial sites and landfills. Some even warn that a decades-long push to protect the Chesapeake Bay could be undermined by panel-driven forest loss.

Since approving Randolph and another large installation, Charlotte County has put a hold on any new solar projects until at least 2024. Measures like these, which have been imposed in at least 31 states, may become a major hindrance to carrying out the Inflation Reduction Act, recently signed into law by President Biden. For the great promise of renewable energy to be realized, states like Virginia must create an environment where solar, nature and people can peaceably coexist.

"It's very unsettling from our side to see the hardening on the sides of the issue," says Judy Dunscomb, a senior conservation scientist with the Nature Conservancy, which supports both renewable energy and forest conservation. "Folks are trying to push through these really big projects on the one hand, and localities are becoming increasingly anxious about the potential impacts of those projects."



The Amazon Solar Farm, developed by Dominion Energy, in Climax, Va., a 1,500-acre, 120-megawatt project. Melissa Lyttle for The New York Times

The ambitious targets in Virginia's 2020 Clean Economy Act make it an early mover in the Eastern United States, but nearly every state could face some version of this conflict. In every conceivable scenario that avoids catastrophic climate change, solar energy must play a central role in shifting our economy off fossil fuels. For example, a recent report from Net-Zero America, a research group at Princeton University, found that for the U.S. economy to be fully decarbonized by 2050, U.S. solar production may need to grow more than 20-fold, potentially occupying an aggregate area the size of West Virginia.

Utility-scale solar is now as cheap as or cheaper than any other form of power, but it is space-intensive. The American Farmland Trust projects that to meet renewable energy targets, many Eastern states, which have relatively high population densities, may need to devote between 1.5 percent and 6 percent of their undeveloped land to solar panels.

Still, there's plenty of space for those panels, even in a future in which most or all of our electricity comes from clean sources and in which widespread deployment of electric cars and heat pumps ratchets up demand for electricity. Several independent estimates suggest the country could power itself with roughly the acreage currently dedicated to land most everyone would agree is already degraded. And up to 39 percent could be met by putting panels on roofs. "We have tremendous opportunity on rooftops, on parking lots, on other areas like that," says Garrett Nilsen, the deputy director for the U.S. Department of Energy's Solar Energy Technologies Office.

Yet rooftops and parking lots are not where most panels are going in Virginia, or elsewhere in the United States. A 2021 study found that most solar panels in Virginia end up in forests and on farmland. And nationwide, about half of new solar power plants are built in deserts; more than four-fifths of the rest go on farmland, forestland or grasslands, according to a separate analysis.

That makes sense; such land is often cheap and easy to build on. Public and corporate policies are also driving big solar development to such spaces. The 2020 Virginia Clean Economy Act has converged with the needs of one of the state's fastest-growing industries: data centers. Many of these facilities are operated by tech giants, such as Amazon, Google and Microsoft, that have committed to renewable energy. The centers will soon gobble up two gigawatts of power, a recent report estimated — almost one-sixth of the state's total power consumption.

Neither the state nor the tech giants determine where new solar projects go. Siting is instead left up to developers, who often seek out large, flat parcels near transmission lines, and to local governments and planning and zoning boards, which are often unprepared to assess solar's environmental impacts. And Virginia offers relatively few incentives to encourage development on rooftops, parking lots or other developed or degraded areas.

The solar installations that are coming online will help reduce carbon emissions from fossil fuels. But the forests and farms they often replace help the climate too. Virginia's forests absorb about one-fifth of the state's emitted carbon dioxide, and it will need every bit of those trees' carbon-sucking power to offset emissions from hard-to-decarbonize sectors such as transportation and heavy industry, Ms. Dunscomb says.

Forests also support wildlife, prevent erosion and keep pollutants from running off into waterways. Deforested land loses some of its ability to absorb storm water, leading to increased flood risk and dirtier water downstream. At the same time that Virginia is attempting to add some 30,000 acres of forest annually to meet its obligations under the Chesapeake Bay Agreement, which requires that states in the bay's watershed reduce the pollution they send into the bay, it may be losing close to that amount to new solar arrays, estimates Chris Miller of the Piedmont Environmental Council in Warrenton.

Farmland's environmental impact is more mixed — farmland can be a carbon sink or source, an absorber or source of water pollution and a stronghold or destroyer of biodiversity, depending on how it's managed. But it has another obvious and important use; growing food. Solar panels typically take farmland out of production, and it's not yet clear whether these conversions are temporary or permanent.

These issues came to a head during the multiyear debate over the Randolph Solar Project, which will deliver a whopping 800 megawatts to the grid, nearly as much as a typical nuclear plant.

Ms. Pettus fears that Randolph, along with several other large projects that have already been approved in the county, will send soil and storm water streaming into Roanoke Creek, which includes several pristine wetlands and ultimately drains into the Roanoke River. Runoff from deforested slopes could harm water quality and aquatic life, Ms. Pettus says.

Francis Hodsoll, the chief executive of SolUnesco, the developer of the Randolph Solar Project, has promised to preserve 6,000 acres of trees on the 13,000-acre site, create wildlife corridors and ensure that the project doesn't harm water quality — something he acknowledges certain earlier projects did not do. "I think everybody who wants solar to continue in Virginia has gotten very serious about this issue," he says.

Aaron Ruby, a media relations manager for Dominion Energy, which plans to buy the project and complete its construction, promises that the company will maintain protective buffers around wetlands and waterways, capture storm water and minimize grading and topsoil loss. Still, 3,500 acres of forest will be removed to make room for the panels. Much of that would likely have been cut anyway at some point, but the solar project will prevent new trees from regrowing and absorbing carbon.


After numerous hearings the county's board of supervisors gave the project a conditional use permit in July, enticed by hundreds of millions of dollars in projected revenue that the officials hope will allow them to lower property taxes.

The solar boom has created new alliances. Bigging an an advisor of the solar boom has created new alliances. Bigging an advisor of the solar boom has created new alliances. Bigging and the generally, have found themselves joining farm bureaus to call for measures to reduce large-scale solar's impacts on nature and farmland. Last spring, the Virginia legislature passed a bill acknowledging that utility-scale solar can have a "significant adverse impact" on forests and farmland and creating an advisory panel to develop measures to reduce this impact.

Meanwhile, libertarians and free-market conservatives have allied with the solar industry to back property owners' rights to use their land as they wish.

There are also softer values at play. Solar panels can have a futuristic beauty, but for many people they're a blight. Much of the opposition to large solar projects has centered less on nature than on aesthetics, historical preservation, property values and rural character. Some of it has also been fueled by misinformation.

Motivated residents can scuttle projects, as happened last year when the Culpeper County board of supervisors nixed a proposed solar installation in central Virginia in response to citizen opposition. Other counties have revised zoning rules to restrict the size of new projects or even ban them altogether. And again, it's not just happening in Virginia: Researchers from M.I.T. found that between 2008 and 2021, 53 utility-scale renewable energy projects were delayed or blocked in the United States, leading to a loss of almost 4,600 megawatts of generating capacity — enough to power nearly a million homes.



A Dominion Energy solar field on former farmland in Pittsylvania County, Virginia. Melissa Lyttle for The New York Times

If today's relatively modest solar rollout is already facing such strong headwinds, imagine what will happen when states and companies move toward going 100 percent renewable. The Inflation Reduction Act's tax credits and other incentives could quintuple the amount of solar power generating capacity installed annually by 2025, according to Princeton's Zero Lab, but only if developers and installers win approval for projects.

There are plenty of places where solar energy could be developed without triggering conflicts with natural resources or concerns about rural landscapes. Rooftops and parking lots combined could, in theory, meet nearly 80 percent of the nation's electricity needs, according to the Department of Energy. But absent incentives, such sites are generally more expensive to develop than forest or farmland.

Dominion, in partnership with The Nature Conservancy, will also be developing a solar farm in southwestern Virginia on a flattened mountaintop that was blasted away for coal. Projects like this one hit a sweet spot: big enough to realize economies of scale, sited on already degraded land and poised to boost the economy of a region that sorely needs it.

More such former industrial sites are available — on landfills, for example — but they are often far from transmission lines. And the surfaces of such sites can be unstable, making construction complicated and expensive. "We can't really brownfield our way out of this," Ms. Dunscomb acknowledges.

But an analysis she recently conducted also delivered good news: With careful planning, Virginia can meet its solar needs while protecting the most valuable forests, wetlands and other ecosystems. Marginal farmland with poor soil, typically used for hay or pasture rather than crops, could be a better option than forest or prime farmland, for example. While some places are too steep or too far from high-voltage transmission lines to be potential solar sites, a more equitable, transparent and environmentally sensitive distribution of solar energy is possible.


States that are still ramping up their solar efforts should learn from what's happening in Virginia. Because just about the worst thing that could happen to the climate is for one of its best allies to be seen as such a bad neighbor that nobody wants it around.

Gabriel Popkin is an independent journalist who writes about science and the environment. He has written extensively about threats to trees and forests.

The Times is committed to publishing a diversity of letters to the editor. We'd like to hear what you think about this or any of our articles. Here are some tips. And here's our email: letters@nytimes.com.

Follow The New York Times Opinion section on Facebook, Twitter (@NYTopinion) and Instagram.

A version of this article appears in print on , Section SR, Page 10 of the New York edition with the headline: Are There Better Places to Put Large Solar Farms?



WOODBURY COUNTY COMMUNITY AND ECONOMIC DEVELOPMENT

620 Douglas Street – Sixth Floor, Sioux City, IA 51101 Phone: 712-279-6609 | Fax: 712-279-6530

Web: woodburycountyiowa.gov

Preliminary Report

Conditional Use Permit for the "disturbance of earthen materials, import of earthen materials, crushing aggregate materials, staging crushed aggregate temporarily, exporting crushed aggregate, and rectifying site. NTENTS

Applicant(s) / Owner(s):JB Holland Construction / James A. OrrParcel #:894632300022Application Type:Conditional Use PermitTownship/Range:T89N R46WZoning District:General CommercialQuarter:SE ¼ of the SW ¼Zoning District:General CommercialCommercialTotal Acres:29.17Conticural District:Floodplain District:Current Use:Agricultural Pro-applicationJanuary 25, 2024Application Date:January 25, 2024Image Action Section SolutionsApplication Date:January 25, 2024Legal Notice Date:February 20, 2024Neighbor Notice Date:February 26, 2024Board of Adjustment PublicMarch 4, 2024	APPLICATION	DETAILS	PROPERTY DE	TAILS	REPORT CONTENTS
James A. OrrSection:32Application Type:Conditional Use PermitQuarter::SE ¼ of the SW ¼Zoning District:General CommercialGeneral CommercialTotal Acres:29.17CommercialCurrent Use:AgriculturalProposed Use:AgriculturalProposed Use:AgriculturalPro-applicationJanuary 25, 2024Legal Notice Date:February 20, 2024Neighbor NoticeFebruary 21, 2024Date:February 26, 2024Commission Review Date:March 4, 2024Board of Adjustment PublicMarch 4, 2024	Applicant(s) /	JB Holland	Parcel #:	894632300022	PROJECT SUMMARY
Application Type:Conditional Use PermitZoning District:General CommercialTotal Acres:29.17Current Use:AgriculturalProposed Use:AgriculturalPre-applicationJanuary 25, 2024Meeting:January 25, 2024Application Date:February 20, 2024Neighbor NoticeFebruary 21, 2024Date:February 26, 2024Board of Adjustment PublicMarch 4, 2024	Owner(s):	Construction /	Township/Range:	T89N R46W	ZONING ORDINANCE CRITERIA FOR
Image: Construct:PermitZoning District:General CommercialPROPOSED CONDITIONAL USE LEGAL NOTIFICATION PROPERTY OWNER(S) NOTIFICATION MAPTotal Acres:29.17Journal Construct:Floodplain District:Zone X (Not in Floodplain)PROPOSED CONDITIONAL USE LEGAL NOTIFICATION MAPTotal Acres:29.17Journal Construct:Floodplain District:Zone X (Not in Floodplain)Current Use:Agricultural Pre-application Meeting:Address:NonePre-application Date:January 25, 2024 Legal Notice Date:February 20, 2024 February 21, 2024After State Construction Commission Review Date:After State Construction CommissionAfter State Construction ConstructionZoning Commission Review Date:February 26, 2024After State Construction CommissionAfter State Construction ConstructionAfter State Construction ConstructionBoard of Adjustment PublicMarch 4, 2024March 4, 2024After State Construction ConstructionAfter State Construction ConstructionAfter State Construction ConstructionBoard of Adjustment PublicMarch 4, 2024After State Construction ConstructionAfter State Construction ConstructionState Construction ConstructionBoard of Adjustment PublicMarch 4, 2024After State Construction ConstructionAfter State Construction ConstructionStote Construction Construction ConstructionBoard of Adjustment PublicMarch 4, 2024After State Construction ConstructionStote Construction Construc		James A. Orr	Section:	32	BOARD APPROVAL
Zoning District:General CommercialCommercialCommercialTotal Acres:29.17Zone X (Not in District:FloodplainZone X (Not in Proposed Use:AgriculturalProposed Use:AgriculturalAddress:NoneSTAKEHOLDER COMMENTSPre-applicationJanuary 25, 2024IOCATIONSTIE PLANMeeting:Application Date:January 25, 2024AESOIL REPORTApplication Date:January 20, 2024AESOIL REPORTNeighbor NoticeFebruary 20, 2024AESOIL REPORTDate:ZoningFebruary 26, 2024GcFloodplainZoningFebruary 26, 2024GcGcFloodplainReview Date:March 4, 2024HIGHWAY 20HIGHWAY 20HIGHWAY 20Board of Adjustment PublicMarch 4, 2024HIGHWAY 20HIGHWAY 20STORM WATER POLLUTION PREVENTION PLAN (SWPPP)	Application Type:	Conditional Use	Quarter:	SE ¼ of the SW ¼	
Doming District:CommercialTotal Acres:29.17Current Use:AgriculturalProposed Use:AgriculturalPre-applicationJanuary 25, 2024Meeting:IOCATIONApplication Date:January 25, 2024Legal Notice Date:February 20, 2024Neighbor NoticeFebruary 21, 2024Date:GcZoningFebruary 26, 2024CommissionMarch 4, 2024Adjustment PublicMarch 4, 2024		Permit	Zoning District:	General	
Total Acres:29.17Current Use:AgriculturalProposed Use:AgriculturalPre-applicationJanuary 25, 2024Meeting:Address:Application Date:January 25, 2024Legal Notice Date:February 20, 2024Neighbor NoticeFebruary 21, 2024Date:Stake of the second	Zoning District:	General		Commercial	LEGAL NOTIFICATION
IterativeDistrictProodplainProodplainStarkeHoldber CommentsProposed Use:AgriculturalPre-applicationJanuary 25, 2024Meeting:IOCATIONApplication Date:January 25, 2024Legal Notice Date:February 20, 2024Neighbor NoticeFebruary 21, 2024Date:February 26, 2024ZoningFebruary 26, 2024Review Date:March 4, 2024Board ofMarch 4, 2024Adjustment PublicMarch 4, 2024		Commercial	Floodplain	Zone X (Not in	PROPERTY OWNER(S) NOTIFICATION
Proposed Use:AgriculturalProposed Use:AgriculturalPre-applicationJanuary 25, 2024Meeting:January 25, 2024Application Date:January 25, 2024Legal Notice Date:February 20, 2024Neighbor NoticeFebruary 21, 2024Date:GcZoningFebruary 26, 2024Keview Date:March 4, 2024Board ofMarch 4, 2024Adjustment PublicMarch 4, 2024	Total Acres:	29.17	District:	Floodplain)	МАР
Pre-application Meeting:January 25, 2024AECONTOURSApplication Date:January 25, 2024January 25, 2024Soil REPORTLegal Notice Date:February 20, 2024February 21, 2024February 21, 2024Neighbor NoticeFebruary 21, 2024GcFloodplainDate:CommissionFebruary 26, 2024GcGcZoningFebruary 26, 2024February 26, 2024GcGcBoard of Adjustment PublicMarch 4, 2024Highway 20Highway 20Floodplain	Current Use:	Agricultural	Address:	None	STAKEHOLDER COMMENTS
Meeting:AApplication Date:January 25, 2024Legal Notice Date:February 20, 2024Neighbor NoticeFebruary 21, 2024Date:CommissionZoningFebruary 26, 2024CommissionFebruary 26, 2024Board ofMarch 4, 2024Adjustment PublicMarch 4, 2024	Proposed Use:	Agricultural	LOCATION		SITE PLAN
Application Date:January 25, 2024Legal Notice Date:February 20, 2024Neighbor NoticeFebruary 21, 2024Date:January 26, 2024ZoningFebruary 26, 2024CommissionFebruary 26, 2024Board ofMarch 4, 2024Adjustment PublicMarch 4, 2024	Pre-application	January 25, 2024		AE	CONTOURS
Legal Notice Date: February 20, 2024 Neighbor Notice February 21, 2024 Date: Zoning Zoning February 26, 2024 Commission Review Date: Board of March 4, 2024 Adjustment Public March 4, 2024	Meeting:		AE AE		PARCEL REPORT
Legal Notice Date: February 20, 2024 Neighbor Notice February 21, 2024 Date: GC Zoning February 26, 2024 Commission February 26, 2024 Review Date: GC Board of March 4, 2024 Adjustment Public Highway 20	Application Date:	January 25, 2024	E		SOIL REPORT
Date: Commission February 26, 2024 GC ELEVATION Commission Review Date: GC GC GRADING PERMIT APPLICATION Board of March 4, 2024 HIGHWAY 20 HIGHWAY 20 GC GRADING PERMIT APPLICATION HIGHWAY 20 HIGHWAY 20 HIGHWAY 20 HIGHWAY 20 HIGHWAY 20 HIGHWAY 20	Legal Notice Date:	February 20, 2024		32	ZONING MAP
Date: Elevation Zoning February 26, 2024 Commission Gc Review Date: Grading PERMIT APPLICATION Board of March 4, 2024 Adjustment Public HIGHWAY 20	Neighbor Notice	February 21, 2024		1 1 martin	FLOODPLAIN
Zoning February 26, 2024 Commission Application Review Date: Grading Permit Application Board of March 4, 2024 Adjustment Public Highway 20 g	Date:	-		Et al	ELEVATION
Review Date: IOWA DNR NPDES PERMIT NO. 2 Board of March 4, 2024 Adjustment Public HIGHWAY 20	Zoning	February 26, 2024		GC	APPLICATION
Review Date: IOWA DNR NPDES PERMIT NO. 2 Board of March 4, 2024 Adjustment Public HIGHWAY 20	Commission	-			GRADING PERMIT APPLICATION
Board of Adjustment Public March 4, 2024	Review Date:				
Adjustment Public HIGHWAY 20 B PREVENTION PLAN (SWPPP)	Board of	March 4, 2024		A COMPANY OF THE OWNER OF THE OWNE	
	Adjustment Public		HIGHWAY 20	HIGHWAY 20	
Hearing Date:	Hearing Date:			- Dimension	

SITE PLAN EXCEPRT





PROJECT SUMMARY

JB Holland Construction (Applicant) and James A. Orr (Owner) have submitted a conditional use permit (CUP) application to use the property located on Parcel #894632300022 in T89N R46W (Concord Township), in the SE ¼ of the SW ¼ of Section 32, General Commercial (GC) Zoning District, as a location to support the north bound Highway 20 project by using the site for the "disturbance of earthen materials, import of earthen materials, crushing aggregate materials, staging crushed aggregate temporarily, exporting crushed aggregate, and rectifying the site." The property is located east of Sioux City and less than 700 FT from the corporate boundary. The property is not located within the Special Flood Hazard Area (SFHA). The requested uses are acceptable for the consideration of a CUP and compatible with Sections 3.03.3 and 3.03.4 of the Zoning Ordinance including the association with temporary heaving construction services uses such as aggregate crush & screen (temporary).

SUGGESTED ACTION:

Staff recommends approval of this proposal as it is an integral part of completing the Hwy 20 project. The suggested motion is to recommend approval of this conditional use to the Board of Adjustment as proposed.

ZONING ORDINANCE CRITERIA FOR BOARD APPROVAL

Conditional Use Permits are determined by a review of the following criteria by the Zoning Commission (ZC) and Board of Adjustment (BOA). The ZC is tasked to make a recommendation to the BOA who consider the application following a public hearing before the Board.

APPLICANT'S DESCRIPTION OF THE PROPOSED CONDITIONAL USE

Topsoils will be stripped on approximately 8 acres of the 29 acre parcel. Topsil will be stockpiles to later be replaced on all disturbed areas. Crushing aggregate/old Hwy 20 West bound lanes and all materials will be used for the grading of the new West bound Hwy 20 lanes. Equipment used for construction of Hwy 20 will be staged on site. All environmental statutes per state and county will be observed throughout. Earthen materials from the grading of Hwy 20 will be imported to parcel and will be graded for agricultural practices. All temporary crushing activities will cease and be removed and all land will be restored to its' original state.

PER SECTION 2.02(9) (C)(2)(e) PROVIDE A MAP DRAWN TO SCALE, SHOWING THE SUBJECT PROPERTY, ALL STRUCTURES AND OTHER IMPROVEMENTS, WITH THE PROPOSED CONDITIONAL USE IDENTIFIED PER STRUCTURE OR IMPROVEMENT. PROVIDE BY ATTACHMENT.

- 1. Maps
 - a. See attachment





· ·

	STAGING NOTES			108-26 08-01-0
	STAGING NOTES			
Stage 2A: Traffic:				
JS 20/IA 12 on new EB lanes JS 75 Ramps A, E & G closed to traffic				
US 75 Ramps B, B2, C, D and D2 open to traffi	c			
Glen Ellen open to traffic Buchanan (N) closed to traffic				
Grandy Drive open to traffic (right-in/right-	out only)			
Buchanan (S) open to traffic (right-in/right- Carroll Avenue closed to traffic	out only)			
Construction:				
 a) Grade and pave new US 20 W8 lanes b) Grade and pave US 20/US 75 Ramp A and A2 				
c) Obliterate Ramp E				
5) Grade and pave Buchanan (N) b) Grade and surface Carroll Avenue				
ay chose and sofface carroit prenae				
Stage 28:				
Traffic: JS 20/IA 12 on new EB lanes				
JS 75 Ramps E & G closed to traffic				
JS 75 Ramps A, H, 02, C, D and D2 open to tra Slen Ellen open to traffic	ffic			
Suchanan (N) closed to traffic	out pnly)			
Suchanan (5) open to traffic (right-in/right-	out only)			
arroll Avenue closed to traffic				
Construction: b) Continue grade and pave new US 20 WB lanes				
) Continue obliterate Ramp E				
) Continue grade and pave Buchanan (N)) Continue grade and surface Carroll Avenue				
stage 3:				
raffic:				
all traffic in normal lanes				
Construction: Construct new raised median from Sta. 427+85	to \$10			
theme di				
tage 4: Paffic:				
pen to final traffic configuration				
onstruction: onstruction Complete				
anstruction complete				
	2			
WOODBURY COUNTY PROJECT NUMBER	NHSX-020-1(179)3H-97	SHEET NUMBER	J.2	

т, ц

108-23A 08-01-08

TRAFFIC CONTROL PLAN

Traffic on US 20 and US 75 shall be maintained at all times.

°, 1

Traffic control on this project shall be in accordance with the Standard Read Plans included in Tabulation 105-4. For additional information, refer to Part 6 of the Manual on Uniform Traffic Control Devices and the current Standard Specifications. The Contractor shall coordinate traffic control with other projects in the area as needed.

The Contractor shall be responsible for coordinating traffic control with Motor Vehicle Enforcement.

Refer to IC-451 for placement or removal of Trusses. Limit closures to 20 minutes.

Access to Glen Ellen Road shall be maintained at all times.

Access to Buchanan (north) shall closed in Stage 2.

Grandy Ave & Buchanan (south) shall not be closed at the same time.

No left turns will be allowed at Grandy Ave, Buchanan (south) and Carroll Ave.

Refer to NHSR-020-1(179)--3H-97 Plans for additional staging and traffic control details.

CRITERIA 1:

The conditional use requested is authorized as a conditional use in the zoning district within which the property is located and that any specific conditions or standards described as part of that authorization have been or will be satisfied (Woodbury County Zoning Ordinance, Sec. 2.02-9).

Applicant Response:

The parcel requested falls in the GC zoning. GC zoning states that any temporary aggregate crushing falls under the need for a Condition Use Permit. JB Holland will be grading/revamping the West bound lanes of Highway 20. This parcel in question will fall in close proximity to the reconstruction of West Bound lanes on Hwy 20. The current Hwy 20 roadway in the DOT project is going to be removed, crushed, stockpiled and stored while the grading part commences. After the grading of the roadway is complete, the crushed aggregate (old Hwy 20 road surface) will be reused as the sub-base (rock that is a bedding for the concrete to be laid on top of) for the new West bound Hwy 20 DOT project. This parcel JB Holland is proposing for the Condition Use Permit is the proposed work space for the temporary crushing systems to be set up where all crushed aggregate produced for the crushing will be stockpiled to be re-used as the base for the new Hwy 20 Project after the dirt grading of Hwy 20 has been established. The extra dirt accumulated during the grading of Hwy 20 West bound lanes will be lain out on this parcel per the map attached and then all earthen material will be de-compacted and covered with the topsoil of said parcel. JB Holland feels the construction activity taking place fall under the GC zoning ordinance because the crushing of aggregate will be temporary and fully removed when the DOT Hwy 20 West bound lanes are completed. After crushing equipment is removed, the parcel will be reverted back to its' original state to be used as crop land.

Staff Analysis:

The requested uses are acceptable for the consideration of a CUP and compatible with Sections 3.03.3 and 3.03.4 of the Zoning Ordinance including the association with temporary heaving construction services uses such as aggregate crush & screen (temporary).

CRITERIA 2:

The proposed use and development will be in harmony with the general purpose and intent of this ordinance and the goals, objectives and standards of the general plan (Woodbury County Zoning Ordinance, Sec. 2.02-9).

Applicant Response:

All construction activities will cease with the completion of Hwy 20 West bound regrading and lane restoration. All environmental controls from state and county ordinances will be respected throughout the project. Saving the agricultural land is at the upmost importance to Woodbury County and JB Holland and heavy construction will be in lieu of temporary aggregate crushing portion of this permit. All materials and heavy equipment used for the temporary crushing will be removed from said parcel and the land will be restored in such manner to continue agricultural practices.

Staff Analysis:

This temporary project offers support to the completion of the IDOT Hwy 20 project.

CRITERIA 3:

The proposed use and development will not have a substantial or undue adverse effect upon adjacent property, the character of the neighborhood, traffic conditions, parking, utility facilities, and other factors affecting the public health, safety and general welfare (Woodbury County Zoning Ordinance, Sec. 2.02-9).

Applicant Response:

The proposed constructions will not impede on any current waterways, outlets, or field drainage systems. The parcel 896432300022 is now partially agricultural row crop with a slope running the length of the field. The planned import of earthen materials will widen the agricultural portion making a smoother transition to the lower drainage area that will not be disturbed. The traffic for the west bound lanes of Hwy 20 will be closed down when operations begin on this parcel and no normal traffic patterns will be disrupted. All access to Buchanan Ave N will be kept

open and the only construction traffic that will impede on Buchanan N will be that of the importing of equipment for the temporary crushing equipment. All construction equipment will yield to traffic utilizing Buchanan Ave N. Attached in the maps portion of the criteria is the DOT Hwy 20 plans and the layout for traffic routes for the West Bound lanes and Buchanan N. No city or county ROW will be impeded on or disturbed during the temporary activities.

Staff Analysis:

As with the complete Hwy 20 project, this proposal would have a temporary impact on the neighborhood during the concrete phase of the project. There does not appear to be any significate impact to parking, or other factors impacting public health.

CRITERIA 4:

The proposed use and development will be located, designed, constructed and operated in such a manner that it will be compatible with the immediate neighborhood and will not interfere with the orderly use, development and improvement of surrounding property (Woodbury County Zoning Ordinance, Sec. 2.02-9).

Applicant Response:

The operations on parcel 894632300022 will not impede on neighboring areas. The parcel now has a small row crop section with a slope running N/S in the middle of the property with a lower lying drainage area. Importing of materials will allow for a wider area for row crops and the slope will be reshaped to be more pleasing to the eye as well as better drainage to the lower lying sections of the parcel. The closing of West bound lanes will ensure that no temporary construction will effect the normal flows of traffic or neighboring areas.

Staff Analysis:

The site plan appears to be located, designed, and presented in a manner that will have minimal impact to the area during the time of use.

CRITERIA 5:

Essential public facilities and services will adequately serve the proposed use or development (Woodbury County Zoning Ordinance, Sec. 2.02-9).

Applicant Response:

No equipment or construction activities will impede on the normal flow of public facilities. This borrow will be utilized for the placement of excess materials needed to re-grade the West bound lanes of Hwy 20 along with the crushing of the aggregate for re-use as the sub-base for the new Hwy 20 West bound lanes. The placement of the borrow will ensure timely completion of the Hwy 20 West bound lanes and allow JB Holland to not impede on normal traffic flows throughout the grading of Westbound Hwy 20.

Staff Analysis:

Not applicable to the proposed use.

CRITERIA 6:

The proposed use or development will not result in unnecessary adverse effects upon any significant natural, scenic or historic features of the subject property or adjacent properties (Woodbury County Zoning Ordinance, Sec. 2.02-9).

Applicant Response:

The parcel now has highly eroded soils according to the USDA soil survey. Regrading of the higher altitude of the parcel and regrading the severely eroded slope running legthwise through the parcel will allow for better drainage, less erosion, and a more formal layout for agricultural row crops. An Archaeological Survey will be conducted prior to commencement of grading on this parcel to ensure no historical artifacts are found or disturbed. The house on this parcel that lies on the SE corner will have a better look-out to the NW as the field will be flatter and look more

appealing.

Staff Analysis:

The applicant must perform that temporary work in a manner that does not adversely impact the property or the adjacent properties.

OTHER CONSIDERATION 1:

The proposed use or development, at the particular location is necessary or desirable to provide a service or facility that is in the public interest or will contribute to the general welfare of the neighborhood or community (Woodbury County Zoning Ordinance, Sec. 2.02-9).

Staff Analysis:

As noted, this application is being requested to support the Hwy 20 project. This can be construed as a service in the public interest to complete improvements to local transportation.

OTHER CONSIDERATION 2:

All possible efforts, including building and site design, landscaping and screening have been undertaken to minimize any adverse effects of the proposed use or development (Woodbury County Zoning Ordinance, Sec. 2.02-9).

Staff Analysis:

Steps should be taken to return the property to an acceptable state.

LEGAL NOTIFICATION

Published in the Sioux City Journal's Legal Section on February 20, 2024

C12 | TUESDAY, FEBRUARY 20, 2024

Attorneys & I

PROPERTY OWNER(S) NOTIFICA	TION	MAP
Total Property Owners within 500 FT via Certified Abstractor's Listing:	12	
Notification Letter Date:	February 21, 2024	
Review Board	Zoning Commission	
Public Meeting for Review:	February 26, 2024	Barnes Barnes
Public Hearing Board:	Board of Adjustment	E C
Public Hearing Date:	March 4, 2024	
Phone Inquiries:	0	
Written Inquiries:	0	
The names of the property owners are l	isted below.	
When more comments are received after provided at the meeting.	er the printing of this packet, they will be	


Property Owner(s)	Mailing Addre	SS			Comments
Kurt D. Sypersma & Sally O'Hern-Sypersma Revocable Trust	1610 Glen Ellen Rd.	Sioux City	IA	51106	No comments.
Cornerstone Faith Center	1603 Glen Ellen Rd.	Sioux City	IA	51106	No comments.
Pamela J. Zellmer, Deed Holder	1574 Benton Ave.	Sioux City	IA	51106	No comments.
Aaron M. Hoelker & Anna R. Zellmer, Contract Holder	1574 Benton Ave.	Sioux City	IA	51106	No comments.
Steven M. & Pamela J. Hoelker JT Revocable Trust	1424 220th St.	Sergeant Bluff	IA	51054	No comments.
David L. & Gail B. McWilliams	1563 Buchanan Ave.	Sioux City	IA	51106	No comments.
Andrew T. (Ted) Orr	2222 Heights Ave.	Sioux City	IA	51104	No comments.
Buchanan Avenue Baptist Church of Sioux City, Iowa	1567 Buchanan Avenue	Sioux City	IA	51106	No comments.
Kovarna Properties LLC	1555 Hwy 20 / PO Box 5320	Sioux City	IA	51106 /51102	No comments.
Jennie Marie Thomas- Orr	330 Summit Point Ct.	Hastings	M N	55033	No comments.
James Allen Orr	16704 SW Meinecke Rd.	Sherwood	O R	97140	No comments.
Orr Living Trust (Jay & Michelle Orr)	PO Box 87	Spring Hill	K S	66083	No comments.

STAKEHOLDER COMMENTS	
911 COMMUNICATIONS CENTER:	No comments.
BNSF RAILWAY:	No comments.
CITY OF SIOUX CITY:	No comments.
FIBERCOMM:	No comments.
GOLDEN HILLS RESOURCE CONSERVATION & DEVELOMENT:	No comments.
IOWA DEPARTMENT OF NATURAL RESOURCES (IDNR):	No comments.
IOWA DEPARTMENET OF PUBLIC SAFETY:	No comments:
IOWA DEPARTMENT OF TRANSPORTATION (IDOT):	No comments.
IOWA FARM BUREAU:	No comments.
LOESS HILLS NATIONAL SCENIC BYWAY:	No comments.
LOESS HILLS PROGRAM:	No comments.
LONGLINES:	No comments.
LUMEN:	No comments.
MAGELLAN PIPELINE:	No comments.
MIDAMERICAN ENERGY COMPANY (Electrical Division):	I have reviewed the following conditional use
	permit for MEC electric and we have no
	conflicts. – Casey Meinen, 2/5/24.
MIDAMERICAN ENERGY COMPANY (Gas Division):	No comments.
NATURE CONSERVANCY IN IOWA:	No comments.
NATURAL RESOURCES CONSERVATION SERVICES (NRCS):	No comments.
NORTHERN NATURAL GAS:	No comments.
NORTHWEST IOWA POWER COOPERATIVE (NIPCO):	Have reviewed this zoning request. NIPCO has
	no issues with this request. – Jeff Zettel, 2/7/24.
NUSTAR PIPELINE:	No comments.
SIOUXLAND CHAMBER:	No comments.

SIOUXLAND DISTRICT HEALTH DEPARTMENT:	No comments.
UNION PACIFIC RAILROAD:	No comments.
WIATEL:	No comments.
WINNEBAGO TRIBE:	No comments.
WOODBURY COUNTY ASSESSOR:	No comments.
WOODBURY COUNTY CONSERVATION:	No comments.
WOODBURY COUNTY EMERGENCY MANAGEMENT:	No comments.
WOODBURY COUNTY EMERGENCY SERVICES:	No comments.
WOODBURY COUNTY ENGINEER:	I see no issues with permitting this area as a borrow/staging area for the Hwy 20 project as proposed. It is ideally located for the project work. Buchanan Avenue will be reconstructed at the south end, so any damage to the pavement will be addressed as part of the Highway 20 project. Safe access from the parcel onto Buchanan Avenue is available. I recommend approval of the conditional use permit. – Mark Nahra, 2/5/24.
WOODBURY COUNTY RECORDER:	No comments, thank you. – Diane Swoboda Peterson, 2/2/24.
WOODBURY COUNTY RURAL ELECTRIC COOPERATIVE	No comments.
(REC):	
WOODBURY COUNTY SOIL AND WATER CONSERVATION DISTRICT:	The WCSWCD has no comments regarding this proposal. – Neil Stockfleth, 2/5/24.
WOODBURY COUNTY TREASURER:	No comments.

SITE PLAN





PARCEL REPORT

2/2/24, 9:26 AM

Beacon - Woodbury County, IA / Sioux City - Parcel Report: 894632300022

CONCORD TOWNSHIP SE SW OF 32-89-46 (EX A TCT DESCRIBED AS COM AT \$ ½ CIR OF SEC 32 THNC NE 219.91 FT TO POB: THNC N 275.57 FT,

Woodbury County, A / Sioux City

894632300022

N/A

32-89-46

Summary

Parcel ID Aternate D Property Address Sec/Twp/Rng Brief Tax Description

Gross Acres

Net Acres

Zoning

District

THNC W 331.41 FT, THNC S 262.36 FT, THNC E 191.11 FT, THNC SE 141.47 FT TO POB) AND (EX ROAD ROW) (Note: Not to be used on legal documents) Deed Book/Page (9/8/2023) 29.17 29.17 [EMPTY]-[EMPTY] 0025 CONCORD/LAWTON-BRONSON Schoo District LAWTON BRONSON Neighborhood N/A

Owner

Deed Hoder ORR JAMES ALLEN 16704 SW MEINECKE RD SHERWOOD OR 97140 Contract Hoder Mailing Address ORR JAMES ALLEN 16704 SW MEINECKE RD SHERWOOD OR 97140

Land

Lot Area 29.17 Acres ;1,270,645 SF

Valuation

	2023
Classification	Agriculture
+ Assessed Land Value	\$54,540
+ Assessed Building Value	\$0
+ Assessed Dwelling Value	\$0
 Gross Assessed Value 	\$54,540
Exempt Value	\$0
 Net Assessed Value 	\$54,540

Sioux City Special Assessments and Fees

Click here to view special assessment information for this parcel.

Woodbury County Tax Credit Applications

Apply for Homestead, Military or Business Property Tax Credits

No data available for the following modules: Residential Dwellings, Commercial Buildings, Agricultural Buildings, Yard Extras, Sales, Permits, Iowa Land Records, Sioux City Tax Credit Applications, Sioux City Board of Review Petition, Photos, Sketches.


The maps and data available for access at this website are provided "as is" without warranty or any representation of accuracy, timeliness, or completeness. There are no warranties, expressed or implied, as to the appropriate use of the maps and data or the fitness for a particular purpose. The maps and associated data at this website do not represent a survey. No liability is assumed for the accuracy of the data delineated on any map, either expressed or implied.

User Privacy Policy | GDPR Privacy Notice Last Data Upload: 2/1/2024, 11:27:25 PM

Developed by

Schneider 🔿

SOIL REPORT





Map unit symbol	Map unit name	Rating	Acres in AOI	Percent of AOI	
1C3	Ida silt loam, 5 to 9 percent slopes, severely eroded	58	2.8	7.7%	
1E3	Ida silt loam, 14 to 20 percent slopes, severely eroded	18	13.0	36.4%	
10C2	Monona silt loam, 5 to 9 percent slopes, eroded	86	1.3	3.7%	
10D2	Monona silt loam, 9 to 14 percent slopes, eroded	60	5.0	14.1%	
12C	Napier silt loam, 5 to 9 percent slopes	89	13.6	38.0%	
Totals for Area of Inter	est		35.8	100.0%	

Iowa Corn Suitability Rating CSR2 (IA)

Description

This attribute is only applicable to soils in the state of Iowa. Corn suitability ratings (CSR2) provide a relative ranking of all soils mapped in the State of Iowa according to their potential for the intensive production of row crops. The CSR2 is an index that can be used to rate the potential yield of one soil against that of another over a period of time. Considered in the ratings are average weather conditions and frequency of use of the soil for row crops. Ratings range from 100 for soils that have no physical limitations, occur on minimal slopes, and can be continuously row cropped to as low as 5 for soils that are severely limited for the production of row crops.

When the soils are rated, the following assumptions are made: a) adequate management, b) natural weather conditions (no irrigation), c) artificial drainage where required, d) no frequent flooding on the lower lying soils, and e) no land leveling or terracing. The weighted CSR2 for a given field can be modified by the occurrence of sandy spots, local deposits, rock and gravel outcrops, field boundaries, and noncrossable drainageways. Even though predicted average yields will change with time, the CSR2 values are expected to remain relatively constant in relation to one another over time.

Rating Options

Aggregation Method: No Aggregation Necessary



Natural Resources Conservation Service Web Soil Survey National Cooperative Soil Survey 2/2/2024 Page 3 of 4 Aggregation is the process by which a set of component attribute values is reduced to a single value that represents the map unit as a whole.

A map unit is typically composed of one or more "components". A component is either some type of soil or some nonsoil entity, e.g., rock outcrop. For the attribute being aggregated, the first step of the aggregation process is to derive one attribute value for each of a map unit's components. From this set of component attributes, the next step of the aggregation process derives a single value that represents the map unit as a whole. Once a single value for each map unit is derived, a thematic map for soil map units can be rendered. Aggregation must be done because, on any soil map, map units are delineated but components are not.

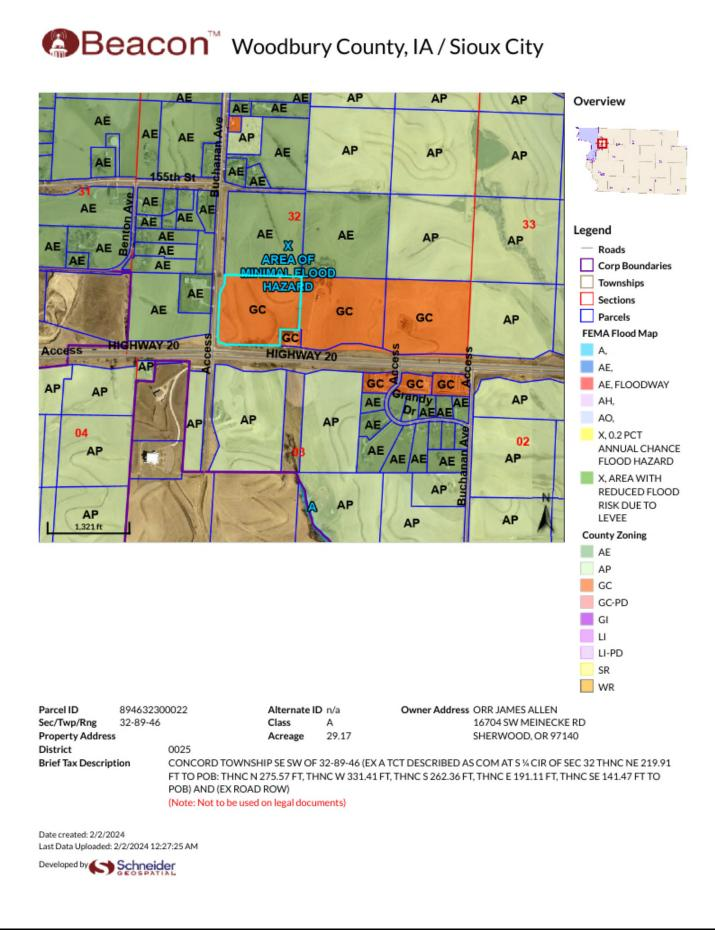
For each of a map unit's components, a corresponding percent composition is recorded. A percent composition of 60 indicates that the corresponding component typically makes up approximately 60% of the map unit. Percent composition is a critical factor in some, but not all, aggregation methods.

The majority of soil attributes are associated with a component of a map unit, and such an attribute has to be aggregated to the map unit level before a thematic map can be rendered. Map units, however, also have their own attributes. An attribute of a map unit does not have to be aggregated in order to render a corresponding thematic map. Therefore, the "aggregation method" for any attribute of a map unit is referred to as "No Aggregation Necessary".

Tie-break Rule: Higher

The tie-break rule indicates which value should be selected from a set of multiple candidate values, or which value should be selected in the event of a percent composition tie.





FLOODPLAIN The property is not located within the Special Flood Hazard Area.



APPLICATION



WOODBURY COUNTY COMMUNITY AND ECONOMIC DEVELOPMENT

Zoning Ordinance Section 2.02(9)

Page 1 of 6

CONDITIONAL USE PERMIT APPLICATION

Owner Information: _{Owner} JamesA. Orr	Applicant Information: Applicant JB Holland Construction		
Address 16704 SW Meinecke Rd.	Address 2092 State Hwy 9		
Sherwood, OR 97140	Decorah, IA 52101		
Phone	Phone (563)382-2901		
We, the undersigned, hereby apply to the Woodbury County disturbance of earthen materials, import earthe	Board of Adjustment for permission to: en materials, crushing aggregate materials, stag		
Property Information:			
Property Address or Address Range NE corner of Buchanan Ave. &	<u> </u>		
_{Quarter/Quarter} SE1/4 of the SW1/4 _{Sec} 32	Twnshp/Range_Twn: 89 Rng: 46 (Chord_		
Parcel ID # <mark>894632300022</mark>			
	Proposed Use Agricultural		
Current Zoning GC			
A formal pre-application meeting is recommended prior to submitting this application. Pre-app mtg. date <u>1/25/24</u> Staff present <u>Daviel Prinstang</u>			
The undersigned is/are the owners(s) of the described property on this application, located in the unincorporated area of Woodbury County, lowa, assuring that the information provided herein is true and correct. I hereby give my consent for the Woodbury County Community and Economic Development staff, Zoning Commission and Board of Adjustment members to conduct site visits and photograph the subject property.			
This Conditional Use Permit Application is subject to and shall be required, as a condition of final approval, to comply with all applicable Woodbury County ordinances, places, requirements and standards that are in effect at the time of final approval.			
Owner Applicant William F. Holland O=JB Holland Construction Inc,			
Date 1/25/2024	Date CN=William F. Holland Date: 2024.01.26 11:25:35-06'00'		
Fee: \$300* Case #: 6959 Check #: 10418	JAN 3 1 2024		
Receipt #:	WOODBURY COUNTY COMMUNITY & ECONOMIC DEVELOPMENT		

PER SECTION 2.02(9)(C)(2 (d) PROVIDE A SPECIFIC DESCRIPTION OF THE PROPOSED CONDITIONAL USE: (Tab at the end of each line to continue)

Topsoils will be stripped on approximately 8 acres of the 29 acre parcel. Topsil will be stockpiles to later be replaced on all disturbed areas. Crushing aggregate/old Hwy 20 West bound lanes and all materials will be used for the grading of the new West bound Hwy 20 lanes. Equipment used for construction of Hwy 20 will be staged on site. All environmental statutes per state and county will be observed throughout. Earthen materials from the grading of Hwy 20 will be imported to parcel and will be graded for agricultural practices. All temporary crushing activities will cease and be removed and all land will be restored to its' original state.

PER SECTION 2.02(9) (C)(2)(e) PROVIDE A MAP DRAWN TO SCALE, SHOWING THE SUBJECT PROPERTY, ALL STRUCTURES AND OTHER IMPROVEMENTS, WITH THE PROPOSED CONDITIONAL USE IDENTIFIED PER STRUCTURE OR IMPROVEMENT. PROVIDE BY ATTACHMENT.

PER SECTION 2.02(9) (C)(2)(e) PROVIDE A STATEMENT IN RESPONSE TO EACH OF SIX BELOW CRITEREA AND STANDARDS FOR APPROVAL OF CONDITIONAL USES AS LISTED IN SECTION 2.02(9)F OF THE ORDINANCES. (Tab at the end of each line to continue)

(a) Provide a statement to why you feel the conditional use requested is authorized as a conditional use in the zoning district within which the property is located and that any specific conditions or standards described as part of that authorization have been or will be satisfied.

See attached.

(b) Provide a statement to why the proposed use and development will be in harmony with the general purpose and intent of this ordinance and the goals, objectives and standards of the general plan. (Tab at the end of each line to continue)

All construction activities will cease with the completion of Hwy 20 West bound regrading and lane restoration. All environmental controls from state and county ordinances will be respected throughout the project. Saving the agricultural land is at the upmost importance to Woodbury County and JB Holland and heavy construction will be in lieu of temporary aggregate crushing portion of this permit. All materials and heavy equipment used for the temporary crushing will be removed from said parcel and the land will be restored in such manner to continue agricultural practices.

(c) Provide a statement to why the proposed use and development will not have a substantial or undue adverse effect upon adjacent property, the character of the neighborhood, traffic conditions, parking, utility facilities, and other factors affecting the public health, safety and general welfare. (Tab at the end of each line to continue)

The proposed constructions will not impede on any current waterways, outlets, or field drainage systems. The parcel 896432300022 is now partially agricultural row crop with a slope running the length of the field. The planned import of earthen materials will widen the agricultural portion making a smoother transition to the lower drainage area that will not be disturbed. The traffic for the west bound lanes of Hwy 20 will be closed down when operations begin on this parcel and no normal traffic patterns will be disrupted. All access to Buchanan Ave N will be kept open and the only construction traffic that will impede on Buchanan N will be that of the importing of equipment for the temporary crushing equipment. All construction equipment will yield to traffic utilizing Buchanan Ave N. Attached in the maps portion of the criteria is the DOT Hwy 20 plans and the layout for traffic routes for the West Bound lanes and Buchanan N. No city or county ROW will be impeded on or disturbed during the temporary activities.

(d) Provide a statement to why the proposed use and development will be located, designed, constructed and operated in such a manner that it will be compatible with the immediate neighborhood and will not interfere with the orderly use, development and improvement of surrounding property. (Tab at the end of each line to continue)
 The operations on parcel 896432300022 will not impede on neighboring areas. The parcel now has a small row crop section with a slope running N/S in the middle of the

parcel now has a small row crop section with a slope running N/S in the middle of the property with a lower lying drainage area. Importing of materials will allow for a wider area for row crops and the slope will be reshaped to be more pleasing to the eye as well as better drainage to the lower lying sections of the parcel. The closing of West bound lanes will ensure that no temporary construction will effect the normal flows of traffic or neighboring areas.

(e) Provide a statement to why essential public facilities and services will adequately serve the proposed use or development. (Tab at the end of each line to continue)

No equipment or construction activites will impede on the normal flow of public facilities. This borrow will be utilized for the placement of excess materials needed to re-grade the West bound lanes of Hwy 20 along with the crushing of the aggregate for re-use as the sub-base for the new Hwy 20 West bound lanes. The placement of the borrow will ensure timely completion of the Hwy 20 West bound lanes and allow JB Holland to not impede on normal traffic flows throughout the grading of Westbound Hwy 20.

(f) Provide a statement to why the proposed use or development will not result in unnecessary adverse effects upon any significant natural, scenic or historic features of the subject property or adjacent properties. (Tab at the end of each line to continue)

The parcel now has highly eroded soils according to the USDA soil survey. Regrading of the higher altitude of the parcel and regrading the severely eroded slope running legthwise through the parcel will allow for better drainage, less erosion, and a more formal layout for agricultural row crops. An Archaeological Survey will be conducted prior to commencement of grading on this parcel to ensure no historical artifacts are found or disturbed. The house on this parcel that lies on the SE corner will have a better look-out to the NW as the field will be flatter and look more appealing. Provide a statement to why you feel the conditional use requested is authorized as a conditional use in the zoning district within which the property is located and that any specific conditions or standards described as part of that authorization have been or will be satisfied.

(a)

The parcel requested falls in the GC zoning. GC zoning states that any temporary aggregate crushing falls under the need for a Condition Use Permit.

JB Holland will be grading/revamping the West bound lanes of Highway 20. This parcel in question will fall in close proximity to the reconstruction of West Bound lanes on Hwy 20. The current Hwy 20 roadway in th DOT project is going to be removed, crushed, stockpiled and stored while the grading part commences. After the grading of the roadway is complete, the crushed aggregate (old Hwy 20 road surface) will be reused as the sub-base (rock that is a bedding for the concrete to be laid on top of) for the new West bound Hwy 20 DOT project.

This parcel JB Holland is proposing for the Condition Use Permit is the proposed work space for the temporary crushing systems to be set up where all crushed aggregate produced for the crushing will be stockpiled to be re-used as the base for the new Hwy 20 Project after the dirt grading of Hwy 20 has been established. The extra dirt accumulated during the grading of Hwy 20 West bound lanes will be lain out on this parcel per the map attached and then all earthen material will be de-compacted and covered with the topsoil o said parcel. JB Holland feels the construction activity taking place fall under the GC zoning ordinance because the crushing of aggregate will be temporary and fully removed when the DOT Hwy 20 West bound lanes are completed. After crushing equipment is removed, the parcel will be reverted back to its' original state to be used as crop land.





	STAGING NOTES	
Stage 2A: Traffic: US 20/1A 12 on new EB lanes US 75 Rumps A, E & G closed to traffic US 75 Rumps B, B2, C, D and D2 open to traffic Glen Ellen open to traffic Buchanan (N) closed to traffic (right-in/right-out only	3	
Buchanan (S) open to traffic (right-in/right-out only Carroll Avenue closed to traffic Construction: a) Grade and pave new US 20 WB lanes b) Grade and pave US 20/US 75 Ramp A and A2 c) Obliterate Ramp E	;	
d) Grade and pave Buchanan (N) e) Grade and surface Carroll Avenue Stage 28:		
<pre>/raffic: US 20/IA 12 on new EB lanes US 75 Ramps E & G closed to traffic US 75 Ramps A, B, B2, C, D and D2 open to traffic Glen Ellem open to traffic Buchanan (N) closed to traffic Grandy Drive open to traffic (right-in/right-out only Buchanan (S) open to traffic (right-in/right-out only Carrell Avenue closed to traffic</pre>		
Construction: a) Continue grade and pave new US 20 WB lanes b) Continue grade and pave Buchanan (N) d) Continue grade and surface Carroll Avenue		
Stage 3: Troffic: All traffic in normal lanes		
Construction: Construct new raised median from Sta. 427+85 to Sta.	44 0+1 8	
Stage 4: Traffic: Open to final traffic configuration		
Construction: Construction Complete		
÷		

109-23A 08-01-08

TRAFFIC CONTROL PLAN

Fraffic on US.20 and US 75 shall be maintained at all times.

Traffic control on this project shall be in accordance with the Standard Read Plans included in Tabulation 105-4. For additional information, refer to Part 6 of the Manual on Uniform Traffic Control Devices and the current Standard Specifications. The Contractor shall coordinate traffic control with other projects in the area as needed.

The Contractor shall be responsible for coordinating traffic control with Motor Vehicle Enforcement.

Refer to 1C-451 for placement or removal of Trusses. Limit closures to 20 minutes.

Access to Glen Ellen Road shall be maintained at all times.

Access to Buchanan (north) shall closed in Stage 2.

Grandy Ave & Buchanan (south) shall not be closed at the same time.

No left turns will be allowed at Grandy Ave, Buchanan (south) and Carroll Ave.

Refer to NHSX-020-1(179)--3H-97 Plans for additional staging and traffic control details.

GRADING PERMIT APPLICATION

WOODBURY CO 6 th FLC 620 D	ERMIT APPLICATION UNTY PLANNING & ZONING DOR COURT HOUSE OUGLAS STREET CCITY, IOWA 51102
Applicant's Information: Property Owner(s) Name: James A. Orr	
Mailing Address: 16704 SW Meinecke Rd	l, Sherwood, OR 97140
Phone No. 971-363-7100 E	
Grading Contractor's Information:	
Property Owner(s) name:JB Holland Cons	truction
Mailing Address: 2092 State Hwy 9, Deco	orah, IA 52101
Phone No. (563)382-2901 E	
Property and location Information:	
Property Address: NE corner of Buchanan	Ave & Hwy 20, Sioux City, IA
GIS Parcel Number: 894632300022	Ave & Hwy 20, Sioux City, IA Quarter: <u>SE of Sw</u> 32 Township 89 Concord
Purpose for Grading Permit Application: dis materials, crushing aggregate materials,	sturbance of earthen materials, import earthen
	parcel? Yes No X No. of Cubic Yards 0
	el? Yes X No No. of Cubic Yards 100,000yds
Anticipated Start Date of Grading: 3/1/2024	Anticipated End Date of Grading: 3/1/2025
Any Other Information. All land disturband	ces will be reverted back to agricultural and
all implementations and crushing activitie	
ROPERTY OWNER(S) SIGNATURE	Digitally signed by William F. Holland DN: C=US, E=bholland@jbhc.biz, O=JB Holland Holland Construction Inc, CN=William F. CONTRACTOR'S SIGN 'Holland, Date: 2024.01.26 15:22:34-06'00'
APPROVED:	DATE:
APPROVED: PLANNING AND ZONING DIRI	ECTOR
	ED AND THE PERMIT ISSUED, THIS PERMIT BECOMES ENCED WITHIN 120 DAYS. THE PERMIT EXPIRES TWELVE RENEWED IF GRADING IS TO CONTINUE.
Application Number: <u>458</u>	Deter 1-21-14
0.1	Date: Date: Parcel's Flood Zone: X Map Panel No:
	Expiration Date:
Approved:	Denied:

IOWA DNR NPDES PERMIT NO. 2



IOWA DEPARTMENT OF NATURAL RESOURCES

GOVERNOR KIM REYNOLDS LT. GOVERNOR ADAM GREGG

DIRECTOR KAYLA LYON

January 29, 2024

LYDIA GAUNITZ JB HOLLAND CONSTRUCTION 2092 STATE HIGHWAY 9 DECORAH, IA 52101

 Re: Authorization of a Storm Water Discharge Associated With Construction Activity Iowa Department of Natural Resources, NPDES General Permit No. 2
 DNR Authorization Number: IA - 43867 - 43465
 Facility Name and Location: HWY 20 2024 BORROW - CONSTRUCTION, SIOUX CITY, IA

This letter is to acknowledge that a complete Notice of Intent to be covered under Iowa's NPDES Storm Water General Permit No. 2 has been received. Please use the DNR Authorization Number provided above for any future correspondence on this project. By making this Notice of Intent with the DNR, you are committing to meet the terms and conditions in General Permit No. 2. If you do not have a copy of General Permit No. 2 please go to http://www.iowadnr.gov/Environmental-Protection/Water-Quality/NPDES-Storm-Water/Permits-Guidance-Forms or call (515)204-9234 and request that a copy be sent to you.

In accordance with the terms and conditions in General Permit No. 2, a pollution prevention plan was to have been developed before the Notice of Intent was submitted to the department. The plan is to be implemented at the start of construction and updated accordingly. The pollution prevention plan and other records are to be kept on-site where the storm water discharge occurs. Unless otherwise requested, you do not need to provide a copy to the DNR.

When the construction project has reached final stabilization as defined in the permit, you must submit a Notice of Discontinuation to the DNR (refer to the summary guidance document). Final stabilization is not achieved for residential and commercial developments until all houses and buildings have been constructed and ground surrounding them has been finally stabilized.

If you have questions, please call me at 515-217-0875 or email at david.schelling@dnr.iowa.gov.

Sincerely,

Dave Schelling NPDES Section

Enclosure: Permit Authorization Sheet

File No. CON 11 - 34 -- 43867 IDNR Field Office # 3

DEPARTMENT OF NATURAL RESOURCES / DES MOINES, IOWA 50319 / 515-725-8200 / FAX 515-725-8202

IOWA DEPARTMENT OF NATURAL RESOURCES



GOVERNOR KIM REYNOLDS LT. GOVERNOR ADAM GREGG

DIRECTOR KAYLA LYON

DEPARTMENT OF NATURAL RESOURCES NATIONAL POLLUTANT DISCHARGE ELIMINATION SYSTEM (NPDES) NOTICE OF GENERAL PERMIT COVERAGE UNDER GENERAL PERMIT NO. 2

STORM WATER DISCHARGE ASSOCIATED WITH CONSTRUCTION ACTIVITY

This notice of general permit coverage for a storm water discharge associated with construction activity is issued pursuant to the authority of section 402 (b) of the Clean Water Act (U.S.C. 1342(b)), Iowa Code 455B.174, and subrule 567--64.4(2), Iowa Administrative Code. A Notice of Intent has been filed with the Iowa Department of Natural Resources that this storm water discharge complies with the terms and conditions of NPDES General Permit No. 2. Authorization is hereby issued to discharge storm water associated with industrial activity as defined in Part VIII of the Iowa Department of Natural Resources NPDES General Permit No. 2 in accordance with the terms and conditions set forth in the permit.

Owner: LYDIA GAUNITZ 2092 STATE HIGHWAY 9 DECORAH IA 52101 (563)419-1331 Contact:

LYDIA GAUNITZ JB HOLLAND CONSTRUCTION 2092 STATE HIGHWAY 9 DECORAH IA 52101 (563)419-1331

Permit Coverage Issued To:

HWY 20 2024 BORROW - CONSTRUCTION HWY 20 & BUCHANAN AVE. N. SIOUX CITY, IA 51106 in SIOUX CITY, WOODBURY COUNTY located at

1/4 Section	Section	Township	Range
sw	32	89	46W

Coverage Provided Through:	3/1/2025
NPDES Permit Discharge Authorization Number:	43867 - 43465
Discharge Authorization Date:	3/1/2024
Acres Disturbed:	8.0

Project Description: STRIP TOPSOILS FROM SITE TO IMPORT 100,000 YARDS OF EARTHEN MATERIAL AND REGRADE FOR AGRICULTURAL USE AND REPLACE TOPSOIL.

DEPARTMENT OF NATURAL RESOURCES / DES MOINES, IOWA 50319 / 515-725-8200 / FAX 515-725-8202

PUBLIC NOTICE OF STORM WATER DISCHARGE

JB Holland Construction, Inc. plans to submit a Notice of Intent to the Iowa Department of Natural Resources to be covered under National Pollutant Discharge Elimination System (NPDES) General Permit No.2 "Storm Water Discharge Associated with Industrial Activity for Construction Activities."

The storm water discharge will be from construction activity of a borrow site for the Woodbury County Project, Hwy 20 Borrow to be located in ¼ SE of ¼ SW. Section: 32, Township: 89, Range:46 in Woodbury County, Iowa.

Storm water will be discharged from 1 point source and will be discharged to unnamed ditches to East Morningside creek.

Comments may be submitted to the Storm Water Discharge Coordinator, IOWA DEPARTMENT OF NATURAL RESOURCES, Environmental Protection Division, 502 East 9th Street, Des Moines, IA 50319-0034. The public may review the Notice of Intent from 8:00 a.m. to 4:30 p.m. Monday through Friday at the above address after it has been received by the Department.

STORM WATER POLLUTION PREVENTION PLAN (SWPPP)

OLLAND

J.B. Holland Construction Inc. Storm Water Pollution Prevention Plan Tuesday, January 9, 2024

Storm Water Pollution Prevention Plan

For Construction Activities At: 2024 Hwy 20 Borrow Parcel NE of Buchanan Ave. N & Hwy 20 Sioux City, 51106

SWPPP Prepared For:

JB Holland Construction 2191 US Hwy 52 Decorah, IA 52101 (563)382-2901 jbhc@jbholland.net

SWPPP Prepared By:

JB Holland Construction Lydia Gaunitz 2191 US Hwy 52 Decorah, IA 52101 (563)419-1331 <u>Igaunitz@jbhc.biz</u>

SWPPP Preparation Date:

Estimated Project Dates:

12-12-2023

J.B. Holland Construction Inc. Storm Water Pollution Prevention Plan Tuesday, January 9, 2024

Colland

Contents

- 1. Site Description
- 1.1. Nature of Construction Activities
- 1.2. Total area of Site
- 1.3. Runoff Coefficient
- 1.4. Site Map
- 1.5. Receiving Waters
- 2. Controls
- 2.1. Erosion & Sediment Controls
- 2.1.1. Stabilization Practices
- 2.1.2. Structural Practices
- 2.2. Storm Water Management
- 2.3. Other Controls
- 2.3.1. Waste Disposal
- 2.4. Approved State/Local Plans
- 3. Maintenance
- 4. Inspections
- 5. Non-Storm Water Discharges
- Addition Requirements for Storm Water Discharge from Activities Other than Construction, Including Dedicated Asphalt Plants and Dedicated Cement Plants
- 7. Contractors
- 8. Attachments

J.B. Holland Construction Inc. Storm Water Pollution Prevention Plan Tuesday, January 9, 2024

1. Site Description

OLLAND

- 1.1. The existing use of the parcel is agricultural use. In the fall of 2023, the field was row crop.
- 1.2. Construction activities on this site will be for the staging, crushing, and excess earthen materials for the DOT Project of Hwy 20 Bypass. Topsoil will be stripped and placed in stockpiles for later respread. A stabilized access will be made into the parcel from the South side. Crushing equipment will be utilized to re-use the current West bound lanes of Hwy 20 and stockpiled for later use as the subbase of the new Hwy 20 West bound lanes. All excess materials generated from the regrading of West bound lanes of Hwy 20 will be imported to this parcel totaling around 100,000yards. After Hwy 20 lanes are established all crushing equipment will be removed. Decompaction will take place and then topsoil will be re-spread over the 8 acres.
- 1.3. The estimated area of disturbance will be 7-8 acres of the 29 acre parcel
- 1.4. This parcel contains soils mainly of the silt to silty loam. Parcel contains; 1C3 (Ida silt loam, 5-9% slopes, severely eroded), 1E3(Ida silt loam, 14-20% slopes, severely eroded), and 12C(Napier silt loam, 5-9% slopes) After construction land will be flatter, allowing for less runoff. The rational coefficient will peak during construction and then go back to the same as before disturbance.
- 1.5. The site map will be in the attachments in the Attachments portion of this document.
- 1.6. The receiving waters are unnamed ditches to Ditch 1 to Lotts Creek

2. Controls

- 2.1. Stabilization Practices
- 2.1.1. Starting 3/1/24 operations will begin. Topsoil will be stripped, stockpiled in designated areas and temporary seeded; not to exceed 14 days after cease of activities.
- 2.1.2. Construction entrances and crushing areas will be stabilized using recycled asphalt
- 2.1.3. Ending date of 11/1/2024, topsoil piles will be re-spread and temporary seeding will be placed as this will return to agricultural use in the Spring of 2025
- 2.1.4. See attachment for tables of acceptable seeding
- 2.2. Structural Practices
- 2.2.1. The area of disturbance will not exceed 10 acres therefor no sediment basins will be on site
- 2.2.2. Perimeter silt fence will be placed prior to land disturbances

C OLLAND

2.2.3.

J.B. Holland Construction Inc. Storm Water Pollution Prevention Plan Tuesday, January 9, 2024 Silt fence strips will be utilized to slow drainage to the culvert outside the borrow. Straw

waddles/inlet protection will be used at this culvert.

- 2.2.4. Areas around topsoil stockpile will be left as a vegetative strip to slow and filter flows.
- 2.2.5. See attachments for acceptable BMPs
- 2.3. Storm Water Management
- 2.3.1. See attachments for the map of BMPs utilized on site and the potential pollutant sources chart
- 2.3.2. A weekly SWPPP will be conducted and whenever rainfall occurs in accordance to Iowa DNR NPDES
- 2.4. Other Controls
- 2.4.1. Construction waste expected are: rebar, concrete, and asphalt. Concrete and asphalt will be reused as the rock base for the Hwy 20 west bound lanes. Rebar will be placed in metal receptacles provide onsite.
- 2.4.2. Off-site tracking will be minimized by stabilized entrances. All construction equipment will be utilizing the closed West Bound lanes of Hwy 20 and shall not impede on public traffic roads.
- 2.4.3. All state and local waste disposals will be followed. Off-site receptacles for trash will be utilized.
- 2.4.4. All hazardous wastes will be contained and properly stored. Secondary containments and other means to prevent accidental spills, leaks, or other discharges will be implemented
- 2.4.5. See attachments for a copy of all State/Local documents for storm water discharge, and site permits.

3. Maintenance

- 3.1. All operations will protect and maintain the durability of all BMPs whenever feasible. When BMP structures are compromised, prompt resolutions will be made and fixed.
- 3.2. Build-up of sediment will be removed from silt fences before it has reached one-half the height of the fence.
- 4. Inspections
- 4.1. All inspections will be made within 7 calendar days and any time after a significant weather event.

COLLAND

J.B. Holland Construction Inc. Storm Water Pollution Prevention Plan Tuesday, January 9, 2024

- 4.2. Silt fence will be inspected for depth of sediment, tears, and stretching. Fences that have caked sediment in the fibers will be replaced with new fencing. Posts will be inspected for securement and proper placement of ties.
- 4.3. Temporary and permanent seeding will be inspected for bare spots and weeds.
- 4.4. Access/Egress routes will be inspected for track out.
- 4.5. Equipment on site will be inspected for sources of pollution
- 4.6. Copies of the inspections will be maintained in JB Holland's e-file system.

5. Non-Storm Water Discharges

- 5.1. External equipment washing may be permitted
- 5.2. No engine degreasing in allowed
- 5.3. Discharges from fire-fighting activities; fire hydrant flushing
- 6. Additional Requirements for Storm Water Discharge
- 6.1. All temporary aggregate crushing operations will be maintained and controlled within the site.
- 6.2. Misters are to be used on crushing equipment to mitigate dust but no washing of the crushed aggregate will take place on site.
- 7. Contractors Agreement
- 7.1. See Attachments
- 8. Attachments
- 8.1. Map of site
- 8.2. Map of BMP's
- 8.3. Seeding windows/charts
- 8.4. Inspection Report form
- 8.5. Contractors Agreement







.

Stockpile Silt Fence

- Crushing Area Earthen Berm
- Straw Waddles- Inlet/Outlet Protection
- Perimeter Silt Fence

J.B. Holland Construction Inc. Storm Water Pollution Prevention Plan Tuesday, January 9, 2024

Table 9010.01: Domestic Grasses

Common Name	Scientific Name	Purity (%)	Germination (%)
Bluegrass, Kentucky	Poa pratensis	85	80
Brome, smooth-LINCOLN	Bromus inermis	90	85
Fescue, creeping, red	Festuca rubra	98	85
Fescue, tall, FAWN	Festuca arundinacea-FAWN	98	85
Orchardgrass	Dactylis glomerata	90	90
Red top	Agrostis alba	92	85
Ryegrass, perennial	Lolium perenne	95	90
Wildrye, Canada	Elymus Canadensis	95	85
Wildrye, Russian	Psathyrostachys junceus	95	85

Table 9010.02: Legumes

Common Name	Scientific Name	Purity (%)	Germination (%)
Alfalfa, RANGER/VERNAL	Medicago sativa	99	90*
Alfalfa, travois	Medicoa spp.	99	90*
Clover, Alsike	Trifolium hybridum	99	90*
Clover, red, medium	Trifolium pratense	99	90*
Clover, white	Trifolium repens	98	90*
Hairy vetch	Vicia villosa	96	85*
Lespedeza, Korean	Lespedeza stipulacea	98	80*

* Includes hard seed.

COLLAND

Table 9010.03: Stabilizing Crop

Common Name	Scientific Name	Purity (%)	Germination (%)
Oats	Avena sativa	97	90
Rye	Secale cereale 97		90
Sudangrass, PIPER	Sorghum vulgare var. sudanese	98	85

J.B. Holland Construction Inc. Storm Water Pollution Prevention Plan Tuesday, January 9, 2024

COLLAND

.

Table 9010.04: Native Grasses

Common Name	Scientific Name
Big bluestem*	Andropogon gerardii
Blue grama	Bouteloua gracilis
Blue-joint grass	Calamagrostis Canadensis
Bottlebrush sedge	Carex hystericina
Buffalograss*	Buchloe dactyloides
Common rush	Juncus effusus
Fowl bluegrass	Poa palustris
Fowl manna grass	Glyceria striata
Fox sedge	Carex vulpinoidea
Green bulrush	Scirpus atrovirens
Hairy wood chess	Bromus purgans
Indiangrass*	Sorghastrum nutans
Intermediate wheatgrass	Agropyron intermedium
Little bluestem*	Andropogon scoparius
Prairie dropseed	Sporobolus heterolepis
Reed manna grass	Glyceria grandis
Rice cutgrass	Leersia oryzoides
Rye grass, annual	Lolium italicum
Sand bluestem*	Andropogon gerardii, var. paucipilus
Sand dropseed	Sporobolus cryptandrus
Sand lovegrass	Eragrostis trichodes
Sideoats grama*	Bouteloua curtipendula
Slender wheatgrass	Agropyron trachycaulum, var. unilaterale
Spike rush	Eleocharis palustris
Softstem bulrush	Schoenoplectus tabernaemontani
Switchgrass*	Panicum virgatum
Tussock sedge	Carex stricta
Virginia wild-rye	Elymus virginicus
Weeping lovegrass	Eragrostis curvula
Western wheatgrass*	Agropyron smithii
Wool grass	Scirpus cyperinus

OLLAND

.

J.B. Holland Construction Inc. Storm Water Pollution Prevention Plan Tuesday, January 9, 2024

Table 9010.05: Forbs

Common Name	Scientific Name
Black-eyed Susan	Rudbeckia hirta
Blue-flag iris	Iris virginica-shrevii
Boneset	Eupatorium perfoliatum
Canadian anemone	Anemone canadensis
Common mountainmint	Pycnanthemum virginianum
Common rush	Juncus effusus
Fowl manna grass	Glyceria striata
Golden Alexanders	Zizia aurea
Great blue lobelia	Lobelia siphilitica
Grey-headed coneflower	Ratibida pinnata
Heath aster	Symphyotrichum ericoides
Ironweed	Veronia faxciculate
Joe-pye weed	Eupatorium maculatum
Meadow blazingstar	Liatris ligulistylis
Milkweed, butterfly	Asclepias tuberosa
Milkweed, swamp	Asclepias incarnata
New England aster	Symphyotrichum novae-angliae
Ohio spiderwort	Tradescantia ohiensis
Oxeye sunflower	Heliopsis helianthoides
Pale purple coneflower	Echinacea pallida
Partridge pea	Chamaecrista fasciculate
Prairie blazing star	Liatris pycnostachya
Purple prairie clover	Dalea purpurea
Rattlesnake master	Eryngium yuccifolium
Reed manna grass	Glyceria grandis
Rice cutgrass	Leersia oryzoides
Showy goldenrod	Solidago speciosa
Showy tic-trefoil	Desmodium canadense
Stiff goldenrod	Solidago rigida
Swamp aster	Aster puniceus
White wild indigo	Baptisia alba
Wild bergamot	Monarda fistulosa

J.B. Holland Construction Inc. Storm Water Pollution Prevention Plan Tuesday, January 9, 2024

SEED MIXTURES AND SEEDING DATES

OLLAND

See the contract documents for the specified seed mixture. If a mixture is not specified, use the following. The Contractor may submit a modification of the mixture for the Engineer's consideration.

Type 1 (Permanent Lawn Mixture):

Used for residential and commercial turf site, fertilized, and typically mowed. Use between March 1 and May 31 and between August 10 and September 30.

Table 9010.06: Type 1 Seed Mixture¹

Common Name	Application Rate lb/acre
Creeping red fescue	25
Turf-type perennial ryegrass ²	20
Turf-type perennial ryegrass ²	20
Kentucky bluegrass cultivar ³	65
Kentucky bluegrass cultivar ³	65
Kentucky bluegrass cultivar ³	65

¹ A commercial mixture may be used if it contains a high percentage of similar

bluegrasses; it may or may not contain creeping red fescue.
 ² Choose two different cultivars of turf-type perennial ryegrass, at 20 lbs/acre each.

³ Choose three different cultivars of Kentucky bluegrass, at 65 lbs/acre each.

Type 2 (Permanent Cool Season Mixture for Slopes and Ditches):

Not typically mowed. Reaches a maximum height of 2 to 3 feet, low fertility requirements, grows in the spring and fall, and can go dormant in the summer. Use between March 1 and May 31 and between August 10 and September 30.

Table 9010.07: Type 2 Seed Mixture

Common Name	Application Rate lb/acre
Tall fescue ¹	100
Kentucky bluegrass	20
Ryegrass, perennial ²	75

¹ Use endophyte free cultivars including Fawn, K-31, or a combination.

² Use cultivars including Linn, Amazon, Noriea, or Nui, or a combination.

Type 3 (Permanent Warm-Season Slope and Ditch Mixture):

Not typically mowed. Reaches a height of 5 to 6 feet, stays green throughout summer, and responds well to being burned in spring; no fertilizer. Use between March 1 and June 30.

Table 9010.08: Type 3 S	Seed Mixture
-------------------------	--------------

Common Name	Application Rate lb/acre
Big bluestem*	3 PLS
Grain rye	40
Indiangrass*	4 PLS
Little bluestem*	3 PLS
Oats	16
Sideoats grama*	5 PLS
Switchgrass*	1 PLS

Furnish seed certified as Source Identified Class (Yellow Tag) Source G0-Iowa.

COLLAND

J.B. Holland Construction Inc. Storm Water Pollution Prevention Plan Tuesday, January 9, 2024

Type 4 (Urban Temporary Erosion Control Mixture):

Short lived (6 to 8 months) mix for erosion control.

Table 9010.09: Type 4 Seed Mixture

Application Rate lb/acre
40
65
50
95
40
65

* Engineer may delete for previously established urban areas.

Type 5 (Rural Temporary Erosion Control Mixture):

Short lived mix for erosion control.

Table 9010.10: Type 5 Seed Mixture

Common Name	Application lb/acre
March 1 - October 31	
Canada wildrye	5 PLS/acre
Grain rye	50
Oats	50
November 1 - February 28 (or 29)	
Canada wildrye	7 PLS/acre
Grain rye	62
Oats	62

Seed does not need to be certified Source Identified Class (Yellow Tag).

Type 6 (Salt-resistant Mixture):

Use for grass medians and areas immediately back of curb on streets subject to regular salt applications for winter de-icing. Apply between March 1 and May 31 and between August 10 and September 30.

Common Name	Application Rate Ib/acre	Purity (%)	Germination (%)
Blue chip Kentucky bluegrass	37.5	90	85
Fults alkali grass	75	98	85
Hard fescue	50	95	85
Nublue Kentucky bluegrass	37.5	90	85
Sheeps fescue	50	90	85

Table 9010.11: Type 6 Seed Mixture

Colland

J.B. Holland Construction Inc. Storm Water Pollution Prevention Plan Tuesday, January 9, 2024

Wetland Seeding:

Between April 1 and June 30, use the following seed mixture for wetland grass seeding areas.

Table Julia. Wetland Glass Seed Wikture	Table 9010.12:	Wetland	Grass	Seed	Mixture
---	----------------	---------	-------	------	---------

Common Name	Scientific Name	PLS** (per ac)
Arrowhead	Sagittaria latifolia	4 oz
Big bluestem*	Andropogon gerardii	1 lb
Bluejoint grass	Calamagrostis	1 oz
Blue vervain	Verbena Hastata	1 oz
Boneset	Eupatorium perfoliatum	1 oz
Broom sedge	Carex scoparia	2 oz
Dark green bulrush*	Scirpus atrovirens	1 oz
Fox sedge*	Carex vulpinoidea	4 oz
New England aster*	Symphyotrichum novae-angliae	2 oz
Nodding bur marigold	Bidens cernua	8 oz
Porcupine sedge	Carex hystericina	8 oz
Prairie cordgrass	Spartina pectinata	1 lb
Rice cutgrass	Leersia oryzoides	4 oz
Sneezeweed	Helenium autumnale	2 oz
Softstem bulrush	Schoenoplectus tabernaemontani	8 oz
Spike rush	Eleocharis palustris	4 oz
Swamp milkweed*	Asclepias incarnata	1 lb
Switchgrass*	Panicum virgatum	8 oz
Tussock sedge	Carex stricta	2 oz
Virginia wild-rye*	Elymus virginicus	5 lbs
Water plantain	Alisma plantago-aquatica	4 oz

* Furnish seed certified as Source Identified Class (Yellow Tag) Source G0-lowa.
 ** Seeding rates for wetland grasses are given as PLS. Either the germination test or Tetrazolium (TZ) test is acceptable to determine PLS for native species.

J.B. Holland Construction Inc. Storm Water Pollution Prevention Plan Tuesday, January 9, 2024

Colland

Native Grass and Forbs (Wildflower) Seeding: Between April 1 and June 30, use the following seed mixture for areas designated for native grass and wildflower seeding.

Table 9010.13:	Native Grass and	Forbs (Wildflower)	Seeding Mixture
----------------	------------------	--------------------	-----------------

Common Name Scientific Name		Application Rate**
GRASSES		lb/acre
Big bluestem*	Andropogon gerardii	1.0
Canada wild rye	Elymus Canadensis	1.5
Indiangrass*	Sorghastrum nutans	1.0
Little bluestem*	Schizachyrium scorparium	2.0
Sideoats grama*	Boutelouea curtipendula	2.5
Switchgrass*	Panicum virgatum	0.5
FORBS (WILDFLOWERS)		oz/acre
Black-eyed Susan	Rudbeckia hirta	3.0
Butterfly milkweed	Asclepias tuberosa	4.0
Canadian anemone	Anemone canadensis	0.5
Common mountainmint	Pycnanthemum virginianum	0.25
Golden Alexanders	Zizia aurea	8.0
Grey-headed coneflower	Ratibida pinnata	2.75
Heath aster	Symphyotrichum ericoides	0.25
Ironweed	Veronia faxciculate	3.0
New England aster	Symphyotrichum novae-angliae	1.25
Ohio spiderwort	Tradescantia ohiensis	7.0
Oxeye sunflower	Heliopsis helianthoides	12.0
Pale purple coneflower	Echinacea pallida	15.0
Partridge pea	Chamaecrista fasciculate	32.0
Prairie blazing star	Liatris pycnostachya	4.5
Purple prairie clover	Dalea purpurea	2.5
Rattlesnake master	Eryngium yuccifolium	1.75
Showy goldenrod	Solidago speciosa	0.50
Stiff goldenrod	Solidago rigida	1.0
Swamp milkweed	Asclepias incarnata	4.0
White wild indigo	Baptisia alba	2.0
Wild bergamot	Monarda fistulosa	1.25
NURSE CROP		Ib/acre
Oats (spring seeding - April 1	to June 30)	32
Winter wheat (dormant/frost s	seeding - November 1 to March 31)	25

* Furnish seed certified as Source Identified Class (Yellow Tag) Source G0-Iowa.
 ** Seeding rates for native grass and forb species are given as PLS. Either the germination test or Tetrazolium (TZ) test is acceptable to determine PLS for native species.



2092 State Hwy 9, Decorah, IA 52101 PH (563)382-2901, FX (563)382-2902 <u>www.jbholland.net</u>

Stormwater Pollution Prevention Plan (SW	VPPP) Site II	nspection Rep	oort (Star	ndard Fo	rm)		
Project Site:	Date/Time:					Type of Inspection:	Construction Stage:
Project Owner:	Weather:				7	Weekly Insp.	Pre-Grading
Prime Contrator: JB Holland Construction Inc.	Phone:	563-382-2901				Storm Event Insp.	Ongoing Grading
Primary Contract:	Phone:	563-382-2901				Random Insp.	Utilities/Underground
						Complaint Insp.	Paving
NPDES Permit#:	Local Permit#:					Return Compliance	Building Const.
					Photos:	Yes or No	Final Stabilization
	1						Site Closing
Inspector Name/ Signature/ Date:			al charge and		Constant of the		— Other
Stormwater Polution Prevention Pla	ns:	Yes	No	N/A	No	te any problems that are Identified and	actions taken/ to be taken
Plans located on site and current with work					1		
Site Controls up to date with work performance							
SWPPP undated to reflect project changes				7			
Project schedule is being followed					_		
Site inspection documention available & current			7				
Objective I Keep any sediment on s	ite						
Controls at all downslope & site perimeters							
Soil stockpiles @ appropriate locations and stable					-		
Discharge points controlled and free of pollution					-		
Are areas at or near 14 days stabilized					-		
Site traffic routes spec. with parking limited					-		
All sediment being kept from public road tracking Objective II Non-Stormwater Conce	rns						
Are any just control measures being used	1115	A REPRESENTATION OF THE					
Concrete washout being used and maintained					•		
Are material and site features in approved areas							
Are cleanout, storage, and maint. Areas clean				<u> </u>	-		
Objective III In Site Summary		2312543.284					
Are all site BMP's in place and functioning?			7				
Any features that are no longer needed removed?			7				
Is the site properly stabilized & in compliance at this time?			7				
Erosion & Sediment Controls		YES	NO	N/A		Notes:	
Stabilized construction entrance							
Silt fence properly installed and maintained					-		
Silt fence adequate for drainage load			1				
Compost sock							
Inlet Protection Filters Wattles					•		
Diversion structure					-11		
Check dam							
Sediment trap							
Sediment basin							
Temporary seeding					•00		
Mulching		7	7	7	-1		
Permanent seeding							
Surface roughening							
Sodding					-1		
Temporary Slope drain					•0		
Rolled Erosion Control Blankets							
Turf Reinforcement Matting							
Georidge / Bale Checks Compost blankets					-		
Compost filter berm							
Triangular silt dike			-				
Vegetative filter strips					• 0		
Level Spreader					-11		
Outlet Protection		7	7	7	-		
Dust control		7					
Flocculants							
Flow transition mats / Scour Stop							
Grass Channel							
Other flow channel protection					ĩ		
laser the second of the laser							
Inspection comments & site observations:							

Stormwater Pollution Prevention Plan (SWPPP) 2024 Highway 20 Borrow- Sioux City

Subcontractor Certifications/Agreements

SUBCONTRACTOR CERTIFICATION STORMWATER POLLUTION PREVENTION PLAN

Project Number: _____

Project Title: _____ 2024 Hwy 20 Borrow

As a subcontractor, you are required to comply with the Stormwater Pollution Prevention Plan (SWPPP) for any work that you perform on-site. Any person or group who violates any condition of the SWPPP may be subject to substantial penalties or loss of contract. You are encouraged to advise each of your employees working on this project of the requirements of the SWPPP. A copy of the SWPPP is available for your review at the office trailer.

Each subcontractor engaged in activities at the construction site that could impact stormwater must be identified and sign the following certification statement:

I certify under the penalty of law that I have read and understand the terms and conditions of the SWPPP for the above designated project and agree to follow the practices described in the SWPPP.

This certification is hereby signed in reference to the above named project:

Company: _____

Address: ____

Type of construction service to be provided: ______

Signature:

Title:

Date:



Federal Emergency Management Agency

Washington, D.C. 20472

January 17, 2024

CERTIFIED MAIL RETURN RECEIPT REQUESTED

IN REPLY REFER TO: 19P

The Honorable Matthew Ung Chairperson, Woodbury County Board of Supervisors 620 Douglas Street, Room 104 Sioux City, Iowa 51101 Community Name: Woodbury County, Iowa (Unincorporated Areas) Community No.: 190536 Map Panels Affected: See FIRM Index

Dear Chairperson Ung:

This is to notify you of the final flood hazard determination for Woodbury County, Iowa and Incorporated Areas, in compliance with Title 44, Chapter I, Part 67, Section 67.11, Code of Federal Regulations (CFR). This section requires that notice of final flood hazards shall be sent to the Chief Executive Officer of the community, all individual appellants, and the State Coordinating Agency, and shall be published in the *Federal Register*.

The statutory 90-day appeal periods that were initiated for your community when the Department of Homeland Security's Federal Emergency Management Agency (FEMA) published a notice of proposed flood hazard determinations for your community in the local newspaper have elapsed. FEMA did not receive any appeals of the proposed flood hazard determinations or submittals regarding the Revised Preliminary Flood Insurance Study (FIS) report and Flood Insurance Rate Map (FIRM) during that time.

Accordingly, the flood hazard determinations for your community are considered final. The final notice for flood hazard determinations will be published in the *Federal Register* as soon as possible. The FIS report and FIRM for your community will become effective on July 17, 2024. Before the effective date, we will send your community final printed copies of the FIS report and FIRM. For insurance purposes, the community number and new suffix code for the panels being revised are indicated on the FIRM and must be used for all new policies and renewals.

Because the FIS report for your community has been completed, certain additional requirements must be met under Section 1361 of the National Flood Insurance Act of 1968, as amended, within 6 months from the date of this letter.

It must be emphasized that all the standards specified in 44 CFR Part 60.3(d) of the National Flood Insurance Program (NFIP) regulations must be enacted in a legally enforceable document. This includes adoption of the current effective FIS report and FIRM to which the regulations apply and other modifications made by this map revision. Some of the standards should already

have been enacted by your community in order to establish initial eligibility in the NFIP. Your community can meet any additional requirements by taking one of the following actions in this Paragraph of the NFIP regulations:

- 1. Amending existing regulations to incorporate any additional requirements of 44 CFR Part 60.3(d);
- 2. Adopting all the standards of 44 CFR Part 60.3(d) into one new, comprehensive set of regulations; or
- 3. Showing evidence that regulations have previously been adopted that meet or exceed the minimum requirements of 44 CFR Part 60.3(d).

Also, prior to the effective date, your community is required, as a condition of continued eligibility in the NFIP, to adopt or show evidence of adoption of the floodplain management regulations that meet the standards of 44 CFR Part 60.3(d) of the NFIP regulations by the effective date of the FIRM. These standards are the minimum requirements and do not supersede any State or local requirements of a more stringent nature.

Many states and communities have adopted building codes based on the International Codes (I-Codes); the model I-Codes (2009 and more recent editions) contain flood provisions that either meet or exceed the minimum requirements of the NFIP for buildings and structures. The model codes also contain provisions, currently found in an appendix to the International Building Code, that apply to other types of development and NFIP requirements. In these cases, communities should request review by the NFIP State Coordinator to ensure that local floodplain management regulations are coordinated (not duplicative or inconsistent) with the State or Local building code. FEMA's resource, *Reducing Flood Losses through the International Code: Coordinating Building Codes and Floodplain Management Regulations, 5th Edition (2019)*, provides some guidance on this subject and is available at https://www.fema.gov/emergency-managers/risk-management/building-codes/flood.

Communities that fail to enact the necessary floodplain management regulations will be suspended from participation in the NFIP and subject to the prohibitions contained in Section 202(a) of the Flood Disaster Protection Act of 1973 (Public Law 93-234) as amended, and 44 CFR Part 59.24.

To assist your community in maintaining the FIRM, we have enclosed a Summary of Map Actions (SOMA) to document previous Letters of Map Change (LOMC) actions (i.e., Letters of Map Amendment, Letters of Map Revision) that will be affected when the revised FIRM panels referenced above become effective. If no LOMCs were issued previously for your community, you are receiving a SOMA for informational purposes only.

Once the FIS report and FIRM are printed and distributed, the digital files containing the flood hazard data for the entire county can be provided for use in a computer mapping system. These files can be used in conjunction with other thematic data for floodplain management purposes,

insurance requirements, and many other planning applications. Copies of the digital files of the FIRM panels may be obtained by calling our FEMA Mapping and Insurance eXchange (FMIX), toll free, at (877) 336-2627 (877-FEMA MAP) or by visiting the Map Service Center at https://www.msc.fema.gov. In addition, your community may be eligible for additional credits under our Community Rating System if you implement your activities using digital mapping files.

For assistance with your floodplain management ordinance or enacting the floodplain management regulations, please contact Jason Conn, NFIP State Coordinator for Iowa by telephone at (515) 725-8333. If you should require any additional information, we suggest that you contact the Director, Mitigation Division of FEMA, Region 7 at (816) 808-3664 for assistance. If you have any questions concerning mapping issues in general or the enclosed SOMA, please call our FMIX at the telephone number shown above. Additional information and resources you may find helpful regarding the NFIP and floodplain management can be found on our website at https://www.fema.gov/flood-maps. Copies of these documents may also be obtained by calling our FMIX.

Sincerely,

Luis V. Rodriguez, P.E. Director, Engineering and Modeling Division Risk Management Directorate | Resilience

Enclosure: Final SOMA

cc: Community Map Repository Dan Priestley, Zoning Coordinator, Woodbury County

Community: WOODBURY COUNTY

Community No: 190536

To assist your community in maintaining the Flood Insurance Rate Map (FIRM), we have summarized below the effects of the enclosed revised FIRM panels(s) on previously issued Letter of Map Change (LOMC) actions (i.e., Letters of Map Revision (LOMRs), Letter of Map Revision based on Fill (LOMR-Fs), and Letters of Map Amendment (LOMAs)) that will be affected when the revised FIRM becomes effective on July 17, 2024.

1. LOMCs Incorporated

The modifications effected by the LOMCs listed below will be reflected on the revised FIRM. In addition, these LOMCs will remain in effect until the revised FIRM becomes effective.

LOMC	Case No.	Date Issued	Project Identifier	Original Panel	Current Panel
			NO CASES RECORDED		

2. LOMCs Not Incorporated

The modifications effected by the LOMCs listed below will not be reflected on the revised FIRM panels or will not be reflected on the revised FIRM panels because of scale limitations or because the LOMC issued had determined that the lot(s) or structure(s) involved were outside the Special Flood Hazard Area, as shown on the FIRM. These LOMCs will remain in effect until the revised FIRM becomes effective. These LOMCs will be revalidated free of charge 1 day after the revised FIRM becomes effective through a single revalidation letter that reaffirms the validity of the previous LOMCs.

Community: WOODBURY COUNTY

1

LOMC	Case No.	Date Issued	Project Identifier	Original Panel	Current Panel
LOMA	12-07-0937A	12/29/2011	LOT 4, GALLAND'S LAKEVIEW 4 LAKEVIEW LANE	19193C0400D	19193C0390E
LOMA	12-07-0944A	02/07/2012	1691 250TH STREET	19193C0400D	19193C0385E
LOMA	12-07-1403A	02/09/2012	2816 DELAWARE AVENUE	19193C0425D	19193C0425E
LOMA	12-07-0946A	02/28/2012	PART OF W1/2 SW1/4 SECTION 26-87-47 1629 270TH STREET	19193C0400D	19193C0385E
LOMA	12-07-1374A	02/28/2012	SEC, 23, T87N, R47W, OF THE 5TH P.M 2586 CARROLL AVENUE	19193C0400D	19193C0385E
LOMA	12-07-1615A	03/06/2012	1419 230TH STREET	19193C0400D	19193C0380E
LOMA	12-07-1376A	04/17/2012	SEC: 33, T87N, R47W, WEST OF THE 5TH P.M 120 LAKEVIEW LANE	19193C0400D	19193C0390E
LOMA	12-07-2297A	05/24/2012	SECTION 33, T88N, R47W 1420 210TH STREET	19193C0214D	19193C0214E
LOMA	12-07-2059A	06/05/2012	LOT 2, SHADELAND COUNTRY ESTATES 7384 OLD LAKEPORT ROAD	19193C0214D	19193C0214E
LOMA	12-07-2367A	06/05/2012	SECTION 14, T87N, R47W 1712 240TH STREET	19193C0400D	19193C0385E
LOMA	12-07-2711A	07/24/2012	SECTION 13, T87N, R47W, 5TH PM 2435 CHARLES AVENUE	19193C0400D	19193C0385E
LOMA	12-07-3097A	09/04/2012	SECTION 21, T87N, R47W, 5TH PM 2570 BARNETT AVENUE	19193C0400D	19193C0380E
LOMA	13-07-0207A	12/21/2012	SECTION 29, T87N, R46W 2630, 2634, 2678 DALLAS AVENUE	19193C0425D	19193C0425E
LOMA	13-07-0642A	01/10/2013	LOT 4, SECTION 33, T88N, R47W 1436 210TH STREET	19193C0214D	19193C0214E
LOMA	13-07-0337A	02/12/2013	SHADELAND COUNTRY ESTATES, LOT 9 1383 220TH STREET	19193C0214D	19193C0214E
LOMA	13-07-1445A	05/30/2013	SECTION 4, T88N, R47W 6012 GARRETSON AVENUE	19193C0202D	19193C0202E
LOMA	13-07-1510A	05/30/2013	SECTION 26-87-47 1629 270TH STREET	19193C0400D	19193C0385E

Community: WOODBURY COUNTY

LOMC	Case No.	Date Issued	Project Identifier	Original Panel	Current Panel
LOMA	13-07-2015A	07/30/2013	RUSTIN ADDITION SUBDIVISION, LOT 7 1613 EASTLAND AVENUE	19193C0227D	19193C0227E
LOMR-F	13-07-2017A	08/01/2013	SECTION 32, T86N, R46W 3349 DELAWARE AVENUE	19193C0575D	19193C0575E
LOMA	13-07-2070A	08/01/2013	HINKEL ADDITION, LOT 1 1459 210TH STREET	19193C0214D	19193C0214E
LOMA	14-07-0044A	10/08/2013	HINKEL ADDITION, LOT 3 1483 210th Court	19193C0214D	19193C0214E
LOMA	14-07-0747A	02/25/2014	FOX VIEW 1ST ADDITION, LOT 6 2168 BUCHANAN AVENUE	19193C0225D	19193C0225E
LOMA	14-07-1401A	05/13/2014	SECTION 33, T89N, R46W 7462 CORRECTION VILLE ROAD	19193C0225D	19193C0225E
LOMA	14-07-1681A	06/05/2014	BLOCK 29-87-46 - 2634 Dallas Avenue	19193C0425D	19193C0425E
LOMA	14-07-1726A	06/19/2014	SECTION 4, T88N, R46E 1609 EASTLAND AVENUE	19193C0227D	19193C0227E
LOMA	14-07-1728A	07/10/2014	SECTION 33, T88N, R47W 1444 210TH STREET	19193C0214D	19193C0214E
LOMA	14-07-2074A	08/14/2014	SECTION 8, T86N, R45W 2979 GRUNDY AVENUE	19193C0450D	19193C0450E
LOMA	14-07-2521A	09/16/2014	FOX VIEW 1ST ADDITION, LOT 2 2150 BUCHANAN AVENUE	19193C0225D	19193C0225E
LOMA	14-07-2666A	09/30/2014	BLUFF VIEW FIRST SUBDIVISION, BLOCK 1, LOT 4 2131 BUCHANAN AVENUE	19193C0225D	19193C0225E
LOMA	15-07-0154A	12/01/2014	SECTION 35, T89N, R46W 1821 HIGHWAY 20	19193C0230D	19193C0230E
LOMA	15-07-0112A	01/20/2015	LOT 3, SHADELAND COUNTRY ESTATES 7390 OLD LAKEPORT ROAD	19193C0214D	19193C0214E
LOMA	15-07-0550A	01/29/2015	FOX VIEW FIRST ADDITION, LOT 4 2160 BUCHANAN AVENUE	19193C0225D	19193C0225E
LOMA	15-07-0851A	03/19/2015	PORTION OF SECTION 3, T86N & T87N, R46W 2836 EASTLAND AVENUE	19193C0425D	19193C0425E
LOMA	15-07-0531A	04/02/2015	A PORTION OF SECTION 33, T86N, R47W, 5TH P.M 1482 210TH STREET	19193C0214D	19193C0214E

Community: WOODBURY COUNTY

LOMC	Case No.	Date Issued	Project Identifier	Original Panel	Current Panel
LOMA	15-07-1129A	04/24/2015	PAYNE & SARGISSONS ADDITION, LOTS 18, 19 & 20 17 LUTON TRAIL	19193C0425D	19193C0425E
LOMA	15-07-1347A	05/29/2015	SECTION 5, T86N, R47W, 5TH P.M, 1637 270TH STREET	19193C0400D	19193C0390E
LOMR-F	15-07-1298A	06/15/2015	SECTION 26, T86N, R46W, 5TH P.M., 3281 FAYETTE AVENUE	19193C0575D	19193C0575E
LOMA	15-07-1745A	07/24/2015	SECTION 34, T88N, R47W, 5TH PM 2174 BUCHANAN AVENUE	19193C0225D	19193C0225E
LOMA	15-07-1748A	07/24/2015	SECTION 17, T86N, R46W, 5TH P.M 1991 310TH STREET	19193C0425D	19193C0425E
LOMA	15-07-2263A	10/16/2015	FOREMAN ADDITION TO WOODBURY COUNTY, LOT TWO 2163 BUCHANAN AVENUE	19193C0225D	19193C0225E
LOMA	15-07-2262A	11/04/2015	HALL'S BEACH SUBDIVISION, LOTS 11-14 & DRIVEWAY LOT 101 HALLS BEACH PATH	19193C0400D	19193C0390E
LOMA	16-07-0160A	11/25/2015	FOX VIEW 1ST ADDITION, LOT 5 2164 BUCHANAN AVENUE	19193C0225D	19193C0225E
LOMA	16-07-0004A	12/02/2015	GALLAND'S LAKEVIEW SUBDIVISION, LOT 5 5 LAKEVIEW LANE	19193C0400D	19193C0390E
LOMA	16-07-0594A	01/26/2016	Lot 1-29, Block 44, Morningside Addition, Second Filing Subdivision - 6500 6th Avenue	19193C0204D	19193C0204E
LOMA	16-07-0552A	02/03/2016	SECTION 27, T89N, R42W 1490 MICHIGAN AVENUE	19193C0306D	19193C0306E
LOMA	16-07-0324A	03/02/2016	HALL'S BEACH, LOTS 9 & 10 105 HALLS BEACH PATH	19193C0400D	19193C0390E
LOMA	16-07-0707A	03/03/2016	SECTION 28, T86, R45W 3225 HUMBOLTAVENUE	19193C0577D	19193C0577E
LOMA	16-07-1239A	06/03/2016	SECTION 20, T87N, R47W 2593 BARKER AVENUE	19193C0400D	19193C0380E
LOMA	16-07-1248A	06/03/2016	SHADELAND COUNTRY ESTATES, LOT 4 1359 220TH STREET	19193C0214D	19193C0214E
LOMA	16-07-1249A	06/03/2016	SHADELAND COUNTRY ESTATES, LOT 8 1379 220TH STREET	19193C0214D	19193C0214E
LOMA	16-07-1250A	06/03/2016	SHADELAND COUNTRY ESTATES, LOT 5 1361 220TH STREET	19193C0214D	19193C0214E

Community: WOODBURY COUNTY

LOMC	Case No.	Date Issued	Project Identifier	Original Panel	Current Panel
LOMA	16-07-1247A	07/06/2016	SHADELAND COUNTRY ESTATES, LOT 7 1371 220TH STREET	19193C0214D	19193C0214E
LOMA	16-07-1828A	08/18/2016	SECTION 9, T87N, R47W 1456 230TH STREET	19193C0400D	19193C0380E
LOMA	16-07-2002A	10/06/2016	SECTION 23, T87N, R47W, 5TH PM260TH STREET	19193C0400D	19193C0385E
LOMA	17-07-0112A	11/15/2016	HINKEL ADDITION, LOT 2 210TH STREET	19193C0214D	19193C0214E
LOMA	17-07-0798A	02/02/2017	SECTION 28, T86N, R46W 2009 325TH STREET	19193C0575D	19193C0575E
LOMA	17-07-1427A	05/17/2017	SECTION 33, T87, R47 207 SKID ROW	19193C0400D	19193C0390E
LOMR-F	17-07-1323A	06/16/2017	SECTION 6, T87N, R46W 1862 220TH STREET	19193C0240D	19193C0240E
LOMA	17-07-1568A	06/15/2017	SECTION 27, T86N, R46W 3228 EASTLAND AVENUE	19193C0575D	19193C0575E
LOMA	1 7- 07-0807A ²	07/20/2017	3008 Dallas Avenue	19193C0425D	19193C0425E
LOMA	17-07-2067A ²	08/01/2017	3008 Dallas Avenue (Machine Shed)	19193C0425D	19193C0425E
LOMA	17-07-1895A	08/17/2017	BLUFF VIEW FIRST SUBDIVISION, PORTION OF LOT 5 1526 210TH STREET	19193C0225D	19193C0225E
LOMR-F	18-07-0981A	04/27/2018	SECTION 28, T88N, R47W 1489 210TH STREET	19193C0214D	19193C0214E
LOMA	18-07-2002A	09/17/2018	RUSTIN'S ADDITION, LOT 6 1617 EASTLAND AVENUE	19193C0227D	19193C0227E
LOMA	19-07-0414A	12/12/2018	3161 295th Street	19193C0475D	19193C0425E
LOMA	19-07-0445A	01/14/2019	GLEN ELLEN ADDITION, LOTS 2-3 2017 GLEN ELLEN ROAD	19193C0212D	19193C0212E
LOMA	19-07-1695A	09/04/2019	ERLANDSON'S ADDITION, LOT 5 2258 CARROLL AVENUE	19193C0225D	19193C0225E
LOMA	20-07-0364A	03/06/2020	BLUFF VIEW FIRST SUB-DIVISION, PORTION OF LOTS 5 & 6 1520 210TH STREET	19193C0225D	19193C0225E
LOMA	20-07-0894A	07/21/2020	SHADELAND COUNTRY ESTATES, LOT 10 1389 220TH STREET	19193C0214D	19193C0214E
LOMA	20-07-1311A	08/20/2020	Lot 1, Fox View 1st Addition Subdivision - 2142 Buchanan Avenue	19193C0225D	19193C0225E

Community: WOODBURY COUNTY

Community No: 190536

LOMC	Case No.	Date Issued	Project Identifier	Original Panel	Current Panel
LOMA	20-07-1332A	09/04/2020	SECTION 35, T89N, R42W 1549 HIGHWAY 31 (HOUSE, STEEL BUILDING, BARN, GARAGE & SHED)	19193C0307D	19193C0307E
LOMA	20-07-1312A	09/11/2020	Lot 1, Woodbury Farms Subdivision - 1538 210th Street	19193C0225D	19193C0225E
LOMA	21-07-0247A	12/11/2020	Lot 7, - 1428 210th Street	19193C0214D	19193C0214E
LOMA	21-07-0157A	12/15/2020	ERLANDSON'S ADDITION, LOT 4 2252 CARROLL AVENUE	19193C0225D	19193C0225E
LOMA	21-07-0727A	05/25/2021	1225 HIGHWAY 31	19193C0165D	19193C0165E
LOMA	22-07-0021A	10/27/2021	BLUFF VIEW FIRST SUBDIVISION, BLOCK 1, LOTS 2 & 3 2117 BUCHANAN AVENUE	19193C0225D	19193C0225E
LOMA	22-07-0408A	02/16/2022	SHADELAND ESTATES, LOT 11 1391 220TH STREET	19193C0214D	19193C0214E
LOMA	23-07-0243A	01/17/2023	3081 Humbolt Avenue	19193C0450D	19193C0450E
LOMA	23-07-0299A	02/23/2023	SECTION 20, T87 N, R47W 2575 BARKER AVENUE	19193C0400D	19193C0380E
LOMA	23-07-0500A	05/01/2023	LOT 5 1434 210TH STREET	19193C0214D	19193C0214E
LOMA	23-07-0409A	05/25/2023	Lot 1, Fox View 2nd Addition Subdivision - 2182 Buchanan Avenue	19193C0225D	19193C0225E
LOMA	23-07-0699A	07/31/2023	SECTION 1, T88N, R42W 1516 WAYSIDE AVENUE	19193C0350D	19193C0335E
LOMA	23-07-0923A	11/06/2023	HINKEL ADDITION, LOT 2 1479 210TH STREET	19193C0214D	19193C0214E
LOMA	24-07-0150A	01/09/2024	HALL'S BEACH, LOT 2 121 HALLS BEACH PATH	19193C0400D	19193C0390E

¹This case was previously identified in Woodbury County Unincorporated Areas but falls in the jurisdiction of Winnebago Tribe of Nebraska ² This case was previously identified in the City of Sloan but falls in the jurisdiction of Woodbury County Unincorporated Areas

2B. LOMCs on Unrevised Panels

LOMC	Case No.	Date Issued	Project Identifier	Original Panel	Current Panel
			NO CASES RECORDED		

Community: WOODBURY COUNTY

Community No: 190536

3. LOMCs Superseded

The modifications effected by the LOMCs listed below have not been reflected on the Final revised FIRM panels because they are being superseded by new or revised flood hazard information or the information available was not sufficient to make a determination. The reason each is being superseded is noted below. These LOMCs will no longer be in effect when the revised FIRM becomes effective.

LOMC	Case No.	Date Issued	Project Identifier	Reason Determination Will be Superseded
LOMA	12-07-2468A	06/14/2012	SECTION 13, T87N, R47W, 5TH PM 2435 CHARLES AVENUE	3
LOMA	12-07-2602A	06/26/2012	SECTION 32, T86N, R46W 3349 DELAWARE AVENUE	6
LOMA	12-07-3182A	09/06/2012	SECTION 13, T87N, R47W 2435 CHARLES AVENUE (GARAGE)	2
LOMR-F	15-07-0151A	11/20/2014	LOT 4, HINKEL ADDITION 1485 210TH STREET	3
LOMA	15-07-0384A	12/23/2014	SECTION 3, T86N, R46W 2836 EASTLAND AVENUE	6
LOMA	15-07-2199A	10/16/2015	HALL'S BEACH, LOTS 9 & 10 105 HALLS BEACH PATH	6
LOMA	16-07-1140A	07/08/2016	SECTION 26, T86N, R47W 1489 210TH STREET	6
LOMA	17-07-0616A	01/23/2017	SECTION 28, T86N, R46W 2009 325TH STREET	6
LOMR	16-07-1823P	04/07/2017	SUNNYBROOK VILLAGE DEVELOPMENT, SIOUX CITY, IA	4
LOMA	18-07-2051A	09/21/2018	SECTION 16, T87N, R46W 2041 250TH STREET	3

1. Insufficient information available to make a determination.

2. Lowest Adjacent Grade and Lowest Finished Floor are below the proposed Base Flood Elevation.

3. Lowest Ground Elevation is below the proposed Base Flood Elevation.

4. Revised hydrologic and hydraulic analyses.

5. Revised topographic information.

6. Superseded by another LOMC.

Community: WOODBURY COUNTY

Community No: 190536

4. LOMCs To Be Redetermined

The LOMCs in Category 2 above will be revalidated through a single revalidation letter that reaffirms the validity of the determination in the previously issued LOMC. For LOMCs issued for multiple lots or structures where the determination for one or more of the lots or structures is no longer valid, the LOMC cannot be revalidated through this administrative process. Therefore, we will review the data previously submitted for the LOMC requests listed below and if appropriate issue a new determination for the affected properties after the effective date of the revised FIRM.

LOMC	Case No.	Date Issued	Project Identifier	Original Panel	Current Panel
			NO CASES RECORDED		

Daniel Priestley

From:	Ricehill, Adrienne <adrienne.ricehill@dnr.iowa.gov></adrienne.ricehill@dnr.iowa.gov>
Sent:	Friday, January 26, 2024 2:57 PM
To:	Daniel Priestley
Cc:	Matthew A. Ung; Conn, Jason
Subject:	Re: Woodbury County - Flood Plain Ordinance Needing Updated
Attachments: Follow Up Flag: Flag Status:	WoodburyCounty_IAFloodplainOrdinance.pdf; Woodbury County Floodplain Ordinance Amendments.docx Follow up Flagged

CAUTION: This email originated from OUTSIDE of the organization. Please verify the sender and use caution if the message contains any attachments, links, or requests for information as this person may NOT be who they claim. If you are asked for your username and password, please call WCICC and DO NOT ENTER any data.

Hi Dan,

Below I have attached your original Floodplain Ordinance where I have highlighted the areas that are needing to be amended. I have also included a document that lists the amendments with the corrected language. Please let me know if you have any questions or concerns. I am here to help!

Thanks,

Adrienne

On Tue, Jan 23, 2024 at 9:59 AM Daniel Priestley <<u>dpriestley@woodburycountyiowa.gov</u>> wrote:

NFIP Specialist Ricehill:

Thank you for the notification about the floodplain management ordinance as required by the attached FEMA notice that Woodbury County received on January 23, 2024.

Over the last several years, Woodbury County has been expecting for FEMA to adopt the proposed draft Flood Insurance Rate Maps (FIRM) for this jurisdiction. At this time, it is my understanding that the Iowa DNR will review the county's existing regulations and advise about which language must be adjusted in order to maintain good standing in the National Flood Insurance Program (NFIP). As part of your review process, I would like to point out that Woodbury County proactively worked with your office, including with Jason Conn, to work toward adopting the latest floodplain management ordinance which became effective on April 13, 2022.

Based on Woodbury County's actions, it is my understanding that the required change may be as basic as modifying the FIRM map reference information. Attached, please find a copy of the FEMA notice along with a copy of Ordinance No.

62 which encompasses the effective floodplain management ordinance. Please advise on the specific language that we must address. Once received, we will take appropriate actions.

Thank you for your assistance with this matter.

Respectfully,

Daniel J. Priestley, MPA - Zoning Coordinator

Woodbury County Community & Economic Development

620 Douglas Street, 6th Floor

Sioux City, IA 51101

Office: (712) 279-6609

Fax: (712) 279-6530

Email: dpriestley@woodburycountyiowa.gov

Web: www.WoodburyCountyCED.com

This e-mail, and any attachments thereto, is intended only for use by the addressee(s) named therein and may contain legally privileged and/or confidential information. If you are not the intended recipient of this e-mail, you are hereby notified that any dissemination, distribution or copying of this e-mail, and any attachments thereto, is strictly prohibited. If you have received this e-mail in error, please notify me immediately at: (712) 279-6609 and permanently delete the original and any copy of any e-mail and any printout thereof.

From: Ricehill, Adrienne <<u>adrienne.ricehill@dnr.iowa.gov</u>> Sent: Monday, January 22, 2024 3:55 PM To: <u>mung@woodburycountyiowa.gov</u>; Daniel Priestley <<u>dpriestley@woodburycountyiowa.gov</u>>; Pat Gill <<u>pgill@woodburycountyiowa.gov</u>> Subject: Woodbury County - Flood Plain Ordinance Needing Updated

CAUTION: This email originated from OUTSIDE of the organization. Please verify the sender and use caution if the message contains any attachments, links, or requests for information as this person may NOT be who they claim. If you are asked for your username and password, please call WCICC and DO NOT ENTER any data.

I am reaching out to you regarding the need to update your local floodplain ordinance in light of the new Woodbury County Flood Insurance Rate Maps (FIRMs). Recently, FEMA mailed a letter to your County stating the new County FIRMs have been finalized and will become effective on July 17, 2024. Among other things, the letter instructs the County to update its floodplain ordinance to ensure it is fully compliant with the regulations of the National Flood Insurance Program (NFIP) and to reference the new effective date of the maps.

Woodbury County has participated in the NFIP since 1974. In order to remain in good standing with the program, FEMA is requiring the County to update its floodplain management ordinance prior to July 17, 2024, to ensure full compliance with the NFIP's regulations. Failure to do so will result in suspension from the NFIP.

I will be reviewing your Floodplain Ordinance to determine the updates that will be required to meet the floodplain management criteria of the State of Iowa and FEMA. I will keep you apprised of my progress.

Please don't hesitate to contact us if you have any questions or concerns.

Thank you,

Adrienne

Adrienne Ricehill, **NFIP Specialist** Land Quality Bureau, Floodplain Management Section Iowa Department of Natural Resources 502 E. 9th Street, Des Moines, Iowa 50319 515-829-2925 mobile adrienne.ricehill@dnr.iowa.gov https://www.iowadnr.gov/environmental-protection/land-quality/flood-plain-management/national-flood-insprogram



-

Adrienne Ricehill, NFIP Specialist Land Quality Bureau, Floodplain Management Section lowa Department of Natural Resources 502 E. 9th Street, Des Moines, Iowa 50319 515-829-2925 mobile adrienne.ricehill@dnr.iowa.gov https://www.iowadnr.gov/environmental-protection/land-quality/flood-plain-management/national-flood-ins-program



1. Definitions

AA.NEW FACTORY-BUILT HOME PARK OR SUBDIVISION - A factory-built home park or subdivision for which the construction of facilities for servicing the lots on which the factorybuilt homes are to be affixed (including at a minimum, the installation of utilities, the construction of streets, and either final site grading or the pouring of concrete pads) is completed on or after the effective date of the first floodplain management regulations adopted by the community.

3. General Provisions

- B. Establishment of Official Floodplain Zoning Map. The Flood Insurance Rate Map (FIRM) for <u>Woodbury County</u> and Incorporated Areas, dated <u>7-17-2024</u>, which was prepared as part of the Flood Insurance Study for <u>Woodbury County</u>, is (are) hereby adopted by reference and declared to be the Official Floodplain Zoning Map. The <u>Woodbury County</u> Flood Insurance Study is hereby adopted by reference and is made a part of this ordinance for the purpose of administering floodplain management regulations.
- B. Variance
 - (4) In cases where the variance involves a lower level of flood protection for structures than what is ordinarily required by this Ordinance, the applicant shall be notified in writing over the signature of the Administrator that: (i) the issuance of a variance will result in increased premium rates for flood insurance up to amounts as high as \$25 for \$100 of insurance coverage and (ii) such construction increases risks to life and property.
- A. Hearings and Decisions of the Board of Adjustment

(2) In granting a Variance, the Board shall consider such factors as contained in this section and all other relevant sections of this ordinance and may prescribe such conditions as contained in 5.03-10 C(2)(b)

Instrument #: 2022-05190 04/25/2022 01:19:00 PM Total Pages: 19 ORDNC ORDINANCE Recording Fee: \$ 0.00 Patrick F. Gill, Auditor/Recorder, Woodbury County Iowa

WOODBURY COUNTY, IOWA

ORDINANCE NO. 62

AN ORDINANCE AMENDING THE TEXT OF THE WOODBURY COUNTY ZONING ORDINANCE TO REPEAL AND REPLACE SECTION 5.03 ENTITLED "FLOODPLAIN MANAGEMENT ORDINANCE" WITH A REVISED "FLOODPLAIN MANAGEMENT ORDINANCE" THAT MEETS THE MINIMUM REQUIREMENTS FOR ACCEPTANCE IN THE NATIONAL FLOOD INSURANCE PROGRAM FOR COUNTIES WHICH HAVE A DETAILED FLOOD INSURANCE STUDY (FIS) ISSUED BY THE FEDERAL EMERGENCY MANAGEMENT AGENCY (FEMA).

NOW, THEREFORE, BE IT ENACTED BY THE BOARD OF SUPERVISORS OF WOODBURY COUNTY, IOWA THAT THE BELOW ZONING ORDINANCE LANGAUGE AMENDMENT BE MADE:

Amendment #1 -

Beginning on page 56: remove Section 5.03: Floodplain Management Ordinance and replace with the following:

Section 5.03: Floodplain Management Ordinance

1. Definitions

Unless specifically defined below, words or phrases used in this Ordinance shall be interpreted so as to give them the meaning they have in common usage and to give this Ordinance its most reasonable application.

- **A. Appurtenant Structure** A structure which is on the same parcel of the property as the principal structure to be insured and the use of which is incidental to the use of the principal structure.
- **B.** Base Flood The flood having one (1) percent chance of being equaled or exceeded in any given year. (Also commonly referred to as the "100-year flood").
- **C.** Base Flood Elevation (BFE) The elevation floodwaters would reach at a particular site during the occurrence of a base flood event.
- **D.** Basement Any enclosed area of a building which has its floor or lowest level below ground level (subgrade) on all sides. Also see "lowest floor."
- E. Development Any man-made change to improved or unimproved real estate, including but not limited to buildings or other structures, mining, dredging, filling, grading, paving, excavation, drilling operations or storage of equipment or materials. "Development" does not include "minor projects" or "routine maintenance of existing buildings and facilities" as defined in this section. It also does not include gardening, plowing, and similar practices that do not involve filling or grading.
- F. Enclosed Area Below Lowest Floor The floor of the lowest enclosed area in a building when all the following criteria are met:

(1) The enclosed area is designed to flood to equalize hydrostatic pressure during flood events with walls or openings that satisfy the provisions of 5.03-7 B(4)(a) of this Ordinance, and

- (2) The enclosed area is unfinished (not carpeted, drywalled, etc.) and used solely for low damage potential uses such as building access, parking or storage, and
- (3) Machinery and service facilities (e.g., hot water heater, furnace, electrical service) contained in the enclosed area are located at least one (1) foot above the base flood elevation, and
- (4) The enclosed area is not a "basement" as defined in this section.

- **G.** Existing Construction Any structure for which the "start of construction" commenced before the effective date of the first floodplain management regulations adopted by the community.
- H. Existing Factory-Built Home Park Or Subdivision A factory-built home park or subdivision for which the construction of facilities for servicing the lots on which the factory-built homes are to be affixed (including at a minimum, the installation of utilities, the construction of streets, and either final site grading or the pouring of concrete pads) is completed before the effective date of the first floodplain management regulations adopted by the community.
- Expansion Of Existing Factory-Built Home Park Or SUBDIVISION The preparation of additional sites by the construction of facilities for servicing the lots on which the factory-built homes are to be affixed (including at a minimum, the installation of utilities, the construction of streets, and either final site grading or the pouring of concrete pads).
- J. Factory-Built Home Any structure, designed for residential use which is wholly or in substantial part, made, fabricated, formed or assembled in manufacturing facilities for installation or assembly and installation, on a building site. For the purpose of this Ordinance factory-built homes include mobile homes, manufactured homes, and modular homes; and also include "recreational vehicles" which are placed on a site for greater than 180 consecutive days and not fully licensed for and ready for highway use.
- K. Factory-Built Home Park Or Subdivision A parcel or contiguous parcels of land divided into two or more factory-built home lots for sale or lease.
- L. Five Hundred (500) Year Flood A flood, the magnitude of which has a two-tenths (0.2) percent chance of being equaled or exceeded in any given year or which, on average, will be equaled or exceeded at least once every five hundred (500) years.
- M. Flood A general and temporary condition of partial or complete inundation of normally dry land areas resulting from the overflow of streams or rivers or from the unusual and rapid runoff of surface waters from any source.
- N. Flood Insurance Rate Map (FIRM) The official map prepared as part of (but published separately from) the Flood Insurance Study which delineates both the flood hazard areas and the risk premium zones applicable to the community.
- O. Flood Insurance Study (FIS) A report published by FEMA for a community issued along with the community's Flood Insurance Rate Map(s). The study contains such background data as the base flood discharge and water surface elevations that were used to prepare the FIRM.
- P. Floodplain Any land area susceptible to being inundated by water as a result of a flood.
- **Q.** Floodplain Management An overall program of corrective and preventive measures for reducing flood damages and promoting the wise use of floodplains, including but not limited to emergency preparedness plans, flood control works, floodproofing and floodplain management regulations.
- R. Floodproofing Any combination of structural and nonstructural additions, changes, or adjustments to structures, including utility and sanitary facilities, which will reduce or eliminate flood damage to such structures.
- S. Floodway The channel of a river or stream and those portions of the floodplains adjoining the channel, which are reasonably required to carry and discharge flood waters or flood flows so that confinement of flood flows to the floodway area will not cumulatively increase the water surface elevation of the base flood by more than one (1) foot.
- T. Floodway Fringe Those portions of the Special Flood Hazard Area outside the floodway.
- U. Highest Adjacent Grade The highest natural elevation of the ground surface prior to construction next to the proposed walls of a structure
- V. Historic Structure Any structure that is:

- Listed individually in the National Register of Historic Places, maintained by the Department of Interior, or preliminarily determined by the Secretary of the Interior as meeting the requirements for individual listing of the National Register;
- (2) Certified or preliminarily determined by the Secretary of the Interior as contributing to the historical significance of a registered historic district or a district preliminarily determined by the Secretary to qualify as a registered historic district;
- (3) Individually listed on a state inventory of historic places in states with historic preservation programs which have been approved by the Secretary of the Interior; or,
- (4) Individually listed on a local inventory of historic places in communities with historic preservation programs that have been certified by either i) an approved state program as determined by the Secretary of the Interior or ii) directly by the Secretary of the Interior in states without approved programs.
- **W.** Lowest Floor The floor of the lowest enclosed area in a building including a basement except when the criteria listed in the definition of Enclosed Area below Lowest Floor are met.
- X. Maximum Damage Potential Development Hospitals and like institutions; buildings or building complexes containing documents, data, or instruments of great public value; buildings or building complexes containing materials dangerous to the public or fuel storage facilities; power installations needed in emergency or other buildings or building complexes similar in nature or use.
- Y. Minor Projects Small development activities (except for filling, grading and excavating) valued at less than \$500.
- Z. New Construction (new buildings, factory-built home parks) Those structures or development for which the start of construction commenced on or after the effective date of the first floodplain management regulations adopted by the community.
- AA.New Factory-Built Home Park Or Subdivision A factory-built home park or subdivision for which the construction of facilities for servicing the lots on which the factory-built homes are to be affixed (including at a minimum, the installation of utilities, the construction of streets, and either final site grading or the pouring of concrete pads) is completed on or after the effective date of the effective date of the first floodplain management regulations adopted by the community.

BB.Recreational Vehicle - A vehicle which is:

- (1) Built on a single chassis;
- (2) Four hundred (400) square feet or less when measured at the largest horizontal projection;
- (3) Designed to be self-propelled or permanently towable by a light duty truck; and
- (4) Designed primarily not for use as a permanent dwelling but as a temporary living quarters for recreational, camping, travel, or seasonal use.
- **CC.Routine Maintenance of Existing Buildings and Facilities** Repairs necessary to keep a structure in a safe and habitable condition that do not trigger a building permit, provided they are not associated with a general improvement of the structure or repair of a damaged structure. Such repairs include:
 - (1) Normal maintenance of structures such as re-roofing, replacing roofing tiles and replacing siding;
 - (2) Exterior and interior painting, papering, tiling, carpeting, cabinets, counter tops and similar finish work;
 - (3) Basement sealing;
 - (4) Repairing or replacing damaged or broken window panes;
 - (5) Repairing plumbing systems, electrical systems, heating or air conditioning systems and repairing wells or septic systems.

- **DD.Special Flood Hazard Area (SFHA)** The land within a community subject to the "base flood". This land is identified on the community's Flood Insurance Rate Map as Zone A, A1-30, AE, AH, AO, AR, and/or A99.
- EE. Start Of Construction Includes substantial improvement, and means the date the development permit was issued, provided the actual start of construction, repair, reconstruction, rehabilitation, addition, placement, or other improvement, was within 180 days of the permit date. The actual start means either the first placement or permanent construction of a structure on a site, such as pouring of a slab or footings, the installation of pile, the construction of columns, or any work beyond the stage of excavation; or the placement of a factory-built home on a foundation. Permanent construction does not include land preparation, such as clearing, grading and filling; nor does it include the installation of streets and/or walkways; nor does it include excavation for a basement, footings, piers, or foundations or the erection of temporary forms; nor does it include the installation on the property of accessory buildings such as garages or sheds not occupied as dwelling units or not part of the main structure. For a substantial improvement, the actual start of construction means the first alteration of any wall, ceiling, floor, or other structural part of the building, whether or not that alteration affects the external dimensions of the building.
- **FF. Structure** Anything constructed or erected on the ground or attached to the ground, including, but not limited to, buildings, factories, sheds, cabins, factory-built homes, storage tanks, grain storage facilities and/or other similar uses.
- GG. Substantial Damage Damage of any origin sustained by a structure whereby the cost of restoring the structure to its before damage condition would equal or exceed fifty (50) percent of the market value of the structure before the damage occurred. Volunteer labor and donated materials shall be included in the estimated cost of repair.
- HH. Substantial Improvement Any improvement to a structure which satisfies either of the following criteria:
 - (1) Any repair, reconstruction, or improvement of a structure, the cost of which equals or exceeds fifty (50) percent of the market value of the structure either (i) before the "start of construction" of the improvement, or (ii) if the structure has been "substantially damaged" and is being restored, before the damage occurred.
 - (2) The term does not, however, include any project for improvement of a structure to correct existing violations of state or local health, sanitary, or safety code specifications which have been identified by the local code enforcement official and which are the minimum necessary to assure safe living conditions. The term also does not include any alteration of an "historic structure", provided the alteration will not preclude the structure's designation as an "historic structure".
 - (3) Any addition which increases the original floor area of a building by 25 percent or more. All additions constructed after the effective date of the first floodplain management regulations adopted by the community shall be added to any proposed addition in determining whether the total increase in original floor space would exceed 25 percent.
 - II. Variance A grant of relief by a community from the terms of the floodplain management regulations.
 - **JJ. Violation** The failure of a structure or other development to be fully compliant with the community's floodplain management regulations.

2. Statutory Authority, Findings of Fact and Purpose

- A. The Legislature of the State of Iowa has in Chapter 335, Code of Iowa, as amended, delegated the power to counties to enact zoning regulations to secure safety from flood and to promote health and the general welfare.
- B. Findings of Fact
 - (1) The flood hazard areas of <u>Woodbury County</u> are subject to periodic inundation which can result in loss of life and property, health and safety hazards, disruption of commerce and governmental

services, extraordinary public expenditures for flood protection and relief, and impairment of the tax base all of which adversely affect the public health, safety and general welfare of the community.

- (2) These flood losses, hazards, and related adverse effects are caused by: (i) The occupancy of flood hazard areas by uses vulnerable to flood damages which create hazardous conditions as a result of being inadequately elevated or otherwise protected from flooding and (ii) the cumulative effect of obstructions on the floodplain causing increases in flood heights and velocities.
- (3) This ordinance relies upon engineering methodology for analyzing flood hazards which is consistent with the standards established by the Department of Natural Resources.
- C. Statement of Purpose. It is the purpose of this Ordinance to protect and preserve the rights, privileges and property of <u>Woodbury County</u> and its residents and to preserve and improve the peace, safety, health, welfare, and comfort and convenience of its residents by minimizing those flood losses described in <u>5.03-2.B(1)</u> of this Ordinance with provisions designed to:
 - (1) Reserve sufficient floodplain area for the conveyance of flood flows so that flood heights and velocities will not be increased substantially.
 - (2) Restrict or prohibit uses which are dangerous to health, safety or property in times of flood or which cause excessive increases in flood heights or velocities.
 - (3) Require that uses vulnerable to floods, including public facilities which serve such uses, be protected against flood damage at the time of initial construction or substantial improvement.
 - (4) Protect individuals from buying lands which may not be suited for intended purposes because of flood hazard.
 - (5) Assure that eligibility is maintained for property owners in the community to purchase flood insurance through the National Flood Insurance Program.

3. General Provisions

- A. Lands to Which Ordinance Apply. The provisions of this Ordinance shall apply to all lands within the jurisdiction of <u>Woodbury County</u> shown on the Official Floodplain Zoning Map as being within the boundaries of the Floodway, Floodway Fringe, General Floodplain and Shallow Flooding (Overlay) Districts, as established in section 5.03-5 below.
- B. Establishment of Official Floodplain Zoning Map. The Flood Insurance Rate Map (FIRM) for <u>Woodbury County</u> and Incorporated Areas, dated <u>March 2, 2015</u>, which were prepared as part of the Flood Insurance Study for <u>Woodbury County</u>, is (are) hereby adopted by reference and declared to be the Official Floodplain Zoning Map. The <u>Woodbury County</u> Flood Insurance Study is hereby adopted by reference and is made a part of this ordinance for the purpose of administering floodplain management regulations.
- C. Rules for Interpretation of District Boundaries. The boundaries of the zoning district areas shall be determined by scaling distances on the Official Floodplain Zoning Map. When an interpretation is needed as to the exact location of a boundary, the <u>Zoning Director</u> shall make the necessary interpretation. The Board of Adjustment shall hear and decide appeals when it is alleged that there is an error in any requirement, decision, or determination made by the <u>Zoning Director</u> in the enforcement or administration of this Ordinance.
- D. Compliance. No structure or land shall hereafter be used and no structure shall be located, extended, converted or structurally altered without full compliance with the terms of this Ordinance and other applicable regulations which apply to uses within the jurisdiction of this Ordinance.
- E. Abrogation and Greater Restrictions. It is not intended by this Ordinance to repeal, abrogate or impair any existing easements, covenants, or deed restrictions. However, where this Ordinance imposes greater restrictions, the provision of this Ordinance shall prevail. All other ordinances inconsistent with this Ordinance are hereby repealed to the extent of the inconsistency only.

- F. Interpretation. In their interpretation and application, the provisions of this Ordinance shall be held to be minimum requirements and shall be liberally construed in favor of the governing body and shall not be deemed a limitation or repeal of any other powers granted by State statutes.
- G. Warning and Disclaimer of Liability. The standards required by this Ordinance are considered reasonable for regulatory purposes. This Ordinance does not imply that areas outside the designated Floodplain (Overlay) District areas will be free from flooding or flood damages. This Ordinance shall not create liability on the part of <u>Woodbury County</u> or any officer or employee thereof for any flood damages that result from reliance on this Ordinance or any administrative decision lawfully made there under.
- H. Severability. If any section, clause, provision or portion of this Ordinance is adjudged unconstitutional or invalid by a court of competent jurisdiction, the remainder of this Ordinance shall not be affected thereby.

4. Administration

 $\mathbf{F}_{\mathbf{r}}$

- A. Appointment, Duties and Responsibilities of Local Official
 - (1) The <u>Zoning Director</u> is hereby appointed to implement and administer the provisions of this Ordinance and will herein be referred to as the Administrator.
 - (2) Duties and responsibilities of the Administrator shall include, but not necessarily be limited to the following:
 - (a) Review all floodplain development permit applications to assure that the provisions of this Ordinance will be satisfied.
 - (b) Review floodplain development applications to assure that all necessary permits have been obtained from federal, state and local governmental agencies including approval when required from the Department of Natural Resources for floodplain construction.
 - (c) Record and maintain a record of (i) the elevation (in relation to North American Vertical Datum 1988 of the lowest floor (including basement) of all new or substantially improved structures or (ii) the elevation to which new or substantially improved structures have been floodproofed.
 - (d) Notify adjacent communities/counties and the Department of Natural Resources prior to any proposed alteration or relocation of a watercourse and submit evidence of such notifications to the Federal Emergency Management Agency.
 - (e) Keep a record of all permits, appeals and such other transactions and correspondence pertaining to the administration of this Ordinance.
 - (f) Submit to the Federal Insurance Administrator an annual report concerning the community's participation, utilizing the annual report form supplied by the Federal Insurance Administrator.
 - (g) Notify the Federal Insurance Administration of any annexations or modifications to the community's boundaries.
 - (h) Review subdivision proposals to ensure such proposals are consistent with the purpose of this ordinance and advise the <u>Zoning Commission</u> of potential conflict.
 - (i) Maintain the accuracy of the community's Flood Insurance Rate Maps when;
 - (i) Development placed within the Floodway (Overlay) District results in any of the following:
 - (1) An increase in the Base Flood Elevations, or
 - (2) Alteration to the floodway boundary
 - (ii) Development placed in Zones A, AE, AH, and A1-30 that does not include a designated floodway that will cause a rise of more than one foot in the base elevation; or
 - (iii) Development relocates or alters the channel.

Within 6 months of the completion of the development, the applicant shall submit to FEMA all scientific and technical data necessary for a Letter of Map Revision.

- (j) Perform site inspections to ensure compliance with the standards of this Ordinance.
- (k) Forward all requests for Variances to the Board of Adjustment for consideration. Ensure all requests include the information ordinarily submitted with applications as well as any additional information deemed necessary to the Board of Adjustment.

B. Floodplain Development Permit

- (1) Permit Required A Floodplain Development Permit issued by the Administrator shall be secured prior to any floodplain development (any man-made change to improved and unimproved real estate, including but not limited to buildings or other structures, mining, filling, grading, paving, storage of materials and equipment, excavation or drilling operations), including the placement of factory-built homes..
- (2) Application for Permit Application shall be made on forms furnished by the Administrator and shall include the following:
 - (a) Description of the work to be covered by the permit for which application is to be made.
 - (b) Description of the land on which the proposed work is to be done (i.e., lot, block, track, street address or similar description) that will readily identify and locate the work to be done.
 - (c) Location and dimensions of all structures and additions
 - (d) Indication of the use or occupancy for which the proposed work is intended.
 - (e) Elevation of the base flood.
 - (f) Elevation (in relation to North American Vertical Datum 1988 of the lowest floor (including basement) of structures or of the level to which a structure is to be floodproofed.
 - (g) For structures being improved or rebuilt, the estimated cost of improvements and market value of the structure prior to the improvements.
 - (h) Such other information as the Administrator deems reasonably necessary (e.g., drawings or a site plan) for the purpose of this Ordinance.
- (3) Action on Permit Application The Administrator shall, within a reasonable time, make a determination as to whether the proposed floodplain development meets the applicable standards of this Ordinance and shall approve or disapprove the application. For disapprovals, the applicant shall be informed, in writing, of the specific reasons therefore. The Administrator shall not issue permits for variances except as directed by the County Board of Adjustment.
- (4) Construction and Use to be as Provided in Application and Plans Floodplain Development Permits based on the basis of approved plans and applications authorize only the use, arrangement, and construction set forth in such approved plans and applications and no other use, arrangement or construction. Any use, arrangement, or construction at variance with that authorized shall be deemed a violation of this Ordinance. The applicant shall be required to submit certification by a professional engineer or land surveyor, as appropriate, registered in the State of Iowa, that the finished fill, structure floor elevations, floodproofing, or other flood protection measures were accomplished in compliance with the provisions of this Ordinance, prior to the use or occupancy of any structure.
- 5. Establishment of Zoning (Overlay) Districts. The floodplain areas within the jurisdiction of this ordinance are hereby divided into the following districts:
 - A. Floodway (Overlay) District (FW) those areas identified as Floodway on the Official Flood Plain Zoning Map;
 - B. Floodway Fringe (Overlay) District (FF) those areas identified as Zone AE on the Official Flood Plain Zoning Map but excluding those areas identified as Floodway;

- C. General Floodplain (Overlay) District (GF) those areas identified as Zone A on the Official Flood Plain Zoning Map, and;
- D. Shallow Flooding (Overlay) District (SF) those areas identified as Zone AO or AH on the Official Flood Plain Zoning Map.

The boundaries shall be as shown on the Official Floodplain Zoning Map. Within these districts, all uses not allowed as Permitted Uses are prohibited unless a variance to the terms of this ordinance is granted after due consideration by the Board of Adjustment.

6. Floodway (Overlay) District (FW)

A. Permitted Uses

4

All development within the Floodway District shall be permitted to the extent that they are not prohibited by any other ordinance (or underlying zoning district) and provided they meet applicable performance standards of the Floodway District.

B. Performance Standards

All Floodway District uses allowed as a Permitted Use shall meet the following standards.

- (1) No development shall be permitted in the Floodway District that would result in any increase in the base flood elevation. Consideration of the effects of any development on flood levels shall be based upon the assumption that an equal degree of development would be allowed for similarly situated lands.
- (2) All development within the Floodway District shall:
 - (a) Be consistent with the need to minimize flood damage.
 - (b) Use construction methods and practices that will minimize flood damage.
 - (c) Use construction materials and utility equipment that are resistant to flood damage.
- (3) No development shall affect the capacity or conveyance of the channel or floodway of any tributary to the main stream, drainage ditch or any other drainage facility or system.
- (4) Structures, buildings, recreational vehicles, and sanitary and utility systems, if permitted, shall meet the applicable performance standards of the Floodway Fringe District and shall be constructed or aligned to present the minimum possible resistance to flood flows.
- (5) Structures, if permitted, shall have low flood damage potential and shall not be for human habitation.
- (6) Storage of materials or equipment that are buoyant, flammable, explosive or injurious to human, animal or plant life is prohibited, Storage of other material may be allowed if readily removable from the Floodway District within the time available after flood warning.
- (7) Watercourse alterations or relocations (channel changes and modifications) must be designed to maintain the flood carrying capacity within the altered or relocated portion. In addition, such alterations or relocations must be approved by the Department of Natural Resources.
- (8) Any fill allowed in the floodway must be shown to have some beneficial purpose and shall be limited to the minimum amount necessary.
- (9) Pipeline river or stream crossings shall be buried in the streambed and banks or otherwise sufficiently protected to prevent rupture due to channel degradation and meandering or due to the action of flood flows.
- 7. Floodway Fringe (Overlay) District (FF)
- A. Permitted Uses

All development within the Floodway Fringe District shall be permitted to the extent that they are not prohibited by any other ordinance (or underlying zoning district) and provided they meet applicable performance standards of the Floodway Fringe District.

B. Performance Standards

All development must be consistent with the need to minimize flood damage and meet the following applicable performance standards. Until a regulatory floodway is designated, no development may increase the Base Flood Elevation more than one (1) foot. The applicant will be responsible for providing the Department of Natural Resources with sufficient technical information to make such determination.

- (1) All development shall:
 - (a) Be designed and adequately anchored to prevent flotation, collapse or lateral movement.
 - (b) Use construction methods and practices that will minimize flood damage.
 - (c) Use construction materials and utility equipment that are resistant to flood damage.
- (2) <u>Residential structures</u> All new or substantially improved residential structures shall have the lowest floor, including basement, elevated a minimum of one (1) foot above the base flood elevation. Construction shall be upon compacted fill which shall, at all points, be no lower than 1.0 ft. above the base flood elevation and extend at such elevation at least 18 feet beyond the limits of any structure erected thereon. Alternate methods of elevating (such as piers or extended foundations) may be allowed where existing topography, street grades, or other factors preclude elevating by fill. In such cases, the methods used must be adequate to support the structure as well as withstand the various forces and hazards associated with flooding.

All new residential structures located in areas that would become isolated due to flooding of surrounding ground shall be provided with a means of access that will be passable by wheeled vehicles during the base flood. However, this criterion shall not apply where the Administrator determines there is sufficient flood warning time for the protection of life and property. When estimating flood warning time, consideration shall be given to the criteria listed in 567-75.2(3), Iowa Administrative Code.

- (3) <u>Non-residential structures</u> All new or substantially improved non-residential structures shall have the lowest floor (including basement) elevated a minimum of one (1) foot above the base flood elevation, or together with attendant utility and sanitary systems, be floodproofed to such a level. When floodproofing is utilized, a professional engineer registered in the State of Iowa shall certify that the floodproofing methods used are adequate to withstand the flood depths, pressures, velocities, impact and uplift forces and other factors associated with the base flood; and that the structure, below the base flood elevation is watertight with walls substantially impermeable to the passage of water. A record of the certification indicating the specific elevation (in relation to North American Vertical Datum 1988 to which any structures are floodproofed shall be maintained by the Administrator.
- (4) All new and substantially improved structures:
 - (a) Fully enclosed areas below the "lowest floor" (not including basements) that are subject to flooding shall be designed to automatically equalize hydrostatic flood forces on exterior walls by allowing for the entry and exit of floodwaters. Designs for meeting this requirement must either be certified by a registered professional engineer or meet or exceed the following minimum criteria:
 - (i) A minimum of two (2) openings having a total net area of not less than one square inch for every square foot of enclosed area subject to flooding shall be provided.
 - (ii) The bottom of all openings shall be no higher than one foot above grade.
 - (iii) Openings may be equipped with screens, louvers, valves, or other coverings or devices provided they permit the automatic entry and exit of floodwaters.

247

Such areas shall be used solely for parking of vehicles, building access and low damage potential storage.

- (b) New and substantially improved structures must be designed (or modified) and adequately anchored to prevent flotation, collapse, or lateral movement of the structure resulting from hydrodynamic and hydrostatic loads, including the effects of buoyancy.
- (c) New and substantially improved structures shall be constructed with electric meter, electrical service panel box, hot water heater, heating, air conditioning, ventilation equipment (including ductwork), and other similar machinery and equipment elevated (or in the case on nonresidential structures, optionally floodproofed to) a minimum of one (1) foot above the base flood elevation.
- (d) New and substantially improved structures shall be constructed with plumbing, gas lines, water/gas meters and other similar service utilities either elevated (or in the case of non-residential structures, optionally floodproofed to) a minimum of one (1) foot above the base flood elevation or designed to be watertight and withstand inundation to such a level.
- (5) Factory-built homes:
 - (a) All new and substantially improved factory-built homes, including those placed in existing factory-built home parks or subdivisions, shall be elevated on a permanent foundation such that the lowest floor of the structure is a minimum of one (1) foot above the base flood elevation.
 - (b) All new and substantially improved factory-built homes, including those placed in existing factory-built home parks or subdivisions, shall be anchored to resist flotation, collapse, or lateral movement. Anchorage systems may include, but are not limited to, use of over-the-top or frame ties to ground anchors as required by the State Building Code.
- (6) Utility and Sanitary Systems:
 - (a) On-site wastewater disposal and water supply systems shall be located or designed to avoid impairment to the system or contamination from the system during flooding.
 - (b) All new and replacement sanitary sewage systems shall be designed to minimize or eliminate infiltration of flood waters into the system as well as the discharge of effluent into flood waters. Wastewater treatment facilities (other than on-site systems) shall be provided with a level of flood protection equal to or greater than one (1) foot above the base flood elevation.
 - (c) New or replacement water supply systems shall be designed to minimize or eliminate infiltration of flood waters into the system. Water supply treatment facilities (other than on-site systems) shall be provided with a level of protection equal to or greater than one (1) foot above the base flood elevation.
 - (d) Utilities such as gas or electrical systems shall be located and constructed to minimize or eliminate flood damage to the system and the risk associated with such flood damaged or impaired systems.
- (7) <u>Storage of materials and equipment</u> that are flammable, explosive or injurious to human, animal or plant life is prohibited unless elevated a minimum of one (1) foot above the base flood elevation. Other material and equipment must either be similarly elevated or (i) not be subject to major flood damage and be anchored to prevent movement due to flood waters or (ii) be readily removable from the area within the time available after flood warning.
- (8) <u>Flood control structural works</u> such as levees, flood walls, etc. shall provide, at a minimum, protection from the base flood with a minimum of 3 ft. of design freeboard and shall provide for adequate interior drainage. In addition, the Department of Natural Resources shall approve structural flood control works.
- (9) <u>Watercourse alterations or relocations</u> must be designed to maintain the flood carrying capacity within the altered or relocated portion. In addition, such alterations or relocations must be approved by the Department of Natural Resources.

(10) <u>Subdivisions</u> (including factory-built home parks and subdivisions) shall be consistent with the need to minimize flood damages and shall have adequate drainage provided to reduce exposure to flood damage. Development associated with subdivision proposals (including the installation of public utilities) shall meet the applicable performance standards of this Ordinance. Subdivision proposals intended for residential use shall provide all lots with a means of access which will be passable by wheeled vehicles during the base flood. Proposals for subdivisions greater than five (5) acres or fifty (50) lots (whichever is less) shall include base flood elevation data for those areas located within the Floodway Fringe (Overlay) District.

(11) Accessory Structures to Residential Uses

- (a) 1) Detached garages, sheds, and similar structures that are incidental to a residential use are exempt from the base flood elevation requirements where the following criteria are satisfied:
 - (i) The structure shall be designed to have low flood damage potential. Its size shall not exceed 600 sq. ft. in size. Those portions of the structure located less than 1 foot above the base flood elevation must be constructed of flood-resistant materials.
 - (ii) The structure shall be used solely for low flood damage potential purposes such as vehicle parking and limited storage. The structure shall not be used for human habitation.
 - (iii) The structure shall be constructed and placed on the building site so as to offer minimum resistance to the flow of floodwaters.
 - (iv) The structure shall be firmly anchored to prevent flotation, collapse, and lateral movement which may result in damage to other structures.
 - (v) e. The structure's service facilities such as electrical and heating equipment shall be elevated or floodproofed to at least one foot above the base flood elevation.
 - (vi) f. The structure's walls shall include openings that satisfy the provisions of 5.03-7 B (4)(a) of this Ordinance.
- b. 2) Exemption from the base flood elevation requirements for such a structure may result in increased premium rates for flood insurance coverage of the structure and its contents.

(12) <u>Recreational Vehicles</u>

- (a) Recreational vehicles are exempt from the requirements of <u>subsection 5.03-7 B (5)</u> of this Ordinance regarding anchoring and elevation of factory-built homes when the following criteria are satisfied.
 - (i) The recreational vehicle shall be located on the site for less than 180 consecutive days, and,
 - (ii) The recreational vehicle must be fully licensed and ready for highway use. A recreational vehicle is ready for highway use if it is on its wheels or jacking system and is attached to the site only by quick disconnect type utilities and security devices and has no permanently attached additions.
- (b) Recreational vehicles that are located on the site for more than 180 consecutive days or are not ready for highway use must satisfy requirements of subsection 5.03-7 B (5) of this Ordinance regarding anchoring and elevation of factory-built homes.
- (13) <u>Pipeline river and stream crossings</u> shall be buried in the streambed and banks, or otherwise sufficiently protected to prevent rupture due to channel degradation and meandering.
- (14) <u>Maximum Damage Potential Development</u> All new or substantially improved maximum damage potential development shall have the lowest floor (including basement) elevated a minimum of one (1) foot above the elevation of the 500-year flood, or together with attendant utility and sanitary systems, be floodproofed to such a level. When floodproofing is utilized, a professional engineer registered in the State of Iowa shall certify that the floodproofing methods used are adequate to withstand the flood depths, pressures, velocities, impact and uplift forces and other factors associated with the 0.2% annual chance flood; and that the structure, below the 0.2% annual

chance flood elevation is watertight with walls substantially impermeable to the passage of water. A record of the certification indicating the specific elevation (in relation to North American Vertical Datum 1988 to which any structures are floodproofed shall be maintained by the Administrator. Where 0.2% chance flood elevation data has not been provided in the Flood Insurance Study, the Iowa Department of Natural Resources shall be contacted to compute such data. The applicant will be responsible for providing the Department of Natural Resources with sufficient technical information to make such determinations.

8. General Floodplain (Overlay) District (GF)

A. Permitted Uses

(1) All development within the General Floodplain District shall be permitted to the extent that they are not prohibited by any other ordinance (or underlying zoning district) and provided they meet the applicable performance standards of the General Floodplain District.

(2) Any development which involves placement of structures, factory-built homes, fill or other obstructions, storage of materials or equipment, excavation or alteration of a watercourse shall be reviewed by the Department of Natural Resources to determine (i) whether the land involved is either wholly or partly within the floodway or floodway fringe and (ii) the base flood elevation. The applicant shall be responsible for providing the Department of Natural Resources with sufficient technical information to make the determination.

(3) Review by the Iowa Department of Natural Resources is not required for the proposed construction of new or replacement bridges or culverts where:

- (a) The bridge or culvert is located on a stream that drains less than one hundred (100) square miles, and
- (b) The bridge or culvert is not associated with a channel modification that constitutes a channel change as specified in 567-71.2(1)b, Iowa Administrative Code.
- B. Performance Standards
 - (1) All development, or portions thereof, to be located in the floodway as determined by the Department of Natural Resources shall meet the applicable provisions and standards of the Floodway (Overlay) District subsection 5.03-6.
 - (2) All development, or portions thereof, to be located in the floodway fringe as determined by the Department of Natural Resources shall meet the applicable provisions and standards of the Floodway Fringe (Overlay) District subsection 5.03-7.

9. Shallow Flooding (Overlay) District (SF)

- A. Permitted Uses. All development within the Shallow Flooding District shall be permitted to the extent that it is not prohibited by any other ordinance (or underlying zoning district) and provided they meet the applicable performance standards of the Shallow Flooding District.
- B. Performance Standards. The performance standards for the Shallow Flooding District shall be the same as the performance standards for the Floodway Fringe District with the following exceptions:
 - (1) In shallow flooding areas designated as an AO Zone on the Flood Insurance Rate Map, the minimum floodproofing/flood protection elevation shall be equal to the number of feet as specified on the FIRM (or a minimum of 2.0 ft. if no number is specified) above the highest natural grade adjacent to the structure.
 - (2) In shallow flooding areas designated as an AH Zone on the Flood Insurance Rate Map, the minimum floodproofing/flood protection elevation shall be equal to the elevation as specified on the FIRM.

ł

(3) In shallow flooding areas designated as either an AH or AO Zone on the Flood Insurance Rate Map, drainage paths are required around structures on slopes to adequately guide floodwaters around and away from proposed structures.

10. Appointment and Duties of Board of Adjustment

A Board of Adjustment is hereby established which shall hear and decide (i) appeals, and (ii) requests for variances to the provisions of this ordinance, and shall take any other action which is required of the Board.

- A. Appeals Where it is alleged there is any error in any order, requirement, decision, or determination made by an administrative official in the enforcement of this ordinance, the aggrieved party may appeal such action. The notice of appeal shall be filed with the Board of Adjustment and with the official from whom the appeal is taken and shall set forth the specific reason for the appeal. The official from whom the appeal is taken shall transmit to the Board of Adjustment all the documents constituting the record upon which the action appealed from was taken.
- B. Variance The Board of Adjustment may authorize upon request in specific cases such variances from the terms of this Ordinance that will not be contrary to the public interest where, owing to special conditions, a literal enforcement of the provisions of this Ordinance will result in unnecessary hardship. Variances granted must meet the following applicable standards.
 - (1) Variances shall only be granted upon: (i) a showing of good and sufficient cause, (ii) a determination that failure to grant the variance would result in exceptional hardship to the applicant, and (iii) a determination that the granting of the variance will not result in increased flood heights, additional threats to public safety, extraordinary public expense, create nuisances, cause fraud on or victimization of the public or conflict with existing local codes or ordinances.
 - (2) Variances shall not be issued within any designated floodway if any increase in flood levels during the base flood would result. Consideration of the effects of any development on flood levels shall be based upon the assumption that an equal degree of development would be allowed for similarly situated lands.
 - (3) Variances shall only be granted upon a determination that the variance is the minimum necessary, considering the flood hazard, to afford relief.
 - (4) In cases where the variance involves a lower level of flood protection for buildings than what is ordinarily required by this Ordinance, the applicant shall be notified in writing over the signature of the Administrator that: (i) the issuance of a variance will result in increased premium rates for flood insurance up to amounts as high as \$25 for \$100 of insurance coverage and (ii) such construction increases risks to life and property.
 - (5) All variances granted shall have the concurrence or approval of the Department of Natural Resources.
- C. Hearings and Decisions of the Board of Adjustment
 - (1) Hearings. Upon the filling with the Board of Adjustment of an Appeal or a request for a Variance, the Board shall hold a public hearing. The Board shall fix a reasonable time for the hearing and give public notice thereof, as well as due notice to parties in interest. At the hearing, any party may appear in person or by agent or attorney and present written or oral evidence. The Board may require the appellant or applicant to provide such information as is reasonably deemed necessary and may request the technical assistance and/or evaluation of a professional engineer or other expert person or agency, including the Department of Natural Resources.
 - (2) Decisions. The Board shall arrive at a decision on an Appeal or Variance within a reasonable time. In passing upon an Appeal, the Board may, so long as such action is in conformity with the provisions of this ordinance, reverse or affirm, wholly or in part, or modify the order, requirement, decision, or determination appealed from, and <u>it shall make its decision, in writing, setting forth the findings of fact and the reasons for its decision</u>. In granting a Variance, the

ļ

Board shall consider such factors as contained in this section and all other relevant sections of this ordinance and may prescribe such conditions as contained in subsection (b) below.

- (a) Factors Upon Which the Decision of the Board of Adjustment Shall be Based. In passing upon applications for Variances, the Board shall consider all relevant factors specified in other sections of this Ordinance and:
 - (i) The danger to life and property due to increased flood heights or velocities caused by encroachments.
 - (ii) The danger that materials may be swept on to other land or downstream to the injury of others.
 - (iii) The proposed water supply and sanitation systems and the ability of these systems to prevent disease, contamination and unsanitary conditions.
 - (iv) The susceptibility of the proposed facility and its contents to flood damage and the effect of such damage on the individual owner.
 - (v) The importance of the services provided by the proposed facility to the County.
 - (vi) The requirements of the facility for a floodplain location.
 - (vii) The availability of alternative locations not subject to flooding for the proposed use.
 - (viii) The compatibility of the proposed use with existing development and development anticipated in the foreseeable future.
 - (ix) The relationship of the proposed use to the comprehensive plan and floodplain management program for the area.
 - (x) The safety of access to the property in times of flood for ordinary and emergency vehicles.
 - (xi) The expected heights, velocity, duration, rate of rise and sediment transport of the flood water expected at the site.
 - (xii) The cost of providing governmental services during and after flood conditions, including maintenance and repair of public utilities (sewer, gas, electrical and water systems), facilities, streets and bridges.
 - (xiii) Such other factors which are relevant to the purpose of this Ordinance.
- (b) Conditions Attached to Variances Upon consideration of the factors listed above, the Board of Adjustment may attach such conditions to the granting of variances as it deems necessary to further the purpose of this Ordinance. Such conditions may include, but not necessarily be limited to:
 - (i) Modification of waste disposal and water supply facilities.
 - (ii) Limitation of periods of use and operation.
 - (iii) Imposition of operational controls, sureties, and deed restrictions.
 - (iv) Requirements for construction of channel modifications, dikes, levees, and other protective measures, provided such are approved by the Department of Natural Resources and are deemed the only practical alternative to achieving the purpose of this Ordinance.
 - (v) Floodproofing measures. Floodproofing measures shall be designed consistent with the flood protection elevation for the particular area, flood velocities, durations, rate of rise, hydrostatic and hydrodynamic forces, and other factors associated with the regulatory flood. The Board of Adjustment shall require that the applicant submit a plan or document certified by a registered professional engineer that the

floodproofing measures are consistent with the regulatory flood protection elevation and associated flood factors for the particular area.

(3) Appeals to the Court - Any person or persons, jointly or severally, aggrieved by any decision of the Board of Adjustment may present to a court of record a petition, duly verified, setting forth that such decision is illegal, in whole or in part, specifying the grounds of the illegality. Such petition shall be presented to the court within thirty days after the filing of the decision in the office of the Board.

11. Nonconforming Uses

: '

- A. A structure or the use of a structure or premises which was lawful before the passage or amendment of this Ordinance, but which is not in conformity with the provisions of this Ordinance, may be continued subject to the following conditions:
 - (1) If such use is discontinued for six (6) consecutive months, any future use of the building premises shall conform to this Ordinance.
 - (2) Uses or adjuncts thereof that are or become nuisances shall not be entitled to continue as nonconforming uses.
 - (3) If any nonconforming use or structure is destroyed by any means, including flood, it shall not be reconstructed if the cost is more than fifty (50) percent of the market value of the structure before the damage occurred, unless it is reconstructed in conformity with the provisions of this Ordinance. This limitation does not include the cost of any alteration to comply with existing state or local health, sanitary, building or safety codes or regulations or the cost of any alteration of a structure listed on the National Register of Historic Places, provided that the alteration shall not preclude its continued designation.
- B. Except as provided in 5.03-11 A (2), any use which has been permitted as a Variance shall be considered a conforming use.

12. Penalties for Violation

Violations of the provisions of this Ordinance or failure to comply with any of the requirements (including violations of conditions and safeguards established in connection with grants of Variances) shall constitute a misdemeanor. Any person who violates this Ordinance or fails to comply with any of its requirements shall upon conviction thereof be fined not more than \$500 or imprisoned for not more than 30 days. Each day such violation continues shall be considered a separate offense. Nothing herein contained shall prevent <u>Woodbury County</u> from taking such other lawful action as is necessary to prevent or remedy violation.

13. Amendments

The regulations and standards set forth in this Ordinance may from time to time be amended, supplemented, changed, or repealed. No amendment, supplement, change, or modification shall be undertaken without prior approval of the Department of Natural Resources.

ADOPTED AND PASSED by the Board of Supervisors of Woodbury County, Iowa

Dated this 5th day of <u>April</u> 2022.

THE WOODBURY COUNTY, IOWA BOARD OF SUPERVISORS:

Keith Radig, Chairman Jeremy Taylor, Vice Chairman

ATTEST

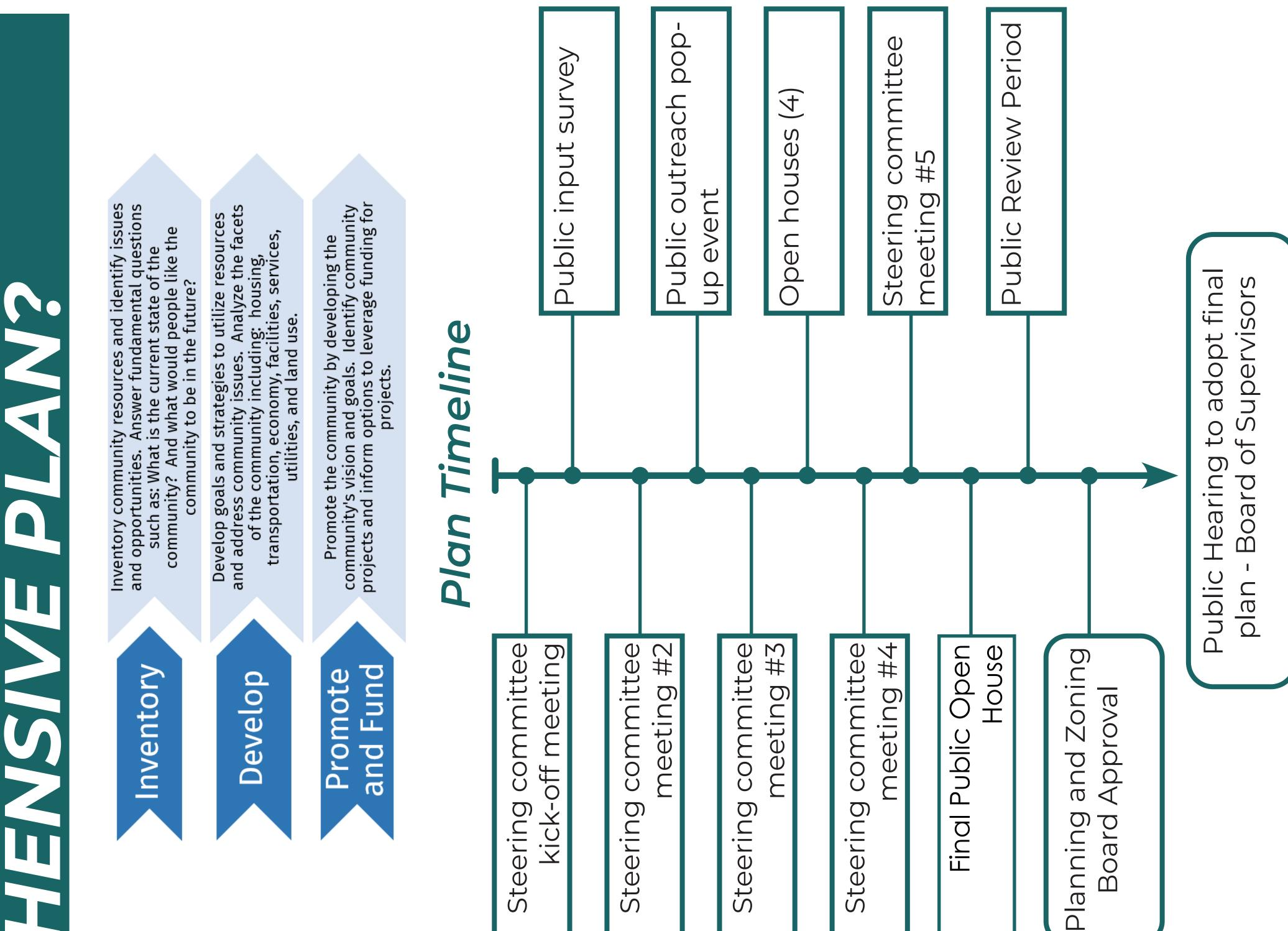
Patrick F. Gill, Woodbury County Auditor

Rocky De

Matthew Ung

Jus

Adoption Timeline Public Hearing & 1st Reading: March 22, 2022 2nd Reading: March 29, 2022 3rd Reading: April 5, 2022 Adopted: April 5, 2022 Effective: April 13, 2022



WHAT IS A COMPRENS

omprehensive olan is <u>not</u>:

nly planning tool used d, unchanging policy ng ordinance fic in scope e county

Draft Vision Statement

way that complements

and develop a **robust** supportive a diverse, agricultureσ provide

and a prosperous

Steering commi kick-off mee

Steering

Steering

Steering commi

A comprehensive plan is:	A CO A CO
 A vision for the future A decision-making guide: what goes where? A basis for policy Flexible and adaptive 	 A zoni A rigid Specifi by the or

Noodbury County is a place where:

- and enhances the County's character and upholds residents' rural character and a strong sense of community are shared; land development is managed in a ٠
 - economic development is rooted in ideals;

٠

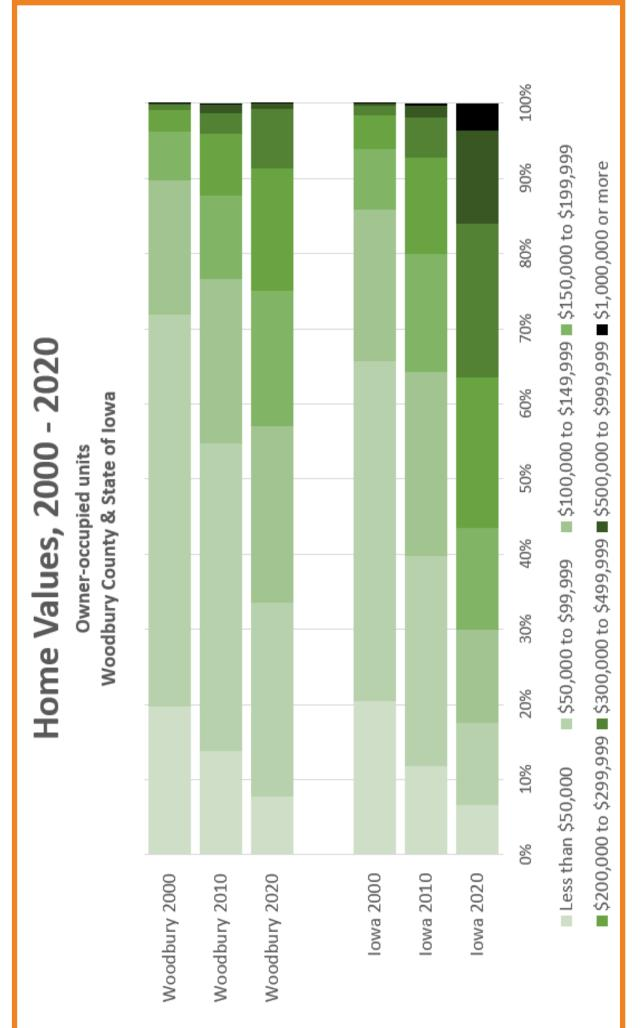
- based economy, focused on opportunities to grow and enhance and industry, environment for new enterprises, existing businesses workforce;
- conservation and **stewardship of natural resources** is a matter

•

- of pride and shared ownership; •
- demand for a **quality and affordable standard of living** is met; government exists to serve people and to protect the public

٠

- ensure to safety, and welfare health,
 - resilient future.



Expand access to safe, high-quality housing for all residents of Woodbury County.

- Direct funding toward the provision of high-quality, affordable housing options for vulnerable populations: low-income residents, seniors, and residents with disabilities.
 - Direct funding toward emergency shelters, housing, and social work services for homeless individuals living in the county.
 - Connect residents with funding opportunities that provide financial assistance for housing rehab.

Assist residents in the path from renting to becoming homeowners.

• Connect residents with information and resources that aid in the purchase of homes, such as down payment assistance grants for first time or low-income residents, and low-cost financial counseling. Particular care should be taken to reach out to residents of color and immigrant communities with these opportunities; providing resources, information, and support in residents' native language when applicable.

Goals

Improve the condition of existing hous stock to ensure homes are safe, efficient, a resilient.

- Provide rehabilitation assistance resources for holowners living in historic or outdated structures.
- Target outreach to minority and under-resourced comunities to ensure that information and resources a equitably distributed.
 - Target outreach to homeowners that may be impared by disasters, in need of septic system updates, le abatement, or other immediate safety concerns.

Increase the variety of housing options maximize affordability and availability for r

- Encourage flexible zoning to allow for home additic
 - Increase the quantity of high quality, affordable ren





of life to draw and retain families, employees, Work to enhance Woodbury County's quality and residents of all ages in the region.

- such Continue to invest in innovative improvements as recreation and entertainment opportunities.
 - ral features and historical resources to create enriching Build upon unique assets of the county, such as natucultural experiences for residents.
- Improve access to internet connectivity by investing in broadband infrastructure. •

portunities are equitably accessible to all residents regardless of race, age, sex, religion, Ensure that educational and economic opor ability.

- ate supports and resources for residents struggling Continue to identify and facilitate access to appropriwith poverty.
- dents, and those with disabilities, to identify barriers to educational access and provide appropriate services Work across jurisdictions and with underrepresented populations, such as people of color, low-income resiand support.
 - Actively market educational and job opportunities to underrepresented communities.

Encourage healthy lifestyles to maximize residents' quality of life.

- Support the expansion of health services such as clinics and exercise facilities in rural areas.
- Health Needs Assessment and Health Improvement Refer to the Siouxland District Health Department's Plan for guidance and consider the health and wellness impacts of all county activities, programs, and policies.
 Support education for regular wellness exams to in
 - crease early detection of serious illness.

opportunities, and financial information for residents Maintain partnership with lowa's West Coast Initiative to develop economic opportunities in the Siouxland County's economy, in support of small businomic activity nationwide, as well as larger Consider the development of alternative energy indus- Provide language supports for non-English speaking business owners, prospective business owners ,and employees where necessary. nesses which generate nearly half of all eco- Coordinate with city jurisdictions of Woodbury County to offer access to supportive resources, networking Encourage the diversification of Woodbury interested in starting a small business. try partnerships. enterprises. region. with for ly improve training opportunities for students to learn initia-þ **.** - LO Continually communicate with industry leaders to Work with local colleges and high schools to continualidentify emerging in-demand skills and qualifications. Coordinate across jurisdictions to assist in the marketin-demand skills necessary to support the region's in-Strategy (CEDS) Committee and refer to the CEDS document to ensure alignment with the goals and **b**a marketing Siouxland as a regional center food production and related agricultural Maintain Woodbury County's ACT® Work Ready C County's economy ing and promotion of the county's Certified Sites. Coordinate economic development initiatives the Comprehensive Economic Development Maintain core industries that are the development tives with regional priorities. economic Woodbury strategies there-in. dustry clusters. munity status. Coordinate bone of dustries.



Goals



Ζ

transportation projects for natural and cultural resources, and residents' health. Care should be taken to avoid or minimize these impacts.

- Work with the Siouxland Regional Transit System to promote public and shared transit opportunities to employers, such as vanpooling.
 - Partner with municipalities to develop carpooling lots where residents can leave vechicles during work hours.

Expand the network of multi-use trails in Woodbury County.

- Collaborate with the Woodbury County Conservation Board to maintain and expand the County trail system.
 Strive to make regional trail connections between the
 - Surve to make regional train commections between the trail systems of County and municipal parks.
 Align County trail plans with the vision, goals, strate-
- Align County trail plans with the vision, goals, strategies, and recommendations of the lowa Department of Transportation's Bicycle and Pedestrian Long Range Plan.

Maintain the quality and efficiency of high priority roadways, railways, water, and air services that are essential to the regional economy.

- Prioritize higher-volume roadways and those that are used to transport goods, such as farm to market routes, roadways along industrial and commercial corridors, and roadways connecting to intermodal facilities for rehabilitation and repair.
 - Encourage projects that increase efficiency, minimize congestion, and reduce energy expenditure.
- Consider life cycle costs in decision-making, taking into account the cost of maintaining new infrastructure in the long-term.
 - Where possible, prioritize improvement of existing systems over expansion of new infrastructure.
- Support the maintenance and expansion of commercial airline service in Sioux Gateway Airport.
- Support the establishment of additional barge terminals on the Missouri River where river conditions allow.
 Support efficient development of commercial and in-
 - Support efficient development of commercial and industrial operations in the Southbridge Interchange region.

NSPORTATION	 Consider the needs of all transportation users, especially those who have mobility limitations due to physical, intellectual, or developmental disability; age; income; or language barriers. Support the use of alternative modes of transportation with the installation of infrastructure such as bicycle footinition of infrastructure such as bicycle 	 facilities, sidewalks, trails, and greenways. Mitigate the environmental impacts of transportation projects while proactively seeking opportunities for long-term transportation sustainability investments. Take advantage of federal and state funding to expand infrastructure for electric vehicles throughout the county, including rural areas. Preserve scenic views, open space, and historic or cultural features along the Loess Hills National Scenic Byway. 	 Refer to the Environmental Mitigation Activities of the SRTPA Long Range Transportation Plan before and throughout all transportation planning and development activities. Collaborate with environmental stewardship organizations to determine the potential consequences of 	
	oridg-	iden- cing. idress idress ween ween ween idress idress idress idress idress idress idress idress idress ing.	oun- stem stem ilable es.	

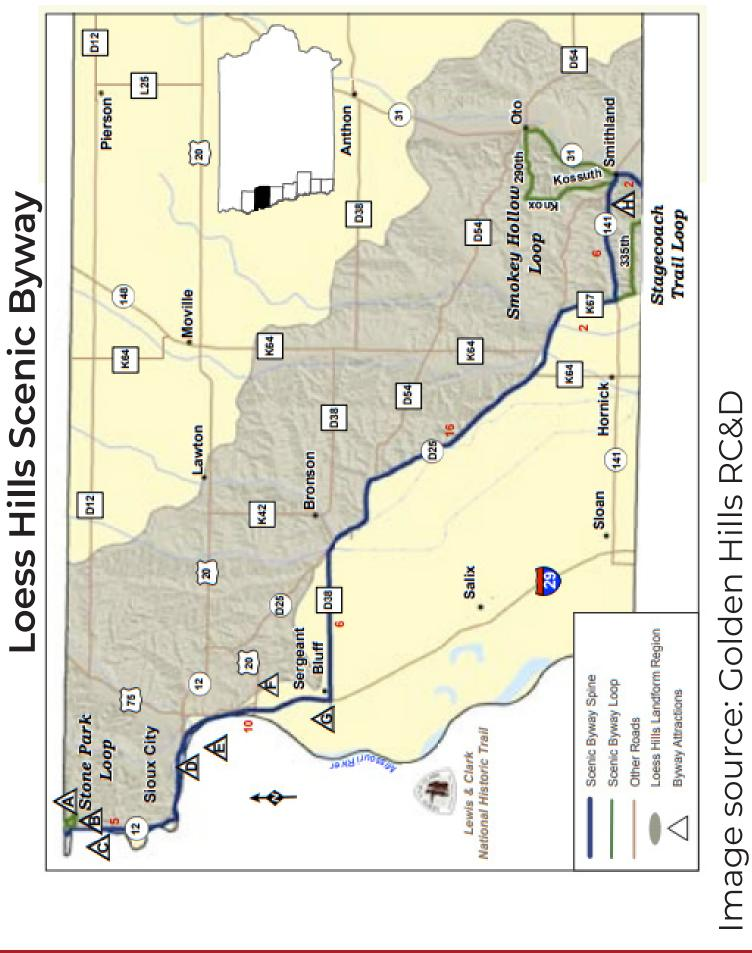
Goals

Prioritize user safety across all transportat modes in Woodbury County.

- Continually seek to improve safety for all transpo tion users.
 - Continue to rehabilitate or replace poorly-rated biles.
- Continue to work with lowa DOT and the public to id tify highways in need of maintenance or resurfacily
- Work with municipal and state jurisdictions to add sources of frequent traffic incidents.
- Provide safety-enhancing infrastructure dedicated bicyclists and pedestrians to reduce conflicts betwee these users and vehicles.
 - Seek funding for railroad crossing safety impr ments.
- Incorprate principles of the Federal Highway Admited tration's Safe System Approach into roadway designables of the Federal Highway Admited tration.

reduce crash frequency and severity. Ensure equitable access to Woodbury Col ty's transportation system for all residents

 Promote the Siouxland Regional Transit Syst throughout the county, making information availa in Spanish and other frequently-spoken languages



source: M

Φ

mag

- Coordinate across regional jurisdictions to improve access to recycling services in rural areas.
- and best practices provided by the lowa Department of Implement and encourage the utilization of programs Financial and Business Assistance (FABA) department. Natural Resources'
 - and Consider results of the lowa Statewide Waste Characterization Study in goal setting and when planning the creation or expansion of waste management services

programs

Expand the network of public electric vehicle charging stations to rural Woodbury County.

- Continue work with other local, regional, and state lead-
 - Apply for federal and state funding for rural electric vehiers to develop an electric vehicle infrastructure plan. cle infrastructure



partment of Natural Resources to mitigate nonpoint goals and strategies outlined in lowa's Nonpoint Source Management Plan and collaborate with the lowa Desource water pollution.

Encourage practices that increase water efficiency amongst County residents, commercial establishments, institutions, and municipal utilities.

- Encourage the use of strategies and best practices outficiency planning and conservation workbook, Waterlined in the lowa Association of Municipal Utilities' ef-Wise.
- Adopt water saving practices in County buildings.

access for rural Woodbury **County residents.** Improve internet

ing to improve broadband infrastructure in rural areas. Take advantage of federal and state sources of fund-

cellular service in rural Woodbury Expand County.

 Coordinate with telecommunications companies to address areas with poor reception

Promote waste reduction and recycling practices.

- Encourage and educate on innovative initiatives such as community composting, yard waste disposal, in-stitution-level waste reduction plans (government, schools, festivals, event spaces), and repurpos-ing,
 - Reduce and enforce illegal dumping in rural Woodrepairing/borrowing/trading used items.
- Provide education on handling and disposal of trees bury County.
 - Coordinate across jurisdictions to address waste management gaps identified in the 2020 Municipal Solid and brush.
 - Waste (MSW) Satisfaction Survey that was distributed in development of the Woodbury County Area Solid Waste Agency's Comprehensive Plan.
- Participate in the State of Iowa's Solid Waste Environmental Management Systems (EMS) program.
 - the

Goals

Expand upon publicly available information on the Woodbury County website.

- Electronically publish up-to-date planning documents, meeting information, and maps for all county departments.
- Share County data in a downloadable, practical format. efficiency for residential, industrial consumers energy Woodbury County. commercial, and Encourage

2.

sessment programs available through MidAmerican Bring awareness to energy efficiency incentive and as-Energy and Woodbury County REC.

rgy ene **.** Support technological advances production.

 Work with energy providers to diversify and expand energy sources.

Ensure safe drinking water for all rural Woodbury County residents

- free Provide educational materials about the importance of regular well inspections and bring awareness to
 - Maintain compliance with state and federal standards well inspections offered by the county for community water systems

Protect ground and surface water from c tamination.


- Seal and regularly inspect wellheads that are no ger in use.
 - Provide resources and information to rural residents about septic system maintenance.
 - fer process for septic system inspection when selling Provide information to realtors about the time of transproperties.
- ani-Connect farmers and ranchers with technical assistance and resources for preventing fertilizer and mal waste runoff.
 - Encourage the use of green infrastructure for stormwater management where water carrying concentrat-
 - with Align County Conservation Board actions ed contaminants is likely to be intercepted.

Strive to offer the most efficient, cost-effective, and user-friendly community services as possible.

- Improve digital operations to maximize accessibility and the availability of public information and data.
 - Streamline service delivery and operations.
 Provide adequate police, fire, and emergency management services for all Woodbury

cy management services for all wood County residents.

- Maintain cooperative agreements (28E) for emergency and public safety services.
 - Encourage frequent training opportunities for all emergency service providers.
- Ensure adequate funding for emergency response activities.



 their programming and scope of work. Improve the functionality and visibility of county-owned river access points. Prioritize water quality and river restoration initiatives Pursue opportunities to develop water trails throughout the county. Develop a countywide trail program connecting communities with one another and the county park net- 	 work. Evaluate the condition and availal cabins and park shelters. Increase access to family-fandural opportunities i and cultural opportunities in courage cooperation and reso nearby towns to create and expression opportunities for rura Expand community education of dents of rural Woodbury County gion's historical, cultural, and nation opportunal, and nation option is historical, cultural, and nation option is historical. 	<image/>
vices dbury	d out- vices i, and i, and i and i and i and i and i and i and i and i and i and i and i andi	


Goals

Expand access to health services through rural Woodbury County.

- Work with the Siouxland District Health Departm to expand access to preventative health care servi in rural communities.
 - Continue to market the services of the Siouxland trict Health Department widely across rural Woodb County.
 - Evaluate emergency medical response times and comes for rural residents to identify how these servican be improved.
- Continue partnering with the Rolling Hills Commuty Services Region for mental health, disabilities, crisis care services.
- Refer to the Siouxland District Health Departme Health Needs Assessment and Health Improvem Plan for guidance.

Provide more opportunities for outdoor reation activities.

 Maintain the current activities of the Woodbury Co ty Conservation Board and support the expansion



 Provide resources for farmers to adopt best memogement practices such as non-till methods and cover crops, to reduce nutrient loads entering vaterways as non-point source pollu-tion. Refer to the lowa Nutrient Reduction Strategy, and programs of the USDA's National Resources Conservation Service for farmers in need of assistance. Continue sensible satiring policies. Limit the density of properties requiring individual septic systems, maintain stringent standards for system inspections, and provide resources for homeowners to assist in maintaining these systems. Limit the density of properties requiring individual septic systems, maintain stringent standards for system inspections, and provide resources for homeowners to assist in maintaining these systems. Enducate and chemical use. Limit the density of properties requiring individual septic systems, maintain stringent standards for system inspections, and provide resources of pollution. Eadecate and chemical use. Eadecate and chemical use. Enducate and provide resources of the lowa inspections, and provide resources of pollution. Enducate and spicterion program that provides and planting untrate-remediating plants near active wellhead. Maintain safe distances between industrial land use. Maintain safe distances between industrial activities, such as throughout the ural county. Support landowners' individual choices to implement thereing and uses. Support landowners' individual conces in woodbury County. Support landowners' individual conces of interate-remediation counces of infrastructure to ensure that an orsidential, communities are impacting and uses. Support landowners' individual conces of int
Limit urban spraw and maintain the rural charter of Woodbury County. Prioritize the rehabilitation of existing housing stock and infill development before building on previous. Vundeveloped land. Vinnetter development to interchanges or to velopment. Inini interstate development to interchanges or to within city jurisdictions to preserve agricultural land maintain scenic views of the Loss of
ons for ement vrotect vrotect vrotect intation intation intation open open open open open open sis Hills. ores to ocure- sis Hills. on their in- sitrails, nd the



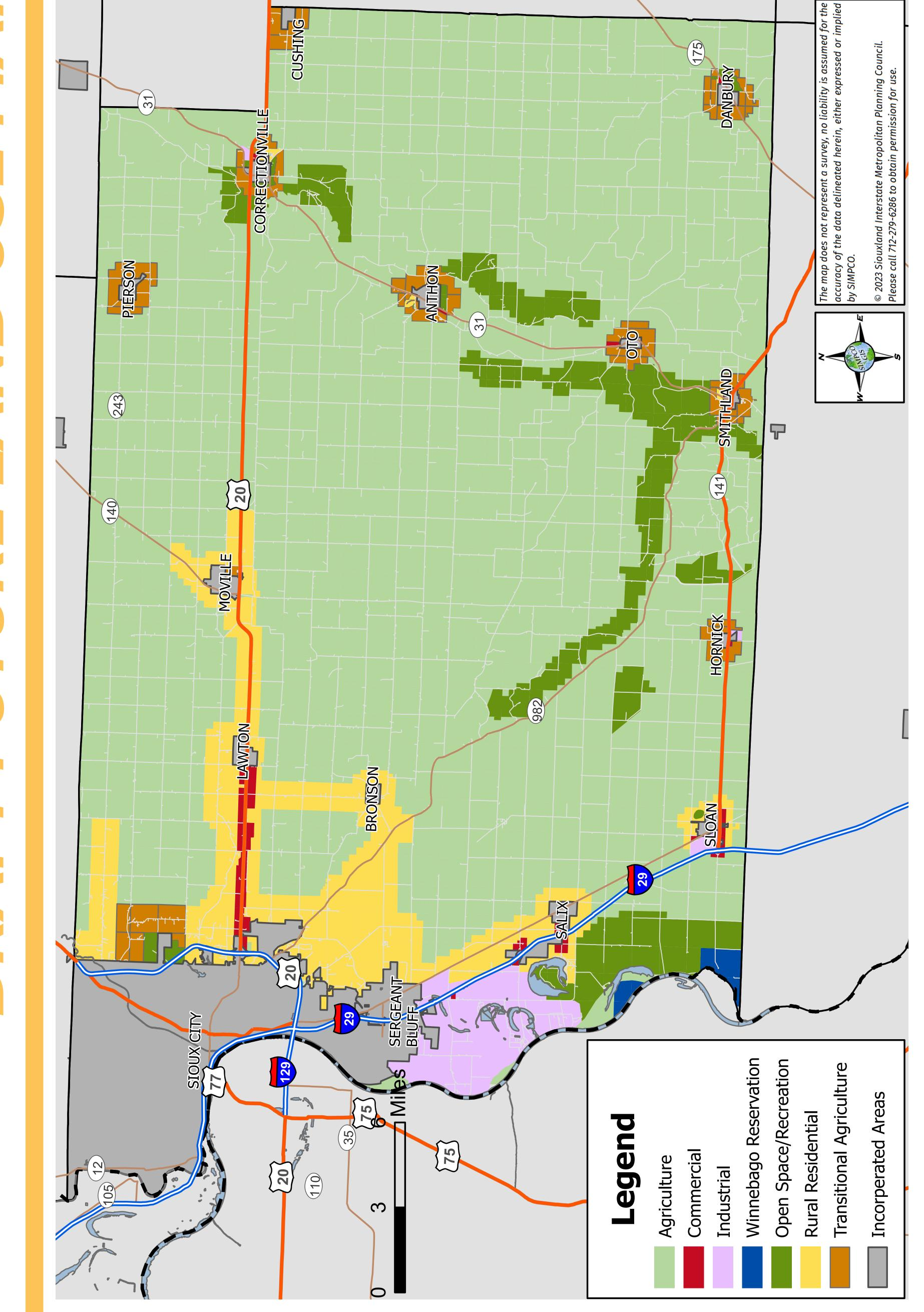
Goals

Support sustainable agricultural practices.

- Ensure compliance with lowa state code provision agriculturally-zoned property.
- Promote the use of agricultural best managem practices to reduce soil and fertilizer runoff, prot water quality, and manage animal waste.
- Encourage participation in federal incentive progra that pay farmers and ranchers for the implementat of conservation best practices.
 - Consider the use of sliding scale zoning to prevent fragmentation of large tracts of farmland.
- Advocate for the preservation of agriculture in url fringe areas not identified in the future land use n for urban growth.
 - Connect small and mid-sized farm businesses with cession planning resources and technical assistan
- Create a roundtable of farmers and local agricult businesses to voice concerns and needed resource maintain sustainable business operations.
- Advocate for the adoption of local food purchas policies that support public and institutional procu ment from small and mid-sized local farmers.

Preserve environmentally sensitive lands.

- Consider the manner in which environmentally sitive lands are developed, including wetlands, floplains, prime agriculture, wildlife habitat, and o space for recreation.
 - Encourage communication and cooperation betw environmental advocates and landowners related development of sensitive land.
 Strand han arotion control policies and arada and
- Strengthen erosion control policies and grade and cavation limitations for development in the Loess H
 Encourage landowner participation in federal con vation easement programs that provide financial centives for safeguarding natural resources on t
- property.
 Continue adding to the county's network of parks, tr and campgrounds.
 - Coordinate across jurisdictions to address litter and dumping of waste.



must occur on any indenote current or future zoning. It does dividuals' property. Please note: A land use map does NOT NOT dictate what

use map is to illustrate future development The purpose of a land expected and desired patterns. a community's vision for the future broadly guides the density, character, and location of land lt is that USes.

by the map include Land uses illustrated space, and residential cial, agricultural, open commerindustrial, activities.



Ensure residents' access to safe, healthy, and efficient homes that are prepared to withstand increasingly frequent severe and unpredictable

- weather.
- Promote the use of healthy and safe building materials, high indoor air quality, and environments free of pests, radon, mold, and other health hazards.
- Encourage energy- and water- efficiency in home retrofit projects and new construction and the use of onsite renewable energy systems.
 - Provide information about how to protect homes from flooding in preparation for increasingly frequent heavy rain events.



 DISASTIER RESPONSE DOVERY, AND RESILIE Gode 29c. Ensure adequate funding to maintain a high level of emergency operations within the County. Continue supporting the Siouxland District Health Department in their mission to lead a "collaborative effort to build a healthier community through improved access to health Services, education and disease prevention." Continue Woodbury County Emergency Management and Emergency Services Departments' partnership and participation in the Service Area 3 Health Community through improved access to health services, education and disease prevention." Support the implementation of the Siouxland District Health Department's Community Health Improvement of the Department's Partnership and participation in the Service Area 3 Healthcare colling. Support the implementation of the Siouxland Community Health Improvement Plan for the Siouxland Community developed from the three-year Community Health Needs Assessment for the Siouxland Community developed from the three-year Community Health Needs Assessment of the Elevent of a natural or public health disaster. Ensure reliable internet and telecommunications services to developed from the three-year Community Health Needs Assessment for the Siouxland Community developed from the three-year Community Health Needs Assessment for the Siouxland Community Health Needs Assessment for the Siouxland Community Health Improvement Plan for the Siouxland Community developed from the three-year Community Health Needs Assessment for the Siouxland Community Health Improvement Plan for the Siouxland Community developed from the three-year Community Health Needs Assessment for the Siouxland Community Health Needs Assessment on the three-year Community Health Needs Assessment for the Siouxland Community Health Needs Assessment for the Siouxland Community Health Needs Assessment for the Siouxland Community Health Needs Assessest to the sist

Coordinate disaster response, recovery and re iency efforts among jurisdictions, county, sta and federal agencies.

- Foster interagency agreements to bolster respond not recovery to emergency and disaster events encourage resource sharing.
 - Keep open lines of communication between Coldepartments and surrounding jurisdictions and conties.
- Work with State and Federal officials in preparatio and response to disaster declarations and subsequisaster relief efforts.

Encourage passive development within 100 floodplain areas.

- Work to ensure that developed areas within floodpl are safe and secure.
- Take advantage of state and federal programs desig to aid, relocate, or demolish properties within highflood areas when necessary.
 - Consider site plan design, best building practices, federal standards when development within a flo plain occurs.

Support the County Emergency Management and Emergency Services Departments' mission to provide the most efficient services to Woo bury County and to mitigate against, prepare 1

- Work to complete the Woodbury County action it
- Work to complete the Woodbury County action it identified in the 2020 Regional Hazard Mitigation F and future approved plans.
 - Coordinate and participate in training exercises w in the region to strengthen response to and reco from emergencies.
 - Work to educate the public on disaster preparedr recovery, and resiliency.
- recovery, and resiliency.
 Continue participation in the Local Emergency N agement Commission for the region.
 - Employ and update the Woodbury County Joint Er