2455075 - Rmt 105

PERMIT FOR USE OF COUNTY ROAD/HIGHWAY RIGHT-OF-WAY FOR OVERHEAD AND/OR BURIED UTILITIES ACCOMMODATION

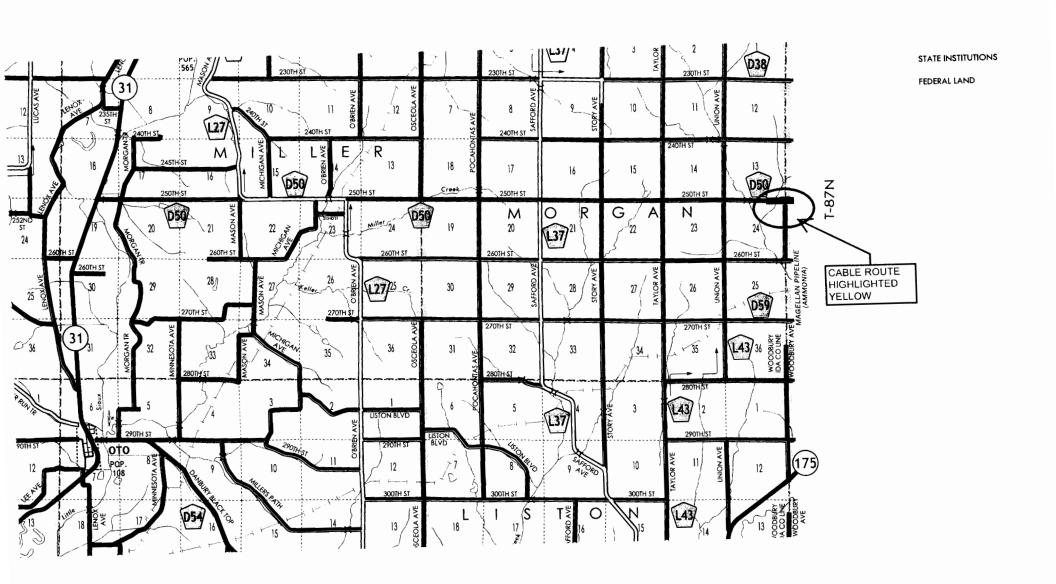
REQUEST BY APPLICANT:


Name Frontier Communications		Highway D50
		Township Morgan
Address 622 1st Ave N., Fort Dodge,	IA 50501	City of
Office Phone 435-623-6675	Local Phone	Section: ¼ of ¼ Sec
Type of Utility Installation Fiber	optic telecommunications cable and equip	ment T N, R W
Plans Prepared By Mid-State Consu	tants, Josh Weimer (jweimer@mscon.com	O Copy Enclosed X Yes No
Map Showing Location Enclosed	d_XYesNo	
Utility Location isX	cross right-of-way	× parallel to right-of-way
	overhead	x underground
Proposed Method of Installation	 I	-
tunnel	suspend on poles	cased
× jack & bore	suspend on tower	rs trench
open cut	× plow	
and made a part thereof. Applicant is t Engineer, 759 E. Frontage Road, Movill	o complete in triplicate and send all cop	
(Signature of Authorized Utill	• •	
	Da	te 8/17/20
PERMIT APPROVAL BY PERMITTIE The forgoing application is hereby appr Applicant with all provisions and condit By (Signature of Woodbury County)	roved and permit issued by the Permitti tions stated herein and on the reverse si Tit Board Chairman)	te 8-25-20
By Signature of Woodbury Cou	nty Engineer) Da	te 8-25-2020
Permittee must either bor culverty Cables may	nut be placed above co.	and the end of all cross road and drainage structures.

Permit Provisions and Conditions of Issuance

The County and/or the County Board of Supervisors will not be charged with any responsibility for damages to the Applicant's property occasioned by any construction or maintenance operations on said county roads, including new or additional right-of-way acquired in connection therewith, subsequent to the building of the Applicant's facilities. The Board will endeavor to give the Applicant sufficient notice of any proposed construction or maintenance work, on either existing or newly acquired right-of-way that is likely to expose, cover up, or disturb any facilities belonging to the Applicant, in order that the Applicant may arrange to protect the facilities. The Board will inform contractors, and others working on the job of the location of the facilities so that reasonable care may be taken to avoid damaging the facilities, however the County and the Board of Supervisors will assume no responsibility for failure to give such notice.

- 2. The Applicant shall take all reasonable precaution during the construction of said facilities to protect and safeguard the lives and property of the adjacent property owners and the traveling public and shall save the County and the Board of Supervisors harmless of any damages or losses that may be sustained by adjacent property owners and the traveling public on account of such construction operations.
- 3. Operations in the construction and maintenance of said facilities shall be carried on in such a way as to not interfere with, or interrupt traffic on said roads. However, should the performance of work called for in this permit in any way interfere with or obstruct traffic on said roads, the Applicant shall provide the necessary flagmen as required by the Statutes when one-way traffic is involved and/or otherwise mark said work so as to protect the traveling public.
- 4. The Applicant shall hold the County and the Board of Supervisors harmless from any damages that may result to said highway because of the construction or maintenance of said facilities and shall reimburse the County or the Board of Supervisors for any expenditures that the County or the Board of Supervisors may have to make on said roads on account of replacement of surfacing gravel and bridge and culvert repairs.
- 5. Applicant shall lay, construct, operate and maintain said facilities so as not to interfere with natural drainage of the road and so as not to interfere with the construction or maintenance of said roads. When buried cable or wire lines are to be placed lengthwise with the roadway, they shall be placed in the County road shoulder or ditch near the toe of the fore-slope and parallel to centerline of roadbed at a depth of three (3) to four (4) feet by using specially designed plows or by trenehing, whichever is appropriate. Plow slots and trenches shall be repacked as necessary to restore the disturbed area to its original condition. For buried line crossings of roadways not paved, an open trench may be dug and the lines placed therein, and the trench back-filled over the lines. Buried line crossings on paved roadways, lines may be placed through the sub-grade by jacking, or by boring a hole just large enough to take the lines; or if the County Engineer approves, a tunnel may be dug through and the cable or wire lines placed therein. All backfill of tunnels and trenches shall be thoroughly compacted in layers of 6" or less in depth. Back-filling of trenches within the right-of-way by not under the traveled roadway shall be tamped sufficiently to avoid settlement. When crossing an existing roadway, all buried facilities shall be placed a minimum of three (3) to four (4) below the bottom of the existing adjacent ditches. Overhead lines, where practical, shall be placed adjacent to and with two (2) feet of the Road/Highway Right-of-Way Line.
- 6. The Applicant will at any time subsequent to placing the facilities, and at the Applicant's expense, relay, replace, alter, change, reconstruct, or relocate its overhead and/or buried facilities and appurtenances thereto as may become necessary to conform to new grades, alignment, or widening right-of-way, resulting from maintenance or construction operations by the County Board of Supervisors irrespective of whether or not additional right-of-way is acquired in connection with such road improvements. The Applicant agrees to do this within ninety (90) days written notice from the Board of Supervisors, and without cost to the County. If the Applicant is unable to comply within said ninety (90) days, the Board of Supervisors may cause the work to be done and the Applicant will pay the cost thereof upon receipt of statement.
- 7. All work shall be done in a workmanlike manner; the surrounding ground, slopes, and ditch bottoms shall be reshaped to conform to the area and left in a neat condition satisfactory to the County Engineer. All areas where sod has been damaged or destroyed shall be reseeded.
- 8. The Applicant shall notify the County Board of Supervisors at least forty-eight (48) hours in advance of the Applicant's intention of starting work covered by this permit on the road right-of-way. Said notice shall be in writing to the County Engineer.
- 9. Applicant, its' successors, grantees and assigns shall and hereby agrees to assume all responsibility, risks and liabilities for all accidents and damages that may occur to persons and/or property on account of the work done under this permit, and to this end, indemnify and hold the County and all authorized representatives thereof harmless from any and all claims, damages, losses, and expense including judgements, costs and including attorney's fees, for personal injuries (including death) or property damage arising or resulting from the activities of the Applicant in connection herewith, now and at all times in the future.
- 10. It is understood that this permit is issued only insofar as Woodbury County has jurisdiction and does not presume to release the Applicant from fulfilling any existing statutes relating to the installation, construction and operation of said facilities.
- 11. It is further understood that the facilities covered by this permit shall be constructed or installed within one (1) year after the date of approval of this permit, unless otherwise extended in writing by Woodbury County.
- 12. Engagement in the operations as herein applied for by the Applicant shall be considered and constitute an acceptance of all the terms and conditions herein set forth.





q۲	UNIT	DESCRIPTION	QTY	UNIT	DESCRIPTION
1600	BFO	TOTAL FIBER			
1250	P51B	PLOW (36")			
1250	P51E	X DEPTH (6")			
350	P59A	BORE TOTAL			
350	P43C	PLACE FIBER IN CONDUIT			

CONSTRUCTION NOTES:
- FOLLOW ALL CITY, COUNTY AND/OR STATE GUIDELINES
FOR CONSTRUCTION AND TRAFFIC CONTROL

OTHER UTILITIES ARE PRESENT

- LOCATE ALL UTILITIES PRIOR TO EXCAVATION
- ALL FIBER CABLES SHALL BE BURIED A MINIMUM OF 42"
 ALL COPPER CABLES SHALL BE BURIED A MINIMUM OF 36"
- ALL CULVERT / WATERWAY CROSSINGS SHALL BE BORED
- BORE 36" BELOWALL CULVERTS
- SINGLE CABLE BORES SHALL BE PLACED IN A 1-1/4" CONDUIT DUAL CABLE BORES SHALL BE PLACED IN A 2" CONDUIT





ofter: LMECHAM .ast accessed: 08/03/20

1:20 PM Prepared By:
CONSULTANTS

NOTES:

UTILITY LOCATIONS ARE APPROXIMATE. CONTRACTOR RESPONSIBLE FOR EXACT LOCATION.


CONTACT: JASON MCEVERS 217-836-9352

2020	CAF	II

BATTLE CREEK Serving Area:

REMOTE 015

19NW1/4 IDA IA888 2455075 015-07 Job Order: 1" = 100' Const. Sheet:



QTY	UNIT	DESCRIPTION	QTY	UNIT	DESCRIPTION
320	BFO	TOTAL FIBER (BFO48)			
1	P61D	PEDESTAL LRG			
160	P51B	PLOW (36")			
160	P51E	X DEPTH (6")			
40	P59A	BORE TOTAL			
40	P43C	PLACE FIBER IN CONDUIT			
20	P55A	BACKHOE	1	1	*
8	L30A	HOURLY SPLICING FIBER			

CONSTRUCTION NOTES:
- FOLLOW ALL CITY, COUNTY AND/OR STATE GUIDELINES FOR CONSTRUCTION AND TRAFFIC CONTROL

OTHER UTILITIES ARE PRESENT

- LOCATE ALL UTILITIES PRIOR TO EXCAVATION
- ALL FIBER CABLES SHALL BE BURIED A MINIMUM OF 42" - ALL COPPER CABLES SHALL BE BURIED A MINIMUM OF 36"
- ALL CULVERT / WATERWAY CROSSINGS SHALL BE BORED
- BORE 36" BELOW ALL CULVERTS
- SINGLE CABLE BORES SHALL BE PLACED IN A 1-1/4" CONDUIT DUAL CABLE BORES SHALL BE PLACED IN A 2" CONDUIT





lename: DB-09

Drafter: LMECHAM ost occessed: 08/03/20

ECONSULTANTS



UTILITY LOCATIONS ARE APPROXIMATE.
CONTRACTOR RESPONSIBLE FOR EXACT LOCATION.

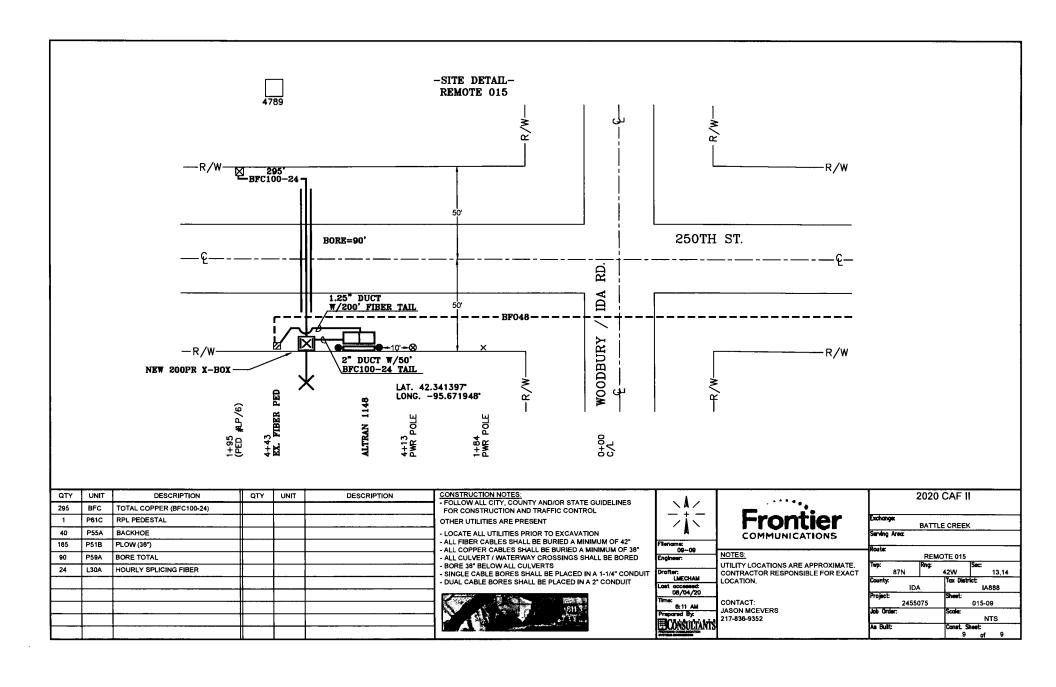
CONTACT: JASON MCEVERS 217-836-9352

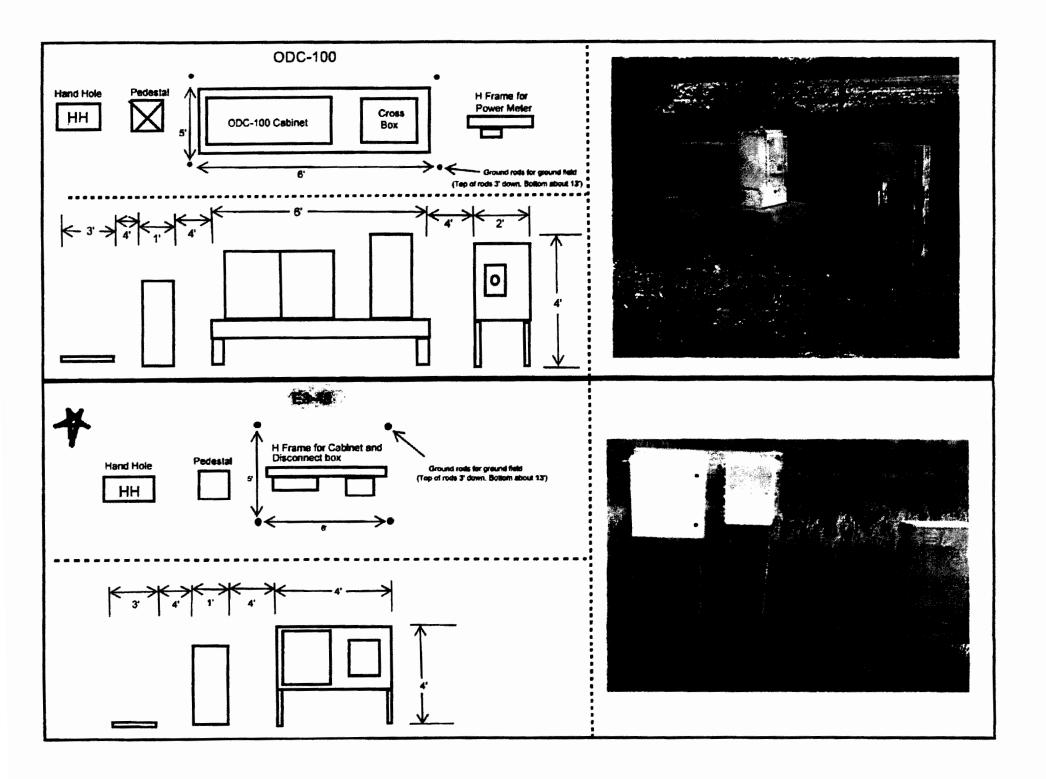
2020 CAF I	1

BATTLE CREEK

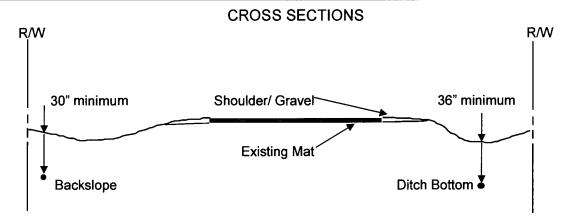
REMOTE 015 42W

24NE1/4 Project: 015-08 Job Order: 1" = 100" As Built:

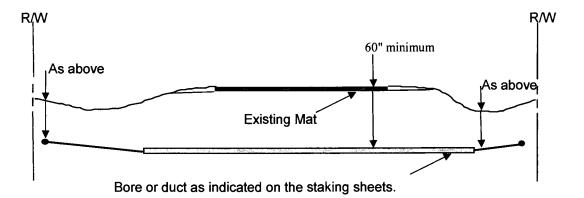




TYPICAL INFORMATION REQUIRED FOR HIGHWAY PERMIT APPLICATION



Typical depth(s) of longitudinal facilities occupying highway right-of-way.



Typical depth(s) of perpendicular facilities occupying highway right-of-way.

Notes: The distances from centerline are indicated on the staking sheets (plan views) for the areas involved with construction. See the Key Map for general locations of construction corridors. Clean up for the construction process will commence immediately and be completed no later than 10 working days later. Depths reflect *minimums* for copper and fiber cables. Actual placement depths may vary depending on contract requirements.

Town:	Range:	Section(s):	
Company request	ting permit:		