9-1	19-1
'	
	10

		1		1.2	1	Y	4	8	ŧ.,		1	1	3400	-	
Voodbury	County	A	e	rr	n	it	N	0		2	0		1	177	Y
1	VI U	V	2	L	15	21	1	i.		U	U	C		11	Т

## PERMIT FOR USE OF COUNTY ROAD/HIGHWAY RIGHT-OF-WAY FOR OVERHEAD AND/OR BURIED UTILITIES ACCOMMODATION

١

### **REQUEST BY APPLICANT:**

# 2017 OCT 11 RM 8 10

PATRICK F GILL

Name_McLeod USA Telecom Servi	Highway Township					
Address 11101 Anderson Drive Suite 100 L	ittle Rock, AR 72212	City of				
Office Phone 501-748-5940	Local Phone 641-231-6540	Section: <sup>1</sup> / <sub>4</sub> of <sup>1</sup> / <sub>4</sub> Sec				
Type of Utility InstallationTelecom	unications	T N, R W				
Plans Prepared By Randy Halbrook		Copy Enclosed × Yes No				
Map Showing Location Enclosed	× Yes No					
Utility Location is	cross right-of-way	parallel to right-of-way				
	_overhead	× underground				
Proposed Method of Installation						
tunnel	suspend on poles	cased				
jack & bore	suspend on towers	trench				
open cut	plow	WO #707472861				
Estimated Starting Date 9/18/20	D17 Estimated Restor	ation Date 9/21/2017				

The Applicant understands and agrees that the permitted work shall comply with all permit provisions and conditions listed on the reverse side hereof, and special provisions listed below or attached hereto, and any and all plans, details, or notes attached hereto and made a part thereof. Applicant is to complete in triplicate and send all copies including plans and maps to Woodbury County Engineer, 759 E. Frontage Road, Moville, IA 51039. One executed copy will be returned to the Applicant.

By <u>Marykatherine Kotch</u> (Signature of Authorized Utility Representative)

Title Analyst II- Engineering Support

Date \_\_\_\_\_\_\_\_\_

Marykatherine Kotch

PERMIT APPROVAL BY PERMITTING AUTHORITY

The forgoing application is hereby approved and permit issued by the Permitting Authority subject to full compliance by the Applicant with all provisions and conditions stated herein and on the reverse side hereof and all attachments hereto.

(Signature of Woodbury County Engineer) By

**Other Special Provisions:** 

Title_	Cheirman	
Date _	9-26-17	
	~ ~ ~	

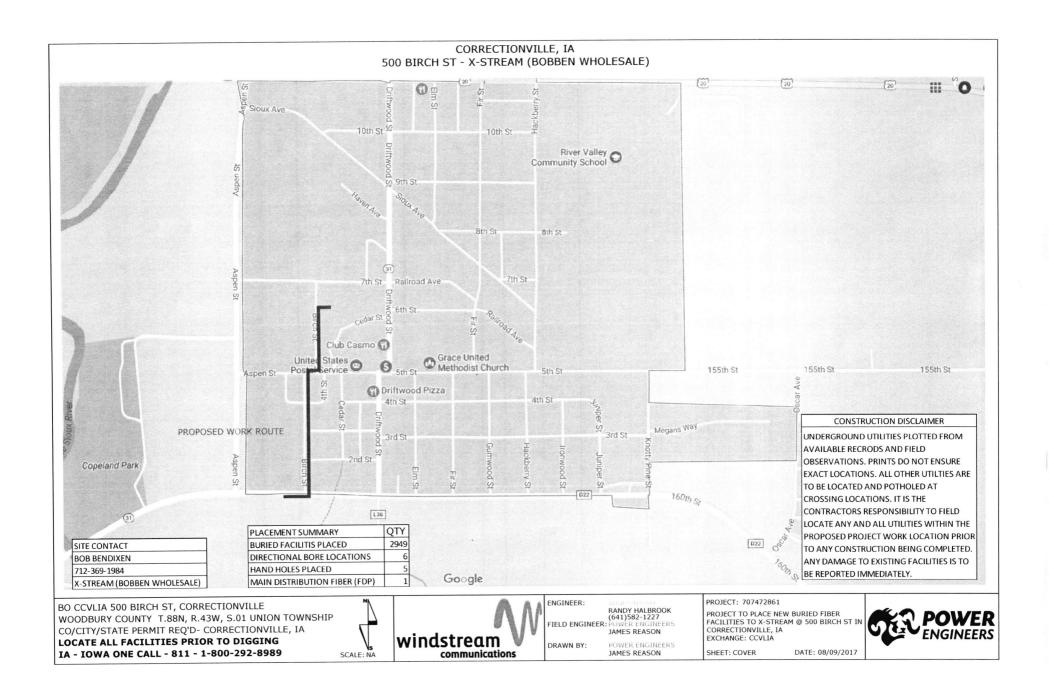
Title County Engineer Date <u>7-26-2017</u>

Permit Provisions and Conditions of Issuance

The County and/or the County Board of Supervisors will not be charged with any responsibility for damages to the Applicant's property 1. occasioned by any construction or maintenance operations on said county roads, including new or additional right-of-way acquired in connection therewith, subsequent to the building of the Applicant's facilities. The Board will endeavor to give the Applicant sufficient notice of any proposed construction or maintenance work, on either existing or newly acquired right-of-way that is likely to expose, cover up, or disturb any facilities belonging to the Applicant, in order that the Applicant may arrange to protect the facilities. The Board will inform contractors, and others working on the job of the location of the facilities so that reasonable care may be taken to avoid damaging the facilities, however the County and the Board of Supervisors will assume no responsibility for failure to give such notice.

Approved 1/19/99

- 2. The Applicant shall take all reasonable precaution during the construction of said facilities to protect and safeguard the lives and property of the adjacent property owners and the traveling public and shall save the County and the Board of Supervisors harmless of any damages or losses that may be sustained by adjacent property owners and the traveling public on account of such construction operations.
- 3. Operations in the construction and maintenance of said facilities shall be carried on in such a way as to not interfere with, or interrupt traffic on said roads. However, should the performance of work called for in this permit in any way interfere with or obstruct traffic on said roads, the Applicant shall provide the necessary flagmen as required by the Statutes when one-way traffic is involved and/or otherwise mark said work so as to protect the traveling public.
- 4. The Applicant shall hold the County and the Board of Supervisors harmless from any damages that may result to said highway because of the construction or maintenance of said facilities and shall reimburse the County or the Board of Supervisors for any expenditures that the County or the Board of Supervisors may have to make on said roads on account of replacement of surfacing gravel and bridge and culvert repairs.
- 5. Applicant shall lay, construct, operate and maintain said facilities so as not to interfere with natural drainage of the road and so as not to interfere with the construction or maintenance of said roads. When buried cable or wire lines are to be placed lengthwise with the roadway, they shall be placed in the County road shoulder or ditch near the toe of the fore-slope and parallel to centerline of roadbed at a depth of three (3) to four (4) feet by using specially designed plows or by trenching, whichever is appropriate. Plow slots and trenches shall be repacked as necessary to restore the disturbed area to its original condition. For buried line crossings of roadways not paved, an open trench may be dug and the lines placed therein, and the trench back-filled over the lines. Buried line crossings on paved roadways, lines may be placed through the sub-grade by jacking, or by boring a hole just large enough to take the lines; or if the County Engineer approves, a tunnel may be dug through and the cable or wire lines placed therein. All backfill of tunnels and trenches shall be tamped sufficiently to avoid settlement. When crossing an existing roadway, all buried facilities shall be placed a minimum of three (3) to four (4) below the bottom of the existing adjacent ditches. Overhead lines, where practical, shall be placed adjacent to and with two (2) feet of the Road/Highway Right-of-Way Line.
- 6. The Applicant will at any time subsequent to placing the facilities, and at the Applicant's expense, relay, replace, alter, change, reconstruct, or relocate its overhead and/or buried facilities and appurtenances thereto as may become necessary to conform to new grades, alignment, or widening right-of-way, resulting from maintenance or construction operations by the County Board of Supervisors irrespective of whether or not additional right-of-way is acquired in connection with such road improvements. The Applicant agrees to do this within ninety (90) days written notice from the Board of Supervisors, and without cost to the County. If the Applicant is unable to comply within said ninety (90) days, the Board of Supervisors may cause the work to be done and the Applicant will pay the cost thereof upon receipt of statement.
- 7. All work shall be done in a workmanlike manner; the surrounding ground, slopes, and ditch bottoms shall be reshaped to conform to the area and left in a neat condition satisfactory to the County Engineer. All areas where sod has been damaged or destroyed shall be re-
- 8. The Applicant shall notify the County Board of Supervisors at least forty-eight (48) hours in advance of the Applicant's intention of starting work covered by this permit on the road right-of-way. Said notice shall be in writing to the County Engineer.
- 9. Applicant, its' successors, grantees and assigns shall and hereby agrees to assume all responsibility, risks and liabilities for all accidents and damages that may occur to persons and/or property on account of the work done under this permit, and to this end, indemnify and hold the County and all authorized representatives thereof harmless from any and all claims, damages, losses, and expense including judgements, costs and including attorney's fees, for personal injuries (including death) or property damage arising or resulting from the activities of the Applicant in connection herewith, now and at all times in the future.
- 10. It is understood that this permit is issued only insofar as Woodbury County has jurisdiction and does not presume to release the Applicant from fulfilling any existing statutes relating to the installation, construction and operation of said facilities.
- 11. It is further understood that the facilities covered by this permit shall be constructed or installed within one (1) year after the date of approval of this permit, unless otherwise extended in writing by Woodbury County.
- 12. Engagement in the operations as herein applied for by the Applicant shall be considered and constitute an acceptance of all the terms and conditions herein set forth.



#### UNIT BREAKDOWN PER SHEET

UNIT SUMMARY - BO CCVLIA 500 BIRCH ST, CORRECTIONVILLE									
UNIT DESCRIPTION	UNIT	SHEET 1	SHEET 2	SHEET 3	SHEET 4	TOTAL			
PLACE 24 STRAND FIBER WITHIN BORED DUCT OR BURIED	BFO24	1812		893	244	2949			
PLACE 24X36X24 FIBER HAND HOLE	BHF(24X36X24)T	1		2	2	5			
PLACE #6 GROUND ROD	BM2	1		2	2	5			
BOND TO EXISTING POWER	BM2P				1	1			
PLACE FIBER MARKER POST	BM53F	1	2	2	1	6			
PLACE BONDED FIBER MARKER POST	BM53FI	1				1			
DIRECTIONAL BORE 2" HDPE DUCT (FIBER)	BM60(1)(2)PF	92		116		208			
DIRECTIONAL BORE 2" HDPE DUCT (FIBER) > 100'	BM60(1)(2)PF>100	169	159		144	472			
PLACE NEW FIBER OPTIC SPLICE CASE	HBFO(72)	1				1			
FIBER MAINTENANCE WINDOW FOR SPLICING	HOMW(B)	2				2			
PLACE 12 STRAND MAIN DISTRIBUTION PANEL (FDP)	PM21F(12)200				1	1			
EXPOSE EXISTING BURIED FIBER FACILITIES	WBM27F	20				20			
FIBER SPLICE WORKING FIBER (BURIED)	WHO1(B)	2				2			
PLACE LOCATE WIRE	BM17				50	50			

BO CCVLIA 500 BIRCH ST, CORRECTIONVILLE WOODBURY COUNTY T.88N, R.43W, S.01 UNION TOWNSHIP CO/CITY/STATE PERMIT REQ'D- CORRECTIONVILLE, IA LOCATE ALL FACILITIES PRIOR TO DIGGING IA - IOWA ONE CALL - 811 - 1-800-292-8989



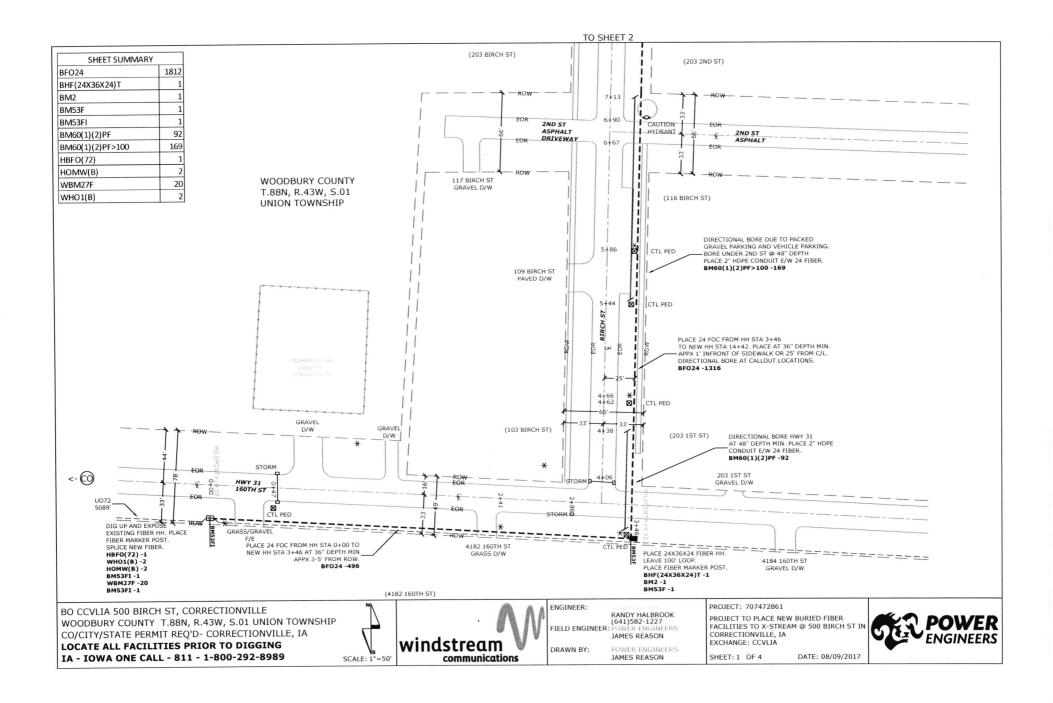
ENGINEER: WINDSTALAD RANDY HALBROOK (641)582-1227 FIELD ENGINEER: POWER ENGINEERS JAMES REASON

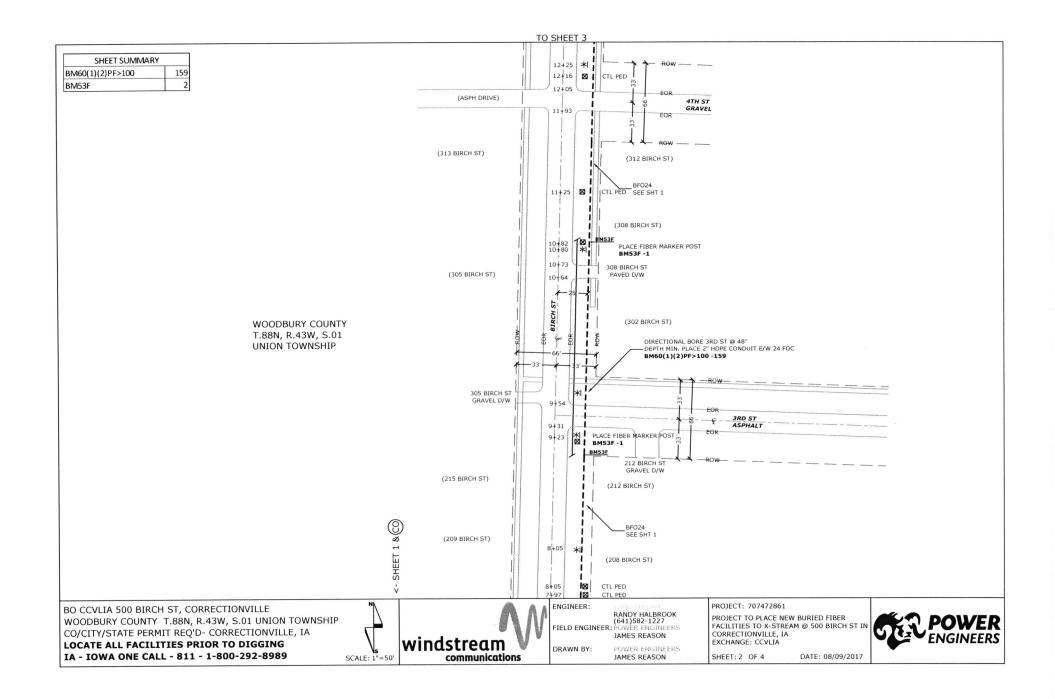
DRAWN BY:

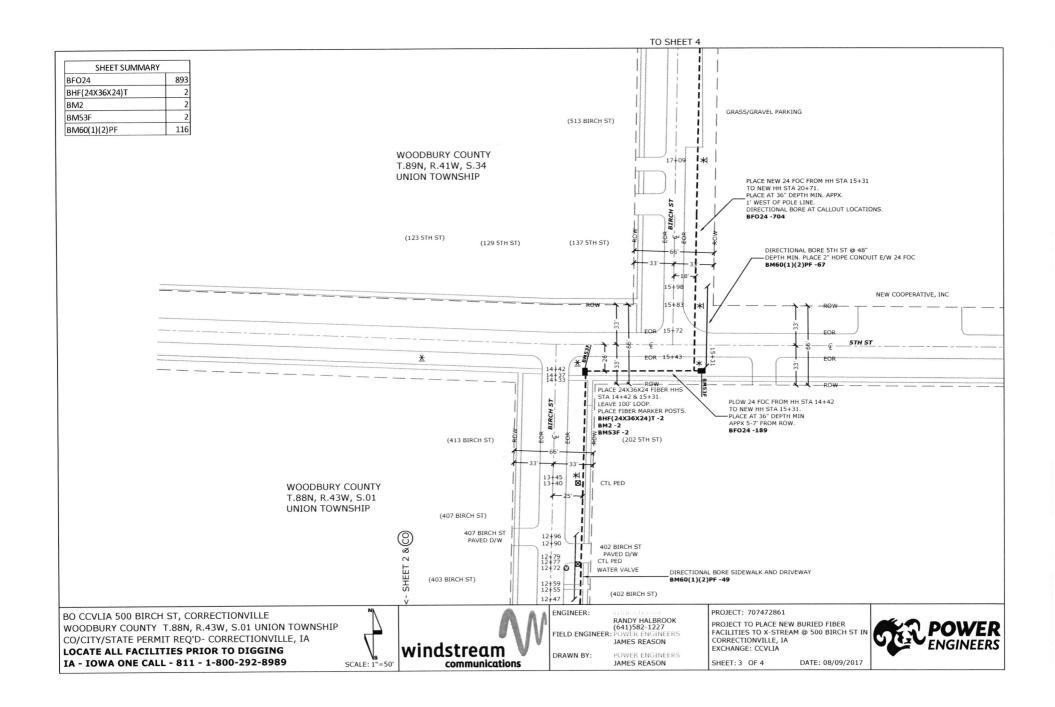
POWER ENGINEERS JAMES REASON PROJECT: 707472861 PROJECT TO PLACE NEW BURIED FIBER FACILITIES TO X-STREAM @ 500 BIRCH ST IN CORRECTIONVILLE, IA EXCHANGE: CCVLIA

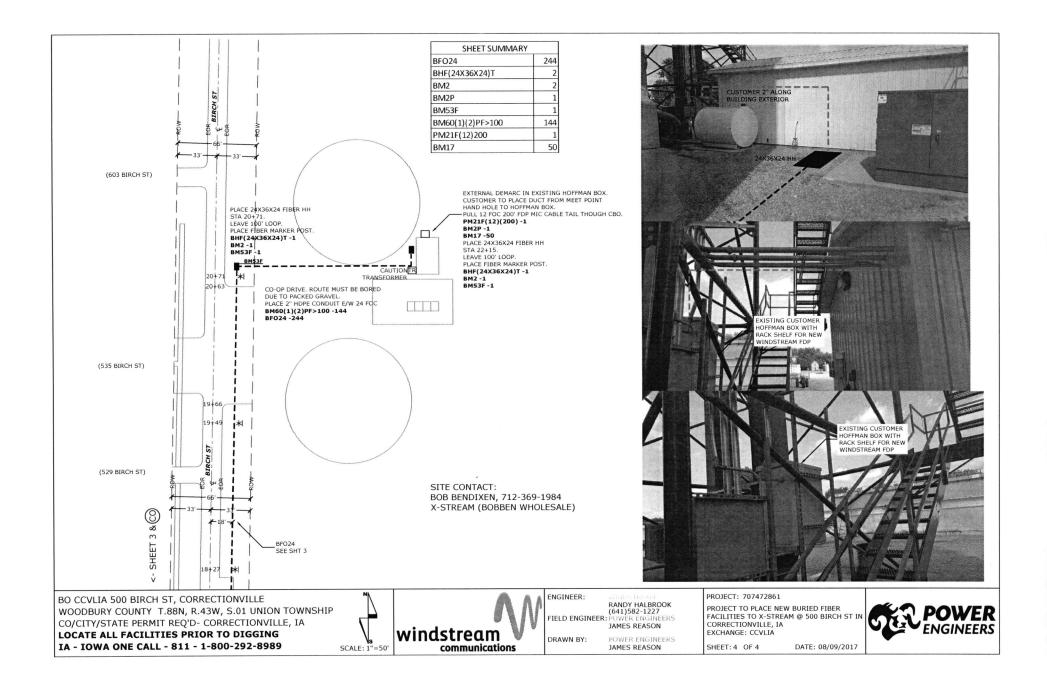


SHEET: UNIT QTY DATE: 08/09/2017









F	EE	AS	SE	SS	ED	\$25	00	
---	----	----	----	----	----	------	----	--

PERMIT 51

### CITY OF CORRECTIONVILLE

### **EXCAVATION PERMIT**

In consideration of the application and the statements made by McLeod USA Telecom Services LLC, this permit is for excavation or cutting of surfacing or paving within the right-of-way of public streets, alleys or other public grounds starting at 500 Birch Street.

The application for this permit was made 2017-09-07 and approved 2017-09-07. This permit shall be valid for one year from date of this issue.

THIS PERMIT IS ISSUED BY THE CITY OF CORRECTIONVILLE AND CERTIFIED ON 2017-09-07 BY:

Carla Mathers City Clerk

### RECEIPT

Received of McLeod USA Telecom Services LLC on 2017-09-07 00:00:00 the amount of \$25.00 for Excavation

Permit Number 51.

DIANA.

Carla Mathers City Clerk