NOTICE OF MEETING OF THE WOODBURY COUNTY BOARD OF SUPERVISORS (MARCH 6, 2018) (WEEK 10 OF 2018)



Live streaming at: <u>https://www.youtube.com/user/woodburycountyiowa</u>

Agenda and Minutes available at: <u>www.woodburycountyiowa.gov</u>

Action

Rocky L. De Witt	Marty J. Pottebaum	Keith W. Radig	Jeremy J. Taylor	Matthew A. Ung
253-0421	251-1799	560-6542	259-7910	490-7852
rdewitt@woodburycountyiowa.gov	mpottebaum@woodburycountyiowa.gov	kradig@woodburycountyiowa.gov	jtaylor@woodburycountyiowa.gov	matthewung@woodburycountyiowa.gov

You are hereby notified a meeting of the Woodbury County Board of Supervisors will be held March 6, 2018 at **4:30 p.m.** in the Basement of the Courthouse, 620 Douglas Street, Sioux City, Iowa for the purpose of taking official action on the agenda items shown hereinafter and for such other business that may properly come before the Board.

This is a formal meeting during which the Board may take official action on various items of business. If you wish to speak on an item, please follow the seven participation guidelines adopted by the Board.

- 1. Anyone may address the Board on any agenda item after initial discussion by the Board.
- 2. Speakers will approach the microphone one at a time and be recognized by the Chair.
- 3. Speakers will give their name, their address, and then their statement.
- 4. Everyone will have an opportunity to speak. Therefore, your remarks may be limited to three minutes on any one item.
- 5. At the beginning of the discussion on any item, the Chair may request statements in favor of an action be heard first followed by statements in opposition to the action.
- 6. Any concerns or questions you may have which do not relate directly to a scheduled item on the agenda will also be heard under the first or final agenda item "Citizen Concerns."
- 7. For the benefit of all in attendance, please silence cell phones and other devices while in the Board Chambers.

<u>AGENDA</u>

4:30 p.m. Call Meeting to Order – Pledge of Allegiance to the Flag – Moment of Silence

1. Citizen Concerns	Information
---------------------	-------------

2. Approval of the agenda

Consent Agenda

Items 3 through 7 constitute a Consent Agenda of routine action items to be considered by one motion. Items pass unanimously unless a separate vote is requested by a Board Member.

- 3. Approval of the minutes of the February 27, 2018 meeting
- 4. Approval of claims
- 5. Human Resources Melissa Thomas
 - a. Approval of Memorandum of Personnel Transaction
 - b. Approval of request to de-authorize county position
 - c. Authorization to Initiate Hiring Process
- County Assessor's Office Scott Clausen Approval of Impoundment Structure Property Tax Exemption

7.	Board Administration – Karen James
	Approval of lifting tax suspensions for petitioners who failed to re-certify their income or
	income does not qualify for continued tax suspension

End Consent Agenda

	8.	Board Administration – Dennis Butler Receive contribution from the Woodbury County Sheriff's Deputies Union for construction of the new Prairie Hills Training Center	Action
4:35 p.m. (Set time)		Board Administration – Heather Satterwhite a. Public hearing and sale of property parcel #894729176014 (aka 419 Isabella Street)	Action
	10.	 Secondary Roads – Mark Nahra a. Consider resolution to revise the Woodbury County FY 2018 Five Year Construction Program b. Consider award of low bid for project number L-B(V842)—73-97 c. Approve agreement for drug and alcohol testing for county Commercial Drivers Licensed employees 	Action Action Action Action
	11.	Conservation – Dan Heissel / Building Services – Kenny Schmitz Approval of study regarding HVAC system at Dorothy Pecaut Nature Center	Action
	12.	 Community Economic Development – David Gleiser a. Receive recommendation from Zoning Commission and approval of resolution accepting and approving final plat of Briese First Addition, a minor subdivision b. Receive recommendation from Zoning Commission and approval of 	Action
		resolution accepting and approving final plat of JCR Addition, a minor subdivision c. Request for directive on Zoning Ordinance for Sale and Use of Fireworks	Action
	13.	Reports on Committee Meetings	Information
	14.	Citizen Concerns	Information
	15.	Board Concerns	Information

ADJOURNMENT

Subject to Additions/Deletions

CALENDAR OF EVENTS

MONDAY, MARCH 5	6:00 p.m.	Board of Adjustment meeting, First Floor Boardroom
TUESDAY, MARCH 6	4:45 p.m.	Veteran Affairs Meeting, Veteran Affairs Office, 1211 Tri-View Ave.
WED., MARCH 7	9:00 a.m.	Loess Hills Alliance Stewardship Committee Meeting, Pisgah, Iowa
	10:30 a.m.	Loess Hills Alliance Executive Board Meeting
	12:00 p.m.	District Board of Health Meeting, 1014 Nebraska St.
	1:00 p.m.	Loess Hills Alliance Full Board Meeting
THURS., MARCH 8	4:30 p.m.	Conservation Board Meeting, Dorothy Pecaut Nature Center, Stone Park
WED., MARCH 14	8:05 a.m.	Woodbury County Information Communication Commission, First Floor Boardroom
	6:30 p.m.	911 Service Board Meeting, Public Safety Center, Climbing Hill
	8:00 p.m.	County's Mayor Association Meeting, Public Safety Center, Climbing Hill
THURS., MARCH 15	4:30 p.m.	Community Action Agency of Siouxland Board Meeting, 2700 Leech Avenue
WED., MARCH 21	12:00 p.m.	Siouxland Economic Development Corporation Meeting, 617 Pierce St., Ste. 202
MONDAY, MARCH 26	6:00 p.m.	Zoning Commission Meeting, First Floor Boardroom
THURS., MARCH 29	12:00 p.m.	SIMPCO Board of Directors Meeting, 1122 Pierce St.
MONDAY, APRIL 2	6:00 p.m.	Board of Adjustment meeting, First Floor Boardroom
TUESDAY, APRIL 3	4:45 p.m.	Veteran Affairs Meeting, Veteran Affairs Office, 1211 Tri-View Ave.
WED., APRIL 4	12:00 p.m.	District Board of Health Meeting, 1014 Nebraska St.
	2:00 p.m.	Decat Board Meeting, Western Hills AEA, Room F

The following Boards/Commission have vacancies: Commission to Assess Damages - Category A, Category B, Category C and Category D

Woodbury County is an Equal Opportunity Employer. In compliance with the Americans with Disabilities Act, the County will consider reasonable accommodations for qualified individuals with disabilities and encourages prospective employees and incumbents to discuss potential accommodations with the Employer.

Federal and state laws prohibit employment and/or public accommodation discrimination on the basis of age, color, creed, disability, gender identity, national origin, pregnancy, race, religion, sex, sexual orientation or veteran's status. If you believe you have been discriminated against, please contact the Iowa Civil Rights Commission at 800-457-4416 or Iowa Department of Transportation's civil rights coordinator. If you need accommodations because of a disability to access the Iowa Department of Transportation's services, contact the agency's affirmative action officer at 800-262-0003.

FEBRUARY 27, 2018, NINETH MEETING OF THE WOODBURY COUNTY BOARD OF SUPERVISORS

The Board of Supervisors met on Tuesday, February 27, 2018 at 4:30 p.m. Board members present were Ung, De Witt, Radig, Taylor, and Pottebaum. Staff members present were Dennis Butler, Budget/Tax Analyst, Karen James, Board Administrative Assistant, Melissa Thomas, Human Resources Director, Joshua Widman, Assistant County Attorney, and Patrick Gill, Auditor/Clerk to the Board.

The regular meeting was called to order with the Pledge of Allegiance to the Flag and a Moment of Silence.

- 1. Connie Barret, Sioux City, addressed the Board with concerns about the proposed change in mental health regions.
- 2. Motion by Radig second by De Witt to approve the agenda for February 27, 2018. Carried 5-0. Copy filed.

Motion by Radig second by Pottebaum to approve the following items by consent:

- 3. To approve minutes of the February 20, 2018 meeting. Copy filed.
- 4. To approve the claims totaling \$318,606.55. Copy filed.
- 5. To receive the appointment of Kristen Meins, 4586 210th St., Cushing, IA, as Rock Township Clerk. The appointment was made on February 11,2018, to fill the position previously held by Gary Sobieski, until the next regular election.
- 6. To approve and authorize the Chairperson to sign a Resolution setting the public hearing date and sale date of parcel #894721355022, 1615 Pierce St.

RESOLUTION #<u>12,694</u> NOTICE OF PROPERTY SALE

WHEREAS Woodbury County, lowa was the owner under a tax deed of a certain parcel of real estate described as:

The South 40 feet of Lot 1 in Block 9 Higmans Addition to Sioux City, in the County of Woodbury and State of Iowa (1615 Pierce Street)

NOW THEREFORE,

BE IT RESOLVED by the Board of Supervisors of Woodbury County, Iowa as follows:

- That a public hearing on the aforesaid proposal shall be held on the 13th Day of March, 2018 at 4:35 o'clock p.m. in the basement of the Woodbury County Courthouse.
- That said Board proposes to sell the said parcel of real estate at a public auction to be held on the 13th Day of March, 2018, immediately following the closing of the public hearing.
- 3. That said Board proposes to sell the said real estate to the highest bidder at or above a **total minimum bid of \$326.00** plus recording fees.

Dated this 27th Day of February, 2018. WOODBURY COUNTY BOARD OF SUPERVISORS Copy filed.

7a. To approve the reclassification of Krytle Shook, Clerk II, County Treasurer Dept., effective 03-17-18, \$18.57/hour, 5%=\$.96/hour. Per AFSCME Courthouse Contract agreement, from Grade 3/Step 3 to Grade 3/Step 4. Copy filed.

- 7b. To approve and authorize the Chairperson to sign the Authorization to initiate the hiring process for Temporary Summer Laborers (5), Secondary Roads Dept., Wage Plan: \$10.00-\$11.50/hour, and Temporary Engineering Aides (3), Secondary Roads Dept., Wage Plan: \$11.50-\$14.00/hour. Copy filed.
- 7c. To approve the reclassification of the Sheriff Department Clerk II. Copy filed.
- 8a. To approve and authorize the Chairperson to sign a Resolution approving petition for suspension of taxes through the redemption process for Stacey Cabana, parcel #894730436011, 1809 W. Horne Ave., Sioux City.

WOODBURY COUNTY, IOWA RESOLUTION #<u>12,695</u> RESOLUTION APPROVING PETITION FOR SUSPENSION OF TAXES THROUGH THE REDEMPTION PROCESS

WHEREAS, Stacey Cabana and as joint titleholders of property located at 1809 W. Horne Ave., Sioux City, Iowa, Woodbury County, Iowa, and legally described as follows:

Parcel # 8947 30 436 011

RIVERVIEW 2ND EX W 20 FT LOT 14 & LOT 15 BLK 20

WHEREAS, Stacey Cabana, as joint titleholders of the aforementioned property has petitioned the Board of Supervisors for a suspension of taxes pursuant to the 2017 Iowa Code Section 447.9(3) and,

WHEREAS, the Board of Supervisors recognizes from documents provided that the petitioner is unable to provide to the public revenue; and

NOW, THEREFORE, BE IT RESOLVED, that the Woodbury County Board of Supervisors hereby directs the County Auditor to redeem this property Parcel #894730436011 owned by the petitioner from the holder of a certificate of purchase of the amount necessary to redeem under section 447.9, and hereby directs the Woodbury County Treasurer to so record the approval of this tax suspension for this parcel.

SO RESOLVED this 27th day of February, 2018. WOODBURY COUNTY BOARD OF SUPERVISORS Copy filed.

8b. To approve and authorize the Chairperson to sign a Resolution approving petition for suspension of taxes for Susan Motley, parcel #894719483003, 1421 Ruby St., Sloux City.

WOODBURY COUNTY, IOWA RESOLUTION #12,696 RESOLUTION APPROVING PETITION FOR SUSPENSION OF TAXES

WHEREAS, Susan Motley, is the titleholder of property located at 1421 Ruby St., Sioux City, Woodbury County, Iowa, and legally described as follows:

Parcel # 8947 19 483 003

COE 2ND LOT 7 BLK 11

WHEREAS, Susan Motley, is the titleholder of the aforementioned property have petitioned the Board of Supervisors for a suspension of taxes pursuant to the 2017 Iowa Code section 427.9, and

WHEREAS, the Board of Supervisors recognizes from documents provided that the petitioner is unable to provide to the public revenue; and

NOW, THEREFORE, BE IT RESOLVED, that the Woodbury County Board of Supervisors hereby grants the request for a suspension of taxes, and hereby directs the Woodbury County Treasurer to so record the approval of this tax suspension for this property.

SO RESOLVED this 27th day of February, 2018. WOODBURY COUNTY BOARD OR SUPERVISORS Copy filed.

9. To approve the public notice of Courthouse 100-Year Celebration in county newspapers. Copy filed.

Carried 5-0.

10. A public hearing was held at 4:35 p.m. for the sale of parcel #894729136007, 511 Center St. The Chairperson called on anyone wishing to be heard.

Motion by Taylor second by Ung to close the public hearing. Carried 5-0.

Motion by Radig second by Ung to approve and authorize the Chairperson to sign a Resolution for the sale of real estate parcel #894729136007, 511 Center St., to Londi Duarte, 1101 W. 5th St., Sioux City, IA, for \$500.00 plus recording fees. Carried 5-0.

RESOLUTION OF THE BOARD OF SUPERVISORS OF WOODBURY COUNTY, IOWA RESOLUTION #12,697

BE IT RESOLVED by the Board of Supervisors of Woodbury County, Iowa, that the offer at public auction of:

By Londi M. Duarte in the sum of ______ Five Hundred Dollars & 00/100 (\$500.00)------dollars.

For the following described real estate, To Wit:

Parcel #894729136007

Lot 4 in Block 10 Tredways Addition, City of Sioux City and Woodbury County, Iowa (511 Center Street)

Now and included in and forming a part of the City of Sioux<u>City</u>, Iowa, the same is hereby accepted: said Amount being a sum <u>LESS</u> than the amount of the general taxes, interests, costs and penalties against the said Real Estate.

BE IT RESOLVED that payment is due by close of business on the day of passage of this resolution or this sale is null and void and this resolution shall be rescinded.

BE IT RESOLVED that per Code of Iowa Section 569.8(3 & 4), a parcel the County holds by tax deed shall not be assessed or taxed until transferred and upon transfer of a parcel so acquired gives the purchaser free title as to previously levied or set taxes. Therefore, the County Treasurer is requested to abate any taxes previously levied or set on this parcel(s).

BE IT FURTHER RESOLVED that the Chairman of this Board be and he is hereby authorized to execute a Quit Claim Deed for the said premises to the said purchaser.

SO DATED this 27th Day of February, 2018. WOODBURY COUNTY BOARD OF SUPERVISORS Copy filed.

11. Update by Dennis Butler on Tax Rate Report. Copy filed.

- 12a. Motion by Taylor second by Pottebaum to approve to pay the Electronic Engineering claim with CIP funding for alarming three (3) building at Prairie Hill. Carried 5-0. Copy filed.
- 12b. Motion by Radig second by Ung to approve CIP funding to cover the cost of the upgrade and installation of Cambium PTP670 wireless link between the new Sheriff's office training center at Prairie Hill and the WIT Tower. Carried 5-0. Copy filed.
- 13. Motion by Radig second by Taylor to approve the contract addendum with Baker Group for the Courthouse HVAC Project. Carried 5-0. Copy filed.

Motion by Radig second by Ung to approve the contract addendum with Baker Group for the Trosper Hoyt Juvenile Detention Master Control & Security Project. Carried 5-0. Copy filed.

Motion by Radig second by Ung to approve the contract addendum with Baker Group for the Trosper Hoyt Elevators Project. Carried 5-0. Copy filed.

- Motion by Radig second by Ung to approve the federal aid project amendment for project #BROS-CO97(133)-5F 97. Carried 5-0. Copy filed.
- 14b. Motion by Radig second by Ung to approve the contract with Calhoun Burns and Associates for bridge inspection for calendar year 2018. Carried 5-0. Copy filed.
- 14c. Motion by Radig second by Ung to approve the certificate of completion for project #L-M208-73-97 with Midwest Contracting for \$127,366.00. Carried 5-0. Copy filed.
- 14d. Motion by Radig second by Pottebaum to approve the certificate of completion for Pavement Marking 2017 with Vogel Traffic Services for \$84,791.30. Carried 5-0. Copy filed.
- 14e. Motion by Radig second by De Witt to approve the certificate of completion for project #L-B(W107)--73-97 with Graves Construction for \$437,110.28. Carried 5-0. Copy filed.
- 14f. Bid letting was held for project #L-W73-73-97. The bids are as follows:

Nelson & Rock, Onawa, IA	\$ 97,455.90
Dixon Construction, Correctionville, IA	\$107,466.78
LA Carlson, Merrill, IA	\$111,373.22
Joy Dirt Construction, Cushing, IA	\$117,957.60
Clark Construction, Whiting, IA	\$149,572.72

Motion by Radig second by Ung to award the bid for project #L-W73—73-97 to Nelson & Rock, Onawa, IA, for \$97,455.90. Carried 5-0. Copy filed.

- 15. Board members gave reports on their committee meetings.
- 16. There were no citizen concerns.
- 17. Board concerns were heard.

The Board adjourned the regular meeting until March 6, 2018.

Meeting sign in sheet. Copy filed.

HUMAN RESOURCES DEPARTMENT



DATE: <u>March 6, 2018</u>

* PERSONNEL ACTION CODE:

A- Appointment T - Transfer P - Promotion

D - Demotion

- R- Reclassification E- End of Probation S - Separation
- O Other

TO: WOODBURY COUNTY BOARD OF SUPERVISORS

		EFFECTIVE		SALARY			
NAME	DEPARTMENT	DATE	JOB TITLE	REQUESTED	% INCREASE	*	REMARKS
Wood, Cara	County Sheriff	3-07-18	Senior Clerk	\$18.39/hour	14.7%=\$2.36/ hour	Т	Position Transfer from Clerk II to Senior Clerk.
Schager, Danielle	Juvenile Detention	3-11-18	F/T Youth Worker	\$24.47/hour	0%	Т	Position Transfer from P/T to F/T Youth Worker.
Foxhoven, Thomas	Secondary Roads	3-12-18	Motor Grader Operator	\$22.60/hour		A	Job Vacancy Posted 12-14-17. Entry Level Salary: \$22.60/hour.
Abell, Tonia	Human Resources	3-28-18	Senior Clerk	\$20.10/hour	5%=\$1.01/ hour	R	Per Wage Plan Comparability with AFSCME Courthouse Contract, from Grade 4/Step 3 to Grade 4/Step 4.
Rodriguez Gomez, Temothy	County Sheriff	3-30-18	Civilian Jailer	\$19.48/hour	4%=\$.76/hour	R	Per CWA Civilian Officers Contract agreement, from Class 3 to Class 2.
<u> </u>							
	L			I			1

APPROVED BY BOARD DATE:

MELISSA THOMAS, HR DIRECTOR:

Melisse Thomas

#5a

WOODBURY COUNTY HUMAN RESOURCES DEPARTMENT

TO:	Board of Supervisors and the Taxpayers of Woodbury County
FROM:	Melissa Thomas, Human Resources Director
SUBJECT:	Memorandum of Personnel Transactions
DATE:	March 6, 2018

For the March 6, 2018 meeting of the Board of Supervisors and the Taxpayers of Woodbury County the Memorandum of Personnel Transactions will include:

- 1. County Sheriff Clerk II, Position Transfer to Senior Clerk.
- 2. Juvenile Detention Youth Worker, Transfer to F/T.

,

- 3. Secondary Roads Motor Grader Operator, Appointment.
- 4. Human Resources Senior Clerk, from Grade 4/Step 3 to Grade 4/Step 4.
- 5. County Sheriff Civilian Jailer, from Class 3 to Class 2.

Thank you

HUMAN RESOURCES DEPARTMENT

WOODBURY COUNTY, IOWA

DATE: March 6, 2018

REQUEST TO DEAUTHORIZE COUNTY POSITION(S)

DEPARTMENT	POSITION	APPROVED	DISAPPROVED
County Sheriff	Clerk II		
	Please see attached memo.		

(AUTHNOMORE.doc/PER210/FORMS/SECURE)

Chairman, Board of Supervisors

#5b



Woodbury County Sheriff's Office

LAW ENFORCEMENT CENTER P. O. BOX 3715 SIOUX CITY, IOWA 51102

DAVID A. DREW, SHERIFF

PHONE: 712.279.6010 E-MAIL: ddrew@woodburycountyiowa.gov FAX: 712.279.6522

28 Feb 2018

To the Woodbury County Board of Supervisors & Human Resources Department,

The Woodbury County Sheriff's Office respectfully requests discussion and action on the de-authorization of the Civilian Clerk II position in the Jail Division of the Woodbury County Sheriff's Office, effective March 7, 2018. We request this be placed on the agenda for the Tuesday, March 6, 2018 Woodbury County Board of Supervisors meeting. Thank you.

Sincerely,

and been

Dave Drew, Sheriff

Cc: file

HUMAN RESOURCES DEPARTMENT

WOODBURY COUNTY, IOWA

DATE: March 6, 2018

#5c

AUTHORIZATION TO INITIATE HIRING PROCESS

DEPARTMENT	POSITION	ENTRY LEVEL	APPROVED	DISAPPROVED
County Sheriff	Senior Clerk	AFSCME Courthouse: \$17.62/hour		
	Please see attached memo.			

Chairman, Board of Supervisors

(AUTHFORM.doc/FORMS)



Woodbury County Sheriff's Office

LAW ENFORCEMENT CENTER P. O. BOX 3715 SIOUX CITY, IOWA 51102

DAVID A. DREW, SHERIFF

PHONE: 712.279.6010 E-MAIL: ddrew@woodburycountyiowa.gov FAX: 712.279.6522

28 Feb 2018

To the Woodbury County Board of Supervisors & Human Resources Department,

The Woodbury County Sheriff's Office respectfully requests discussion and action on the authorization for a Civilian Senior Clerk position in the Jail Division of the Woodbury County Sheriff's Office, effective March 7, 2018. We request this be placed on the agenda for the Tuesday, March 6, 2018 Woodbury County Board of Supervisors meeting. Thank you.

Sincerely,

Dave Drew, Sheriff

Cc: file

OFFICE OF THE WOODBURY COUNTY ASSESSOR

Room 703 Courthouse 620 Douglas Street Sioux City, Iowa 51101 PHONE 712-279-6505 FAX 712-279-6896 E-Mail jconolly@woodburycountyiowa.gov

March 6, 2018

To: Woodbury County Supervisors

From: Scott Clausen Chief Deputy Assessor

The report provided lists applications for Impoundment Structure Property Tax Exemption. Each application has been certified and approved by the Soil Conservation District Commissioners located in Sergeant Bluff. Rather than ask you to sign each individual application, we are providing a list of all applications which, when approved, will become a permanent part of the 2018 Exemption file.

Applications for exemptions must be applied for and certified as in compliance with the rules each year. Applications for exemption total \$353,860 for 2017.

Please let me know if you have any questions. Thank you.

Chairman, Board of Supervisors

Date

Exempt Property



Parcel Number	Owner	Mail To	Acres
864432100001	ALEXANDER KIM & GLORIA		
	3351 JEWELL AVE		
	SMITHLAND, IA 51056		
864432100003	ALEXANDER KIM & GLORIA		2.700
	3351 JEWELL AVE		
	SMITHLAND, IA 51056		
			5.300
894224200005	BEAZLEY WILLIAM L		
	1328 HWY 31		
	CORRECTIONVILLE, IA 51016-8029		
894224400002	BEAZLEY WILLIAM L		6.600
074224400002	1328 HWY 31		
	CORRECTIONVILLE, IA 51016-8029		
			2.000
			2.000
864207400002	BOYLE MARK A & MARILYN M		
	LIVING TRUST		
	4289 300TH ST		
	DANBURY, IA 51019-8068		
864207400004	BOYLE MARK A & MARILYN M		2.000
004207400004	LIVING TRUST		
	4289 300TH ST		
	DANBURY, IA 51019-8068		
			9.500
864210400004	BOYSEN ALICE M REVOCABLE TRUST		
	618 WILKEN ST		
	DANBURY, IA 51019		
874235100001	BOYSEN ALICE M REVOCABLE TRUST		16.900
	618 WILKEN ST		
	DANBURY, IA 51019		
			6.700
864202400001	BRUNING SHARYL K &		
	BRIAN C SEUNTJENS		
	39467 HWY 175 MAPLETON, IA 51034		
			2 000
364202400003	BRUNING SHARYL K &		3.000
	BRIAN C SEUNTJENS		
	39467 HWY 175		
	MAPLETON, IA 51034		
			5.000
374436100004	BURKHART DANIEL E & NANCY L		
	2657 LEE AVE		
	OTO, IA 51044		
			9.800
			5,000

Parcel Number	Owner	Mail To	Acres
<u>894606200011</u>	DUNN JOSEPH A 33784 E LOOP RD SIOUX CITY, IA 51108		1.400
<u>894616200001</u>	GARD JULIE K 1215 CARROLL AVE SIOUX CITY, IA 51108		4.300
<u>884419100001</u>	GROTH ROGER L & PHYLLIS E 247 LAKEVIEW DR IDA GROVE, IA 51445		1 200
<u>884419100003</u>	GROTH ROGER L & PHYLLIS E 247 LAKEVIEW DR IDA GROVE, IA 51445		2.300
<u>894408400001</u>	HARMAN L L & VIRGINIA HARMAN PO BOX 310 KINGSLEY, IA 51028		1.700
<u>884536400001</u>	HAYWORTH FAMILY FARMS,LLC 1608 FAITH AVE		5.200
00452020002	HOLSTEIN, IA 51025		1.620
<u>884529300007</u>	HEDEMARK DEROY J & SHARRON K 2525 210TH ST MOVILLE, IA 51039-8037		5.900
<u>894501300002</u>	HOELKER CHARLES C & MARY CHRISTINE 2468 110TH ST KINGSLEY, IA 51028		1.500
<u>894501300003</u>	HOELKER CHARLES C & MARY CHRISTINE 2468 110TH ST KINGSLEY, IA 51028		1.000
<u>894501300004</u>	HOELKER CHARLES C & MARY CHRISTINE 2468 110TH ST KINGSLEY, IA 51028		3.500
864316200002	INGENTHRON KELLY W & CYNTHIA L 3324 WALDEN AVE SIOUX CITY, IA 51106		5.500
<u>884531100002</u>	INGENTHRON KELLY W & CYNTHIA L 3324 WALDEN AVE SIOUX CITY, IA 51106		3.430
<u>884531100004</u>	INGENTHRON KELLY W & CYNTHIA L 3324 WALDEN AVE SIOUX CITY, IA 51106		5.480
			10.550

Parcel Number	Owner	Mail To	Acres
874520300002	JOHN A MARTIN FARMS CORP PO BOX 178 ARNOLDS PARK, IA 51331-0178		• • • • • • • • • • • • • • • • • • •
	ANNOLDS FARK, IA 51551-01/8		12.500
874531400003	JORDENING THOMAS B & JANET L 2477 OLD HWY 141		
	HORNICK, IA 51026-8090		12.300
<u>894501100003</u>	KELLER GARY F 1331 VILLAGE DR APT.303 RAPID CITY, SD 57701		
			3.900
<u>884406200003</u>	L & K TABKE HOLDINGS LLC 3112 195TH ST MOVILLE, IA 51039		
<u>884406400002</u>	L & K TABKE HOLDINGS LLC 3112 195TH ST MOVILLE, IA 51039		1.500
			2.800
<u>864422200001</u>	LABRUNE LAWRENCE F REV. TRUST 3347 OLD HWY 141 SMITHLAND, IA 51056		
<u>864422200002</u>	LABRUNE LAWRENCE F REV. TRUST 3347 OLD HWY 141 SMITHLAND, IA 51056		0.400
			10.400
<u>884425100002</u>	LANSINK LAWRENCE LIFE ESTATE & CHE 1107 VALLEY VIEW DR. IDA GROVE, IA 51445-8154	RYL ANN HAM	
204201400004			1.800
<u>894201100004</u>	LINN ROY D 1097 PRESTON BLVD CORRECTIONVILLE, IA 51016-8000		
874518200001	MARTIN JOHN A & LILA MAE TRUST		4.400
074518400001	7400 W EXPRESSWAY 83 MISSION, TX 78572		
<u>894523100003</u>	MARTIN JOHN A & LILA MAE TRUST 7400 W EXPRESSWAY 83 MISSION, TX 78572		4.430
	MISION, 17 78372		2.900
<u>894512300002</u>	MAXWELL HELEN L TRUST 123 2ND ST S MOVILLE, IA 51039		
			1.700
<u>874435100001</u>	MAYNARD MARK A & JOANNE M 10728 HWY L-12 RODNEY, IA 51051		
			0.800

.

Parcel Number	Owner	Mail To	Acres
874613400005	MILLER DOUGLAS K & KATHY M		
	2341 240TH ST		
	HORNICK, IA 51026-8033		
			2.000
974612200005			
<u>874613200005</u>	MILLER MERRIEL DAWN 409 S PEARL ST		
	MOVILLE, IA 51039		
			1.000
074504400000			
874504100003	MORGAN THOMAS L & LYNN M 2695 170TH ST		
	MOVILLE, IA 51039		
	,		7.700
<u>884406300001</u>	MOSS EDNA MAE LE ETAL		
	2607 NICKLAUS BLVD UNIT 211		
	SIOUX CITY, IA 51106		6.000
			6.200
894417300003	NASH KURT		
	1014 HUMBOLT AVE		
	KINGSLEY, IA 51028		
894417300004	NASH KURT		1.500
	1014 HUMBOLT AVE		
	KINGSLEY, IA 51028		
			2.700
204501100004			
394501100004	NIEDERGESES VICTORIA L 10305 SUNBURST CIR		
	OMAHA, NE 68134		
			1.000
640004400044			
864322100001	OTO PARK LLC 505 5TH ST STE 323		
	SIOUX CITY, IA 51101		
			1.500
384636100002	PARKS JERRY E & JO ANNE F JT REVOCABLE TRUST		
	313 FAIR ST		
	MOVILLE, IA 51039-7519		
			11.700
84420400002			
<u>07420400002</u>	PEDERSEN JERRY & JEAN ANN 3197 180TH ST		
	MOVILLE, IA 51039-8113		
84420400004			2.500
84420400004	PEDERSEN JERRY & JEAN ANN 3197 180TH ST		
	MOVILLE, IA 51039-8113		
0440040005			11.500
84428100001	PEDERSEN JERRY & JEAN ANN 3197 180TH ST		-
	MOVILLE, IA 51039-8113		
			5.500

Parcel Number	Owner	Mail To	Acres
884424100006	SAWIN FRANCES P REVOCABLE FARM TRUST		
	1988 LEE AVE		
	ANTHON, IA 51004-8092		7.200
884425100001	SAWIN FRANCES P REVOCABLE FARM TRUST		7.200
	1988 LEE AVE		
	ANTHON, IA 51004-8092		5.000
			5.000
884532200001	SCHRAMM DAVID E & GWYN R TRUST		
	2534 210TH ST		
	MOVILLE, IA 51039		
884532200002	SCHRAMM DAVID E & GWYN R TRUST		0.800
004332200002	2534 210TH ST		
	MOVILLE, IA 51039		
994522200002			1.700
884532200003	SCHRAMM DAVID E & GWYN R TRUST 2534 210TH ST		
	MOVILLE, IA 51039		
004522200004			9.700
884532200004	SCHRAMM DAVID E & GWYN R TRUST 2534 210TH ST		
	MOVILLE, IA 51039		
			3.000
864207300002	SCHRUNK OTTO J & KATHI M		
	6833 CORRECTIONVILLE RD SIOUX CITY, IA 51106		
	· · · · · · · · · · · · · · · · · · ·		2.300
864207400001	SCHRUNK OTTO J & KATHI M		
	6833 CORRECTIONVILLE RD SIOUX CITY, IA 51106		
			3.500
864212100001	SEUNTJENS MATTHEW P & AMY S &		
	PETER J & HILLIARY S 505 HAWKEYE RD		
	DANBURY, IA 51019		
			6.000
864212100004	SEUNTJENS MATTHEW P & AMY S & PETER J & HILLIARY S		
	505 HAWKEYE RD		
	DANBURY, IA 51019		
			7.200
894620200004	SLONIKER MICHAEL L & BARBARA M		
034020200004	1336 BUCHANAN AVE		
	SIOUX CITY, IA 51106-5464		
			8.040
964201100004	SOHM MARSHALL L & MARY ANN		
864201100004	402 5TH STREET		
	DANBURY, IA 51019		
			7.000
994536300003			
884536200003	TABKE LANE D & KATHY JEAN 3112 195TH ST		
	MOVILLE, IA 51039-8120		
			8.650

Exempt Property Summary



Woodbury County Woodbury County

Tax Year 2018

Grand Totals by Exemption	Count	Value	Acres	Adjusted CSR
20A IMPOUNDMENTS	117	353,860	551.060	10,040.88
Exempt Property Grand Totals:	117	353,860	551.060	10,040.88

WOODBURY COUNTY BOARD OF SUPERVISORS AGENDA ITEM(S) REQUEST FORM

Date: 2/28/18

Weekly Agenda Date: <u>3/6/18</u>

ELECTED OFFICIAL / DEPARTMENT HE WORDING FOR AGENDA ITEM:	AD / CITIZEN:	Karen James	s - Admin. Assistant
Approval of lifting tax suspensions for	-	ailed to re-certify	y their income or income does
not qualify for continued tax suspension	n		
	ACTION REQ	UIRED:	
Approve Ordinance	Approve Resoluti	on 🗌	Approve Motion
Public Hearing	Other: Informatio	nal	Attachments

EXECUTIVE SUMMARY:

Annually, the Board of Supervisors requires those receiving tax suspensions to re-certify their income. Those petitioners who fail to re-certify their income by the deadline or if their income does not qualify for continued tax suspension, will be turned over to the Board of Supervisors for action on lifting the tax suspension.

BACKGROUND:

None

IF THERE IS A CONTRACT INVOLVED IN THE AGENDA ITEM, HAS THE CONTRACT BEEN SUBMITTED AT LEAST ONE WEEK PRIOR AND ANSWERED WITH A REVIEW BY THE COUNTY ATTORNEY'S OFFICE?

Yes 🛛 No 🗆

RECOMMENDATION:

To lift the tax suspension of the petitioners that are listed on the attachment.

ACTION REQUIRED / PROPOSED MOTION:

Approval of lifting tax suspensions for petitioners who failed to re-certify their income or income does not qualify for continued tax suspension.

WOODBURY COUNTY BOARD OF SUPERVISORS AGENDA ITEM(S) REQUEST FORM

Date: <u>3-2-18</u> Weekly	y Agenda Date: <u>3-6-18</u>	
ELECTED OFFICIAL / DEPARTMEN	T HEAD / CITIZEN: Dennis Butler - F	inance Director
WORDING FOR AGENDA ITEM: Receive contribution from the	e the Woodbury County Sherif	f's Deputies Union for construction of
the new Prairie Hills Training		
	ACTION REQUIRED	
Approve Ordinance	Approve Resolution \Box	Approve Motion
Public Hearing	Other: Informational \Box	Attachments

EXECUTIVE SUMMARY:

The Sheriff's Deputies Union pledged \$40,000 to financially assist the construction of the new Prairie Hills Training Center.

BACKGROUND:

FINANCIAL IMPACT:

IF THERE IS A CONTRACT INVOLVED IN THE AGENDA ITEM, HAS THE CONTRACT BEEN SUBMITTED AT LEAST ONE WEEK PRIOR AND ANSWERED WITH A REVIEW BY THE COUNTY ATTORNEY'S OFFICE?

Yes 🛛 No 🗆

RECOMMENDATIO	N:
---------------	----

ACTION REQUIRED / PROPOSED MOTION:

Motion to receive the Deputy Sheriff's Union donation in the amount of \$40,000 to assist in the construction of the new Prairie Hills Training Center.

NOTICE OF PROPERTY SALE

Parcels #894729176014

WHEREAS Woodbury County, Iowa was the owner under a tax deed of a certain parcel of real estate described as:

The South ten feet of Lot 5 and the North 20 feet of Lot 6, all in Block 13 of Tredway's Addition, City of Sioux City, Woodbury County, Iowa (419 Isabella Street)

NOW THEREFORE,

BE IT RESOLVED by the Board of Supervisors of Woodbury County, Iowa as follows:

- That a public hearing on the aforesaid proposal shall be held on the 6th Day of March, 2018 at 4:35 o'clock p.m. in the basement of the Woodbury County Courthouse.
- That said Board proposes to sell the said parcel of real estate at a public auction to be held on the 6th Day of March, 2018, immediately following the closing of the public hearing.
- 3. That said Board proposes to sell the said real estate to the highest bidder at or above a **total minimum bid of \$213.00** plus recording fees.
- 4. That this resolution, preceded by the caption "Notice of Property Sale" and except for this subparagraph 4 be published as notice of the aforesaid proposal, hearing and sale.

Dated this 20th Day of February, 2018.

ATTEST:

WOODBURY COUNTY BOARD OF SUPERVISORS

Patrick F. Gill Woodbury County Auditor and Recorder Rocky De Witt, Chairman

REQUEST FOR MINIMUM BID

Name: IVan Espinoza	Date: 8-15-17
Address: 310 - 12th Ave. NW, LC Mars, IA. 51031.) Phone: 271-2022
	<u> </u>
Address or approximate address/location of property interested in:	
894729176014	
GIS PIN #	
*This portion to be completed by Board Administration	on *
Legal Description:	
South 10ft Lots + North 20ft. Lotle	
Tredways Addition	
Tax Sale #/Date: 01306/2002	Parcel # <u>512265</u>
Tax Deeded to Woodbury County on: 」/0Ⴗ/1 8	
Current Assessed Value: Land $\frac{\#_{QUU}}{2}$ Building	Total #200
Approximate Delinquent Real Estate Taxes:	
Approximate Delinquent Special Assessment Taxes://	
*Cost of Services:	
Inspection to: <u>Matthew Ung</u>	Date:
Minimum Bid Set by Supervisor: <u>1160 plus 62t of Service</u> Date and Time Set for Auction: <u>Duesday</u> , March 6 th @L	of #113 for a total of
Date and Time Set for Auction: Duesday, March 6th @L	1:35
* Includes: Abstractors costs; Sheriff's costs: publishing costs; and mailing costs.	

(MinBidReq/MSWord)

. .

4.4 /* /* /*

Beacon[™] Woodbury County, IA / Sioux City



Overview

		1		1	q	
H d	\$7	=	E	1		
(a	20				-	
3		a	•	1	•	

ege	end
*****	Roads

- Corp Boundaries
- Townships
- Parcels

Parcel ID 894729176014 Sec/Twp/Rng n/a Property Address 419 ISABELLA ST SIOUX CITY District 087 TREDWAYS S 10 FT LOT 5 & N 20 FT LOT 6 BLK 13 **Brief Tax Description** (Note: Not to be used on legal documents)

Alternate ID 512265 Class R Acreage n/a

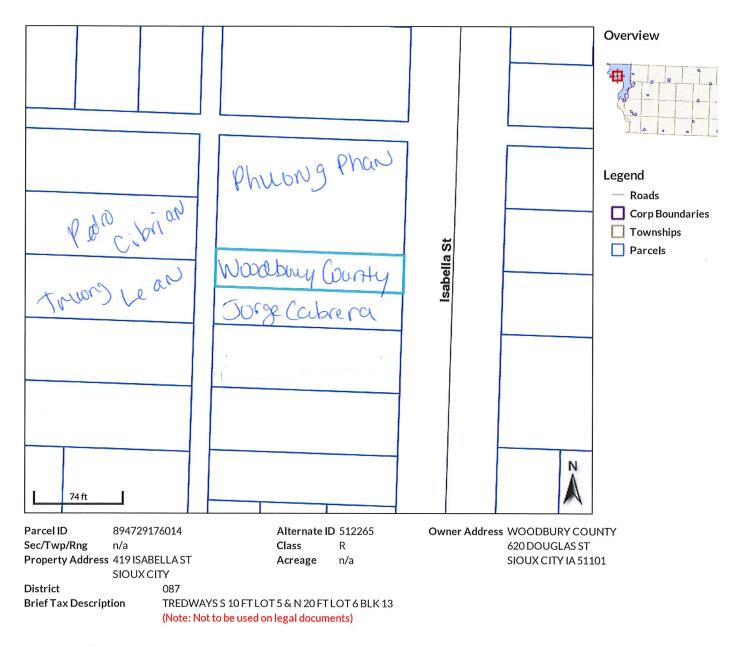
Owner Address WOODBURY COUNTY 620 DOUGLAS ST SIOUX CITY IA 51101

Date created: 2/15/2018 Last Data Uploaded: 2/14/2018 7:04:07 PM



Schneider Corporation

Beacon[™] Woodbury County, IA / Sioux City



Date created: 2/15/2018 Last Data Uploaded: 2/14/2018 7:04:07 PM

Schneider Corporation

WOODBURY COUNTY BOARD OF SUPERVISORS AGENDA ITEM(S) REQUEST FORM

#10a

ECTED OFFICIAL / DEPARTMEN	THEAD / CITIZEN Mark J. Nahra,	County Engineer
RDING FOR AGENDA ITEM:		
preider resolution to revise	the Weedbury County EV 2018	Eive Year Bood Construction Progra
		Five Year Road Construction Progra
	· · · · · · · · · · · · · · · · · · ·	
	ACTION REQUIRED	
Approve Ordinance	· · · · · · · · · · · · · · · · · · ·	
	ACTION REQUIRED	:

EXECUTIVE SUMMARY:

The county needs to advance a project into the accomplishment year due to receipt of Hungry Canyons funding.

BACKGROUND:

This project adds a drop inlet and extends a culvert on county road D54. The project is listed in the five year program, but needs to be advanced into the current FY 2018 fiscal year.

FINANCIAL IMPACT:

The project is paid for with secondary road funds and Hungry Canyons alliance funds.

IF THERE IS A CONTRACT INVOLVED IN THE AGENDA ITEM, HAS THE CONTRACT BEEN SUBMITTED AT LEAST ONE WEEK PRIOR AND ANSWERED WITH A REVIEW BY THE COUNTY ATTORNEY'S OFFICE?

Yes 🗂 No 🗹

RECOMMENDATION:

I recommend that the Board approve the construction program amendment.

ACTION REQUIRED / PROPOSED MOTION:

Motion to approve the resolution to amend the county construction program to advance project L-CO7 (7)--73-97.

Approved by Board of Supervisors April 5, 2016.

Resolution to Revise Woodbury County 2018 Five Year Road Program

Resolution No.

Unforeseen circumstances have arisen since adoption of the approved Secondary Road Construction Program, and previous revisions, requiring changes to the sequence, funding and timing of the proposed work plan,

The Board of Supervisors of Woodbury County, Iowa, in accordance with Iowa Code section 309.22, initiates and recommends modification of the following project(s) in the accomplishment year (State Fiscal Year 2018), for approval by the Iowa Department of Transportation (Iowa DOT), per Iowa Code 309.23 and Iowa DOT Instructional Memorandum 2.050.

The following approved Priority Year projects shall be ADVANCED to the Program's Accomplishment year:

Project Number Local ID	Project Location Description of work	AADT Length	Type Work Fund basis	und basis		Prior FY		Accomplishment Year (\$1000's of dollars)		
TPMS #		NBIS #	r unu väsis					New amount	Net change	
L-C07(7)73-97 L-C07(7)	D-54: From to	260 0.1 MI	Box Culverts LOCAL		20	022		\$100	\$100	
TPMS ID: 15430	Replace Box Culvert							\$100	\$100	
Fund ID		hment year of dollars) Amount		New Amount	Net Change					
Local Funds			\$3,120		\$20					
Farm to Market Funds	· · · · · · · · · · · · · · · · · · ·		\$1,610	\$1,610	\$0					
Special Funds				\$2,570	\$80					
Federal Aid Funds	· · · · · · · · · · · · · · · · · · ·			\$1,640	\$0					
Total construction cost (All funds)			\$8,860	\$8,960	\$100					
Local 020 Construction cost totals (Local Funds + BROS-8J FA funds)			\$3,120	\$3,140	\$20					

Recommended:

Date

County Engineer

Approved:

Date

Chair Board of Supervisors

Attested:

I, Patrick Gill, Auditor in and for Woodbury County, Iowa, do hereby certify the above and foregoing to be a true and exact copy of a resolution passed and approved by the Board of Supervisors of Woodbury County, Iowa, at its meeting held on the _____ day of _____, ____

County Auditor

WOODBURY COUNTY BOARD OF SUPERVISORS AGENDA ITEM(S) REQUEST FORM

#10

LECTED OFFICIAL / DEPARTMENT HEAD / CITIZEN: Mark J. Nahra, County Engineer						
Consider award of low bid	for project number L-B(V842)	73-97				
Consider award of low bid	· · · · · · · · · · · · · · · · · · ·					
Approve Ordinance	for project number L-B(V842) ACTION REQUIRED Approve Resolution					

EXECUTIVE SUMMARY:

Bids were received for construction of a new precast concrete bridge and new abutments to replace existing bridge V 84-2 on Lee Avenue southwest of Oto.

BACKGROUND:

The county programmed bridge V84-2 for replacement in fiscal year 2018. The existing bridge was closed due to failure of a substructure component. The bridge was structurally deficient and functionally obsolete and had a restricted load posting prior to its closure. Bids were received by the Board on February 20, 2018.

FINANCIAL IMPACT:

This bridge is paid for with the \$1.3 million special project levy funds.

IF THERE IS A CONTRACT INVOLVED IN THE AGENDA ITEM, HAS THE CONTRACT BEEN SUBMITTED AT LEAST ONE WEEK PRIOR AND ANSWERED WITH A REVIEW BY THE COUNTY ATTORNEY'S OFFICE?

Yes 🗆 No 🗹

RECOMMENDATION:

I recommend that the Board award bid from Dixon Construction for the replacement of Bridge V 84-2.

ACTION REQUIRED / PROPOSED MOTION:

Motion to award the bid for project number L-B(V84-2)--73-97 to Dixon Construction, Inc. of Correctionville, Iowa for \$175,677.40.

TABULATION OF BIDS

PROJECT NO. L-B(V842)--73-97 LETTING: TUESDAY, February 20, 2018 Bric

Bridge			
IN SECTION	DN 13	T86N,	R44W

NOTE: IN CASE OF MATHEMATICAL ERROR, UNIT PRICE SHALL GOVERN ** ** * Nelson & Rock ** * Dixon Construction * Graves Construction ** ** Engineer's Estimate * 409 Driftwood St. * 810 340th Street * 23565 Hwy K45 * Onwa, IA 51040 ** * Correctionville, Iowa 51016 * Spencer lowas 51301 ** ** BID BOND BID BOND ** BID BOND * ************** ** **: ** ***** متلوحات بالرجاد بالرجاد بالرجاد والمراجع والمراجع والمراجع والمراجع ***** * UNIT PRICE : AMOUNT * UNIT PRICE : AMOUNT ** ** UNIT PRICE : AMOUNT * UNIT PRICE : AMOUNT ITEM NO. ITEM QUANTITIES SUMMARY OF BIDS ** 1,800.00 * \$ 20,000.00 : \$ 2,000.00 ** 0.10 \$ 20,000.00 : \$ 2,000.00 * \$18,000.00 : \$ ** \$ 15.000.00 : \$ 1,500.00 Clearing and Grubbing Acres 1 1) Dixon Const. \$ 175.677.40 ** \$ 178,288.90 12.00 : \$ * 2) Nelson & Rock ** 290 ** 21.00 : \$ 6,090.00 \$ 17.00 : \$ 4.930.00 \$ 3,480.00 * \$ 10.00 : \$ 2,900.00 2 Excay Class 10 Rdway & Borrow Cu.Yds. \$ 3) Graves Const. \$ 193,400.72 30.00 : \$ 810.00 17.00 : \$ 459.00 * \$ 25.00 : \$ 675.00 * \$ Excavation Class 10 Channel ** 27 Cu. Yds. ** \$ 44.00 : \$ 1,188.00 \$ 3 ** ** \$ 35,000.00 : \$ 35,000.00 * \$ 17,000.00 : \$ 17,000.00 * \$ 19,000.00 : \$ 19,000.00 * \$ 15,000.00 : \$ 15,000.00 1 L.\$. Removal of Existing Bridge 4 ** Cu.Yds. ** \$ 2,559.96 * \$ 2,844.40 * \$ 40.00 : \$ 5.688.80 * Engineer's Est. \$ 232,555.96 ** 142.22 20.00 : \$ 26.00 : \$ 3,697.72 * \$ Granular Back Fill (Place Only) 18.00 : \$ 5 ** Cu. Yds. ** \$ 10.00 : \$ 8,560.00 ** 856 10,272.00 * \$ 10.00 : \$ 8,560.00 * \$ 30.00 : \$ 25,680.00 * \$ Excavation Class 20 12.00 : \$ 6 ** ** \$ 44,880.00 * \$ 43.00 : \$ 43,860.00 * \$ 45.00 : \$ 45,900.00 * \$ 50.00 : \$ 51,000.00 Piles, Furnish & Drive HP10X42 ** 1020 L.F. 44.00 : \$ 7 ** \$ 2,200.00 * \$ ** 440 1.100.00 *\$ 3.00 : \$ 1.320.00 * \$ 5.00 : \$ 3.00 : \$ 1,320.00 S.Y. 2.50 : \$ 8 Engineering Fabric ** 238 \$ 13,090.00 * \$ 52.00 : \$ 12.376.00 * \$ 52.00 : \$ 12,376.00 * \$ 53.75 : \$ 12.792.50 55.00 \$ 9 Revetment Class E Ton : 100.00 : \$ 300.00 * \$ 200.00 ** 2 550.00 \$ 1,100.00 * \$ 300.00 : \$ 600.00 * \$ 150.00 : \$ Safety Closure Each \$: 10 * \$ 3,000.00 : \$ 3,000.00 \$ 5,000.00 : 5,000.00 * \$ 5,000.00 : \$ 5.000.00 * \$ 3,500.00 : \$ 3,500.00 1 L.S. \$ Traffic Control 11 \$21,000.00 \$ 21,000.00 * \$25,000.00 \$ 25,000.00 * \$ 20,000.00 \$ 20,000.00 Mobilization 1 L.S. \$ 42,000.00 : \$ 42,000.00 12 ** 41,000.00 * \$ 22,000.00 : \$ 22,000.00 : \$ 24,000.00 : \$ 24,000.00 * \$ 20,000.00 : \$ 20,000.00 ** 1 L.S. \$ 41,000.00 : \$ Install 41' Precast Panel Bridge 13 17.65 : \$ 35,017.60 * 17.00 : \$ 33,728.00 * \$ 13.00 : \$ 25,792.00 * \$ S.F. 14.00 : \$ 27.776.00 * \$ 1,984 \$ 14 Install Wood Plank \$ 193,400.72 \$ 178,288.90 \$ 175,677.40 TOTAL \$ 232,555.96

WOODBURY COUNTY BOARD OF SUPERVISORS AGENDA ITEM(S) REQUEST FORM

#10c

Date: <u>3/1/2018</u> Weekly Agenda Date: <u>3/6/2018</u>					
ELECTED OFFICIAL / DEPARTMENT HEAD / CITIZEN: Mark J. Nahra, County Engineer and Melissa Thomas, HR Director WORDING FOR AGENDA ITEM:					
Approve agreement for drug and alcohol testing for county Commercial Drivers Licensed employees					
ACTION REQUIRED:					
Approve Ordinance	Approve Resolution \Box	Approve Motion			
Public Hearing	Other: Informational \Box	Attachments Image:			

EXECUTIVE SUMMARY:

The board is being presented with an agreement with CJ Cooper and Associates for performing required testing of county employees with commercial driver's licenses.

BACKGROUND:

The county is required by the US Department of Transportation through the Omnibus Transportation Employee Testing Act of 1991 to test a percentage of its employees possessing Commercial Drivers Licenses for drug and alcohol use on the job. The company provides random employee selection for testing, lab services, and a medical review officer along with policy compliance assistance.

FINANCIAL IMPACT:

The subscription for the service costs \$105 per year which will be paid for by the secondary road department. Test costs are \$40 per test. Secondary Road and some conservation department employees are subject to testing requirements.

IF THERE IS A CONTRACT INVOLVED IN THE AGENDA ITEM, HAS THE CONTRACT BEEN SUBMITTED AT LEAST ONE WEEK PRIOR AND ANSWERED WITH A REVIEW BY THE COUNTY ATTORNEY'S OFFICE?

Yes 🗆 No 🗹

RECOMMENDATION:

I recommend that the Board approve the agreement with CJ Cooper and Associates for CDL drug and alcohol testing services.

ACTION REQUIRED / PROPOSED MOTION:

Motion to approve the agreement with CJ Cooper and Associates for CDL drug and alcohol testing services.

DRUG AND ALCOHOL TESTING SERVICES AGREEMENT

THIS AGREEMENT (hereinafter the "Agreement") is made between **C.J. Cooper & Associates, Inc.**, an Iowa TSB corporation located at 1325 Stamy Road, Hiawatha, Iowa 52233 (hereinafter referred to as "Provider"), and **Woodbury County** (hereinafter "Woodbury County") (hereinafter collectively the "Parties" or individually the "Party") effective **February 6, 2018** (hereinafter the "Effective Date of this Agreement).

Provider provides alcohol and drug testing services to companies that are required to comply with federal alcohol and drug testing regulations; and WOODBURY COUNTY has need of a program for alcohol and drug testing of applicants and/or employees.

In consideration of the mutual covenants and promises set forth herein, the Parties hereby enter into this Agreement, the terms and conditions of which shall apply from the Effective Date of this Agreement.

The Parties both recognize that state and local laws apply to services covered herein. In particular, certain services may be performed according to regulations established and governed by the State of Iowa. Provider agrees to assure, to the best of its ability, that services provided are rendered according to all applicable laws and regulations.

NOW THEREFORE, in consideration of the premises and the mutual promises, covenants, and agreements contained herein, the Parties agree as follows:

SCOPE AND STANDARD OF SERVICES

Alcohol tests are performed using screening and evidential testing devices approved by the National Highway Traffic Safety Administration (NHTSA) as reflected by publication in the NHTSA Conforming Products List (CPL) by breath alcohol technicians (BATs) trained and certified by the Drug and Alcohol Testing Training Institute (DATTI) to perform such testing.

Drug tests are performed using chain-of-custody collection, testing laboratories certified by the Substance Abuse And Mental Health Services Administration (SAMHSA) for such testing, and medical review officers (MROs) qualified to review and report test results.

All tests and test analyses and test results reporting, relating to both alcohol tests and drug tests, shall be performed by Provider in accordance with the federal and State of Iowa statutory and regulatory legal requirements, including but not limited to all applicable procedural, personnel and equipment guidelines, and with the high degree of care and skill as alcohol and drug testing providers of ordinary skill and capacity possess and exercise in providing such services.

CONTRACT, page 2

Provider RESPONSIBILITIES, continued

Provider's services shall include:

- Selection/provision of alcohol testing services;
- Selection/provision of drug testing collections;
- Selection/provision of drug testing laboratory services;
- Random selection for drug and/or alcohol testing;
- Blind specimen testing for quality assurance purposes; and
- Consultation and recommendations to WOODBURY COUNTY for required and/or necessary employee notifications relating to the drug and/or alcohol testing.

Provider will maintain facilities and personnel necessary to meet the scope and standard for performance of services agreed to be provided to WOODBURY COUNTY as set forth herein, including but not limited to, Provider will maintain trained and certified personnel qualified to perform the services.

Provider will maintain, in a secure location with controlled access, all electronically stored and hard copy documents, records, information, and notifications, identified by individual and date of origination, for specific information and records for minimum time periods according to the schedule below and as applicable related to services provided by Provider to WOODBURY COUNTY.

FIVE YEARS

- Alcohol tests > 0.02.
- Positive drug tests.
- Medical explanations of inability to provide specimens.
- Annual MIS Reports.
- Substance Abuse Professional (SAP) evaluations and related information.
- Refusals to test, including alcohol form/drug custody and control form and MRO documentation as applicable.

TWO YEARS

- Records of the inspection, maintenance, and calibration of EBTs.
- Records related to the alcohol and drug collection process. Including but not limited to documents related to random selections, medical evaluations for insufficient amounts of urine and breath.

ONE YEAR

- Negative/canceled drug test results.
- Alcohol test results < 0.02.

CONTRACT, page 3

Provider RESPONSIBILITIES, continued

Provider will not release individual test results to any person, without first obtaining specific written authorization from the tested individual. Nothing in this paragraph shall prohibit Provider from releasing to WOODBURY COUNTY, and/or to any federal, state or local official with regulatory authority over the testing program, individual test results, or from releasing individual test results or related information to comply with the requests resulting from a legal action, including but not limited to unemployment hearings, workers' compensation hearings, or other legal hearings, initiated by the tested individual.

Provider will make available to WOODBURY COUNTY at location(s) of its choosing, and at a reasonable expense to WOODBURY COUNTY for copying and shipping charges, all records related to alcohol and drug testing performed by Provider for WOODBURY COUNTY, within two business days of notification by WOODBURY COUNTY of such request.

Reporting of results to WOODBURY COUNTY by Provider, if applicable, will be by facsimile transmission, electronic transmission, or first class U.S. Mail; in exceptional circumstances reporting may be by telephone. Provision of results by overnight carrier (Federal Express, UPS, or Express Mail) can be arranged; the charge for this service will depend upon the carrier selected.

Woodbury County RESPONSIBILITIES

WOODBURY COUNTY will provide Provider with the most recent applicable alcohol and/or drug testing policies of WOODBURY COUNTY.

WOODBURY COUNTY will designate a representative and an alternate to whom the MRO will report test results and discuss or report other information.

WOODBURY COUNTY will notify Provider of any responsibilities with regard to any WOODBURY COUNTY Employee Assistance Program as it relates to alcohol and drug testing.

WOODBURY COUNTY represents that the means of obtaining results from the MRO (including, but not limited to, electronic or computer transmission, facsimile transmission (fax), or written communication) are performed consistent with WOODBURY COUNTY policy that the results and other information remain secure and confidential with distribution of or access to such information to WOODBURY COUNTY officers or managerial employees with a business need for the information only.

WOODBURY COUNTY acknowledges that performance of necessary verification procedures may be dependent upon cooperation by WOODBURY COUNTY representatives, tested individuals, and/or personal physicians and/or health care providers that may possess vital medical history information.

CONTRACT, page 4

WOODBURY COUNTY acknowledges that alcohol testing results > 0.04 or positive drug test results reported by the MRO do not indicate that a tested individual is an alcoholic or a drug addict, respectively.

FEES AND PAYMENT

FEES

Fees for services provided by Provider to WOODBURY COUNTY will be in accordance with the FEES SCHEDULE hereby incorporated by Addendum A into this Agreement.

FEES CHANGES

The fees for services performed pursuant to this Agreement will not change unless Provider notifies WOODBURY COUNTY in writing thirty (30) days in advance of the proposed fees change and WOODBURY COUNTY agrees to the fees change as set forth herein. If WOODBURY COUNTY does not agree to the proposed fees change, Provider, at its sole discretion, may continue to provide agreed upon services at the then current fees for the duration of the Agreement, or may discontinue the provision of services on the date the proposed fees change would take effect, subject to severability provisions described elsewhere in this Agreement.

MATERIAL CHANGES IN SERVICES PROVIDED

If during the term of this Agreement there is a material change in the requirements for the Provider's performance of services covered under this Agreement as the result of regulatory changes, or other changes mandated by federal or state law, both Parties agree to renegotiate the services and fees provided herein, subject to the termination and severability provisions described elsewhere in this Agreement.

PAYMENT

Provider will invoice WOODBURY COUNTY for all services provided pursuant to this Agreement weekly with terms 1% discount if paid within 10 days of receipt of invoice. Undisputed invoices are due in full net thirty (30) days after WOODBURY COUNTY's receipt of the invoice.

GENERAL TERMS AND CONDITIONS

SURVIVAL

All responsibilities, obligations and liabilities shall survive the term of this Agreement.

CONTRACT, page 5

INDEPENDENT CONTRACTORS

Both Parties to this Agreement are independent contractors, and nothing contained herein shall be construed to place the Parties in the relationship of partners, joint venture, or employer-

employee, and neither party shall have the power to obligate or bind the other whatsoever beyond the terms of this Agreement.

RESPONSIBILITY FOR WOODBURY COUNTY POLICY AND PROGRAM

The Parties understand and agree that Provider does not make any employee decisions for employer such as hiring of applicants, termination, discipline or retention of any employee or former employee and that WOODBURY COUNTY has sole responsibility for all such decisions. Provider shall not be responsible for any damages caused by any acts or omissions of WOODBURY COUNTY under its substance abuse policy.

SEVERABILITY

If any provision of this Agreement is held to be illegal, invalid or unenforceable by a court of competent jurisdiction, the Parties shall, if possible, agree on a legal, valid and enforceable substitute provision which is as similar in effect to the deleted provision as possible. The remaining portion of the Agreement not declared illegal, invalid or unenforceable shall, in any event, remain valid and effective for the term remaining unless the provision found illegal, invalid or unenforceable goes to the essence of this Agreement.

TERM

The term of this Agreement shall be continuous from the Effective Date of this Agreement until notified in writing of termination of this Agreement by either Party. Either Provider or WOODBURY COUNTY may terminate this Agreement without penalty and without cause upon thirty (30) days written notice provided to the other party via certified mail return receipt request to the address set forth herein this Agreement.

FORCE MAJEURE

In no event shall Provider have any responsibility or liability to WOODBURY COUNTY for any failure or delay in performance by Provider which results from or is due to, directly or indirectly and in whole or in part, any cause or circumstances beyond reasonable control of the Provider. Such causes and circumstances shall include but are not limited to acts of God, rules or regulations or orders of any governmental authority or agency thereof (whether civil, military, executive, legislative, judicial, or otherwise) effective after the Effective Date and prohibiting the Provider from providing the services set forth herein this Agreement, strikes or other concerted actions of workers, lockouts, or other labor disputes or disasters, accidents, wars, riots, rebellion, sabotage, insurrection or civil disturbances, difficulties or delays in private or public transportation, or any other cause beyond Provider's reasonable control.

CONTRACT, page 6

WAIVER

The failure of either Party to exercise or enforce any right conferred upon it under this Agreement shall not be deemed to be a waiver of any such right, nor operate to bar the exercise or performance of any right at any time.

GOVERNING LAW

The provisions of this Agreement shall be construed, interpreted and governed by the substantive laws of the State of Iowa, including all matters of construction, validity, and performance.

ENTIRE AGREEMENT

,

This Agreement represents the entire Agreement between Provider and WOODBURY COUNTY. This Agreement supersedes all prior agreements, understanding, negotiations and discussions, written or oral, and may be modified only by a written document signed by authorized representatives of both Provider and WOODBURY COUNTY.

IN WITNESS WHEREOF, the Parties hereto have executed and delivered this Agreement as of the Effective Date.

C.J. Cooper & Associates, Inc. WOODBURY COUNTY

Ву:	Ву:
Date:	Date:

Addendum A

FEES SCHEDULE

WOODBURY COUNTY agrees to pay collection site's fee for breath alcohol test (UnityPoint)

WOODBURY COUNTY agrees to pay Provider \$40.00 per DOT drug test for Lab/MRO services when collected at Provider.*

* WOODBURY COUNTY may choose to pay the collection site of their choice directly for all and any administrative and/or collection fees. There is no collection fee when done at/or by Provider.

Annual Administrative Fee

\$105.00

The fees for services and/or the annual administrative fee performed pursuant to this Agreement will not change unless Provider notifies WOODBURY COUNTY in writing thirty (30) days in advance of the proposed pricing and fees changes and WOODBURY COUNTY agrees to the fees change as set forth herein. SEE FEE CHANGES SECTION ABOVE.

WOODBURY COUNTY agrees to pay Provider, in addition to the above fees for the services of the Provider, calculated at the rates noted below, for time involved in program-related issues, such as substance abuse professional evaluations, reviews of substance abuse professional evaluations, assistance with audits by WOODBURY COUNTY or DOT, consultation with employer on drug testing issues, support of administrative proceedings, litigation, arbitration, grievance and appeal proceedings and, if necessary, services as an expert witness. Such services will be provided only on a pre-approved basis at WOODBURY COUNTY's request. Reasonable travel and/or miscellaneous expenses will also be charged as applicable.

After hours pager number 319-491-4602.



DOT and NON-DOT Drug and Alcohol Testing

Drug Test (LAB/MRO Services)

- Continue to use your current collection site/clinic and pricing for collection
- Compliance with the Federally mandated drug and alcohol testing regulations for CDL's, bus drivers, public transportation, railroad, pipeline, aviation and coast guard employees.
- Iowa League of Cities/Counties Consortium for random selections

Annual Administrative Fee

- Account Setup & Implementation Laboratory Account Creation, Distribution of CCFs and supplies to collection sites and setup protocols and procedures for collection sites.
- Random Program management random selection list generation for DOT, periodic and yearend adjustment reconciliation and coordination, record keeping, data management and management reports.
- Manage collection site network changes and additions.
- SAMHSA certified lab and MRO.
- Complete DOT and Drug Free Workplace compliant
- Customer portal access (DP Live) to access result letters, random lists, driver information, etc.

NO ENROLLMENT FEE

Customized Drug and Alcohol Employee Policy Handbook – DOT (required by DOT) \$100

PO Box 125 Hiawatha, Iowa 52233 Phone 319-377-5373 Fax 319-377-5431

\$105



ÎC

\$40

WOODBURY COUNTY BOARD OF SUPERVISORS AGENDA ITEM(S) REQUEST FORM

#'	11
----	----

Date: 03-01-18		Weekly Agenda Date:	03-06-18			
ELECTED OFFICIAL / DEPARTMENT HEAD / CITIZEN: Dan Heissel - Ken Schmitz						
	HVAC System at Dorothy Pecaut Nature Center, Failing, Baker Group Recommendations.					
Action REQUIRED: Approve Ordinance Approve Resolution Public Hearing Other: Informational						

EXECUTIVE SUMMARY:

The HVAC systemhas 15 units, it was designed to last 19 years, it has gone 23 years. We had one unit fail and is not repairable. The Baker group and Ken advise to have a replacement study done.

BACKGROUND:

HVAC system needs new unit, we had one fail. The baker Group and Kenny advise not to replace with old style unit. Advised we approach supervisors on having mechanical engineer do a replacement study on the system that is more efficient and up to date. Will use geothermal loops and wells as they are still good, just replace heat pumps and system with a modern version. CIP in 2019?

FINANCIAL IMPACT:

To replace the failed unit with an old style unit that would not be compatible with the new units is over \$7,000. Advise not to do this as it will cost more in future. System needs to be replaced and has been for several years. A new system will be more energy efficient and save heating and cooling costs.

IF THERE IS A CONTRACT INVOLVED IN THE AGENDA ITEM, HAS THE CONTRACT BEEN SUBMITTED AT LEAST ONE WEEK PRIOR AND ANSWERED WITH A REVIEW BY THE COUNTY ATTORNEY'S OFFICE?

Yes 🗆 No 🗹

RECOMMENDATION:

Follow the Baker Group and Kenny's advice on asking supervisors to pay for study to replace system with a newer and more efficient system.

ACTION REQUIRED / PROPOSED MOTION:

Allow Baker Group to hire mechanical engineer Corey Metzger to do a study on what it wold cost to replace newer and more efficient system.

WOODBURY COUNTY BOARD OF SUPERVISORS AGENDA ITEM(S) REQUEST FORM

Date: 3/1/18

Weekly Agenda Date: <u>3/6/18</u>

ELECTED OFFICIAL / DEPARTMENT HEAD / CITIZEN: David Gleiser, CED Director					
Receive Recommendation from Zoni	-		Resolution Accepting and		
Approving the Final Plat of Briese First Addition, a Minor Subdivision					
	ACTION REQ	UIRED:			
Approve Ordinance	Approve Resolution	on 🖌	Approve Motion		
Public Hearing	Other: Information	nal	Attachments		

EXECUTIVE SUMMARY:

This item presents the Board of Supervisors with the Zoning Commission's recommendation for approval of the Briese First Addition, a minor subdivision, and seeks approval of a resolution accepting and approving the final plat.

BACKGROUND:

Linda L. O'Connell, Paul F. Briese, Brian D. Briese, Patricia J. Briese, Peggy A. Briese and Lori M. Briese, and Patricia J. Briese as Personal Representative of the Estate of Fred August Briese, Jr., Deceased, Woodbury County Probate No. ESPR054085, propose to subdivide GIS Parcels: 884301100005, 884301100007, and 884301251003. They intend to subdivide 77.44 acres into five lots for sale purposes. This property is zoned Agricultural Preservation (AP). The current use of the parent parcel and its structures are permitted under Woodbury County zoning ordinances. Included as supporting material are: the completed subdivision application, respective parcel reports, Correctionville City Council resolution 2018-5, and the proposed final plat.

Each parcel is located within the special flood hazard area:

Parcel 884301100005 147,648 square feet (approximately)

• Parcel 884301100007 51,276 square feet (approximately)

• Parcel 884301251003 907,083 square feet (approximately)

The City of Correctionville lies within 2 miles of the proposed subdivision and has the right under state statute for extra-territorial review. On 1/8/18, the Correctionville City Council by resolution 2018-05 approved the Final Plat of Briese First Addition.

The 7 property owners within 1000'; and listed within the certified abstractor's affidavit; were notified by letter of the public hearing. As of 3/1/18, no comments have been received. All pertinent county departments, local utility companies and regulatory agencies were provided copies of the platting and asked to provide comment. As of 3/1/18, no comments have been received.

On Monday, 2/26/18, the Zoning Commission voted unanimously in favor of the Briese First Addition final plat with no conditions.

No financial impact as application fees offset administrative and legal publication expense.

IF THERE IS A CONTRACT INVOLVED IN THE AGENDA ITEM, HAS THE CONTRACT BEEN SUBMITTED AT LEAST ONE WEEK PRIOR AND ANSWERED WITH A REVIEW BY THE COUNTY ATTORNEY'S OFFICE?

Yes 🛛 No 🗆

RECOMMENDATION:

Receive the recommendation from the Zoning Commission and approve the resolution accepting and approving the final plat of the Briese First Addition, minor subdivision.

ACTION REQUIRED / PROPOSED MOTION:

Motion to receive the recommendation from the Zoning Commission and approve the resolution accepting and approving the final plat of the Briese First Addition, minor subdivision.



WOODBURY COUNTY COMMUNITY & ECONOMIC DEVELOPMENT

620 DOUGLAS STREET – SIOUX CITY, IA 51101 David Gleiser · Director · dgleiser@woodburycountyiowa.gov Dan Priestley · Zoning Coordinator · dpriestley@woodburycountyiowa.gov Dawn Norton · Sr. Clerk · dnorton@woodburycountyiowa.gov Telephone (712) 279-6609 Fax (712) 279-6530

To: Woodbury County Board of Supervisors

From: David Gleiser, Dept. of Community & Economic Development

Re: Board of Supervisors Meeting on Tuesday, March 6, 2018

Date: March 1, 2018

Briese First Addition

Minor Subdivision Proposal

Linda L. O'Connell, Paul F. Briese, Brian D. Briese, Patricia J. Briese, Peggy A. Briese and Lori M. Briese, and Patricia J. Briese as Personal Representative of the Estate of Fred August Briese, Jr., Deceased, Woodbury County Probate No. ESPR054085, proposes to subdivide GIS Parcels: 884301100005, 884301100007, and 884301251003. They intend to subdivide 77.44 acres into five lots for sale purposes.

This property is zoned AP (Agricultural Preservation). The property is located in government lots 4, 5, 8, and 9 of Section 1, T88N, R43W (Kedron Township) of the 5th P.M. (GIS Parcels: 884301100005, 884301100007, 884301251003), an addition to Woodbury County, Iowa.



WOODBURY COUNTY, IOWA

WOOLDOIG: SUBJECT
MINOR SUBDIVISION APPLICATION
Applicant: Patricia Briese, Personal Representatue of Fred Breise Estate (Name of Owner)
Mailing Address: 1650 160th Street, Correctionville IA 51016
Property Address: 1650 160 th St. Correctionville IA 51016 Street City or Town State and Zip + 4
Phone Number: <u>112-330-2368</u> E-mail Address <u>Patricia</u> . jane, briese a gmouil, com Gover Lots 4,5,8,9 Duarter, Section
To subdivide land located in the
Township 88 Range 43 Civil Township Kedron
GIS Parcel # 3843011 00005, 8843 01251003, 8843 011 00007
Name of Subdivision: Briese First Addition
Subdivision Area in Acres 77.44 Number of Lots 5
Attachments:
1. Ten (10) copies of grading plans; if required.
 Twenty six (26) copies of final plat (Complete per Section 4.01 of the Subdivision Ordinance).
3. An attorney's opinion of the abstract.
 4. A Certified Abstractor's certificate to include: a. Legal description of proposed subdivision. b. Plat showing clearly the boundaries of the subdivision. c. A list of names, mailing addresses (including the ZIP + 4), and legal descriptions of all property owners within 1000'.
5. Proof of Corn Suitability Rating (CSR) for land to be subdivided.
Gevit Lat 9 = 80.7
Gavit Lat 4 = 49.1
Gouil Lots 51 8 = N.A.
I hereby grant permission to the Woodbury County Zoning Staff and elected or appointed officials to conduct on-site inspections.
Action on Application:
Zoning Administrator
For Office Use Only:
Zoning District AP Flood District X Date 1-2-18 No. 6287
Application Fee <u>250</u> 4 Lots or less \$200); 5 Lots or more (\$250 plus \$5 per Lot)

=

Beacon[™] Woodbury County, IA / Sioux City

Summary

Parcel ID	884201100005
	884301100005
Alternate ID	787320
Property Address	N/A
Sec/Twp/Rng	1-88-43
Brief Tax Description	EX TRACT N OF HWY FOR PARK GOVT LOT4 1-88-43
	(Note: Not to be used on legal documents)
Deed Book/Page	
Contract Book/Page	
Gross Acres	28.31
Net Acres	28.31
Adjusted CSR Pts	1321.04
Class	A - Agriculture
	(Note: This is for tax purposes only. Not to be used for zoning.)
District	KERV - KEDRON/RIVER VALLEY
School District	RIVER VALLEY
Neighborhood	N/A
Main Area Square Feet	N/A

Owner

Deed Holder	Contract Holder	MallingAddress
Briese Fred A		
1104 Sunshine Run		
Arnolds Park IA 51331		

Land

Lot Area 28.31 Acres ; 1,233,184 SF

Valuation

		2017	2016	2015	2014	2013
	Classification	Agriculture	Agriculture	Agricultural	Agricultural	Agricultural
t	Assessed Land Value	\$46,010	\$47,070	\$47,070	\$47,070	\$40,770
t	Assessed Building Value	\$0	\$0	\$0	\$0	\$0
+	Assessed Dwelling Value	\$0	\$0	\$0	\$0	\$0
+	Exempt Value	\$0	\$0	\$0	\$0	\$0
=	Gross Assessed Value	\$46,010	\$47,070	\$47,070	\$47,070	\$40,770
-	Exempt Value	\$0	\$0	\$0	\$0	\$0
=	Net Assessed Value	\$46,010	\$47,070	\$47,070	\$47,070	\$40,770

No data available for the following modules: Residential Dwellings, Commercial Buildings, Agricultural Buildings, Yard Extras, Sales, Permits, 2017 Valuation (Sioux Gty), Valuation History (Sioux Gty), Iowa Land Records, Photos, Sketches.

The maps and data available for access at this website are provided "as is" without warranty or any representation of accuracy, timeliness, or completeness. There are no warranties, expressed or implied, as to the appropriate use of the maps and data or the fitness for a particular purpose. The maps and associated data at this website do not represent a survey. No liability is assumed for the accuracy of the data delineated on any map, either expressed or implied.

https://beacon.schneidercorp.com/Application.aspx?AppID=10&LayerID=108&PageTypeID=4&PageID=193&KeyValue=884301100005

Last Data Upload Data: 1/17/2018, 10:24:13 PM



Corporation

Beacon[™] Woodbury County, IA / Sioux City

Summary

Parcel ID Alternate ID Property Address Sec/Twp/Rng Brief Tax Description	884301100007 787350 N/A 1-88-43 ALL OF GOVT LOT9 1-88-43 (Note: Not to be used on legal documents)
Deed Book/Page	······
Contract Book/Page	
Gross Acres	40.00
Net Acres	40.00
Adjusted CSR Pts	2993.63
Class	A - Agriculture
	(Note: This is for tax purposes only, Not to be used for zoning.)
District	KERV - KEDRON/RIVER VALLEY
School District	RIVER VALLEY
Neighborhood	N/A
	N/A
Main Area Square Feet	IVA

Owner

Deed Holder	Contract Holder	MailingAddress
Briese Fred A 1104 Sunshine Run		
Arnolds Park IA 51331		

Land

Lot Area 40.00 Acres; 1,742,400 SF

Valuation

		2017	2016	2015	2014	2013
	Classification	Agriculture	Agriculture	Agricultural	Agricultural	Agricultural
+	Assessed Land Value	\$104,270	\$106,440	\$106,440	\$106,440	\$132,000
+	Assessed Building Value	\$0	\$0	\$0	\$0	\$0
+	Assessed Dwelling Value	\$0	\$0	\$0	\$0	\$0
+	Exempt Value	\$0	\$0	\$O	\$0	\$0
=	Gross Assessed Value	\$104,270	\$106,440	\$106,440	\$106,440	\$132,000
-	Exempt Value	\$ 0	\$0	\$0	\$0	\$0
-	Net Assessed Value	\$104,270	\$106,440	\$106,440	\$106,440	\$132,000

No data available for the following modules: Residential Dwellings, Commercial Buildings, Agricultural Buildings, Yard Extras, Sales, Permits, 2017 Valuation (Sioux City), Valuation History (Sioux City), Iowa Land Records, Photos, Sketches.

The maps and data available for access at this website are provided "as is" without warranty or any representation of accuracy, timeliness, or completeness. There are no warranties, expressed or implied, as to the appropriate use of the maps and data or the fitness for a particular purpose. The maps and associated data at this website do not represent a survey. No liability is assumed for the accuracy of the data delineated on any map, either expressed or implied.

Last Data Upload Data: 1/17/2018, 10:24:13 PM



Developed by The Schneider Corporation

BeaconTM Woodbury County, IA / Sioux City

Summary

Parcel ID Alternate ID	884301251003 787178
Property Address	1650 160TH ST CORRECTIONVILLE IA 51016
Sec/Twp/Rng	1-88-43
Brief Tax Description	KEDRON TOWNSHIP AN IRREG TCT IN PT OF GOVT LOT 5 & GOVT LOT 8 IN 1-8 43 COM AT 5E COR OF GOVT LOT 8 THNC W 709.50 TO POB: THNC N 577.50, THNC NWLY 519.36, THNC NE 410.81 TO W BANK OF LITTLE SIOUX RIVER, THN NWLY ALONG W BANK OF LITTLE SIOUX RIVER TO W (Note: Not to be used on legal documents)
Deed Book/Page Contract Book/Page	697-14 (3/5/1952)
Gross Acres Net Acres	22.30 22.30
Adjusted CSR Pts	378.83
Class	A - Agriculture; AD - Ag Dwelling
District	(Note: This is for tax purposes only. Not to be used for zoning.) KERV - KEDRON/RIVER VALLEY
School District	RIVER VALLEY
Neighborhood	N/A
Main Area Square Feet	N/A
Owner	
Deed Holder	Contract Holder
Briese Fred A 1104 Sunshine Ru Arnolds Park IA 51	
Land	
Lot Area 22.30	\ares ; 971,388 SF
Residential Dwe	llings
Residential Dwelli	
Occupancy Style	Single-Family / Owner Occupied 1 Story Frame
Architectural Style	
Year Built Condition	1966 Normal
Grade what's this?	4+10
Roof	Mtl/Gable
Flooring	L/C
Foundation Exterior Material	Conc WD/HD/BD
Interior Material	Drwl
Brick or Stone Ven	
Total Gross Living Attic Type	
Number of Rooms	None; 5 above; 3 below
Number of Bedroo	
Basement Area Ty	
Basement Area Basement Finished	1,232
Plumbing	1 Three Quarter Bath; 1 Base Plumbing (Full ;
Appliances	1 Range Unit;
Central Air Heat	No Yes
Fireplaces	165
Porches	
Decks	
Additions Garages	
Main Area Square	Feet 1232
Agricultural Buil	dines



Mailing Address

Agricu	Itural	Buil	dings
--------	--------	------	-------

Plot#	Туре	Description	Width	Length	Year Bullt	BuildingCount
0	Lean-To	LEAN-TO	16	46	1950	1
0	Bin - Grain Storage (Bushel)	BIN (2EA)	30	19	1980	2

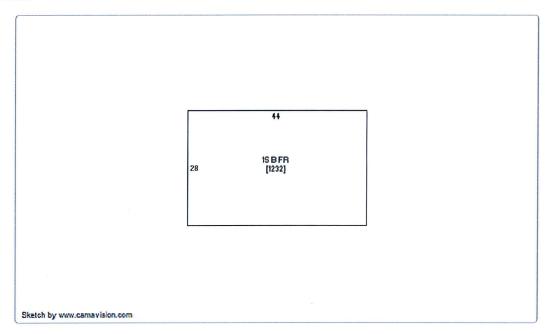
Valuation

	2017	2016
Classification	Agriculture/Ag Dwelling	Agriculture / Ag Dwelling
+ Assessed Land Value	\$13,200	\$17,160
+ Assessed Building Value	\$6,550	\$8,360
+ Assessed Dwelling Value	\$64,170	\$59,900
+ Exempt Value	\$0	\$0
= Gross Assessed Value	\$83,920	\$85,420
- Exempt Value	\$0	\$0
 Net Assessed Value 	\$83,920	\$85,420

Photos



Sketches



	(A)BIN NML
	(2)LEAN TO NAY
Sketch by www.camavision.com	HOUSE

No data available for the following modules: Commercial Buildings, Yard Extras, Sales, Permits, 2017 Valuation (Sioux City), Valuation History (Sioux City), Iowa Land Records.

The maps and data available for access at this website are provided "as is" without warranty or any representation of accuracy, timeliness, or completeness. There are no warranties, expressed or implied, as to the appropriate use of the maps and data or the fitness for a particular purpose. The maps and associated data at this website do not represent a survey. No liability is assumed for the accuracy of the data delineated on any map, either expressed or implied.

Last Data Upload Data: 1/17/2018, 10:24:13 PM



Developed by The Schneider Corporation

RESOLUTION NUMBER 2018-05

Resolution accepting and approving the Final Plat of Briese First Addition to Woodbury County, Iowa.

COUNCILPERSON Sanderson moved for the adoption of the following resolution:

Whereas, the Planning and Zoning Commission and the City Council of the City of Correctionville, Iowa have reviewed the Final Plat of Briese First Addition to Woodbury County, Iowa, and whereas the Final Plat of Briese First Addition to Woodbury County, Iowa has been recommended for approval by the Planning and Zoning Commission. Now, therefore be, and it is, resolved by the City Council of the City of Correctionville, Iowa, that said Final Plat of Briese First Addition to Woodbury County, Iowa, as hereto attached and forming part of this Resolution be, and the same hereby is, accepted and approved.

COUNCILPERSON Petty seconded the motion to adopt the foregoing resolution, and upon the question being put and the roll being called, the following Councilpersons voted:

AYE: Beazley, Hill, McCrea, Petty, Sanderson.

NAY: None.

ABSENT: None

PASSED AND APPROVED THIS 8th DAY OF JANUARY, 2018.

: \$\$

NATHAN HEILMAN, Mayor

ATTEST: **CARLA MATHERS, City Clerk**

STATE OF IOWA

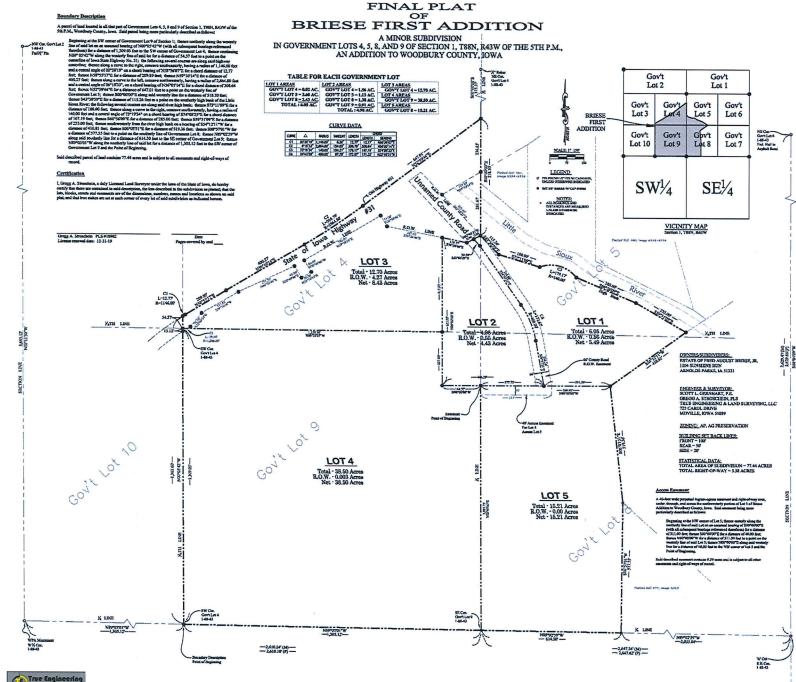
COUNTY OF WOODBURY

I, Carla Mathers, Clerk of the City of Correctionville, Iowa, do hereby certify that the foregoing is a full. true, and correct conv of a Resolution accepting and approving the Final Plat of Briese First Addition to Weodbury County, Ibwa, which said Resolution was adopted by the City Council of said City on the HC day of 2018 and approved by the Mayor of said City on said date all as full, true and complete as the same appears of record in the Office of said City Clerk.

NATHAN HEILMAN, Mayor

ATTEST:

CARLA MATHERS, City Clerk



True Engineering

A parcel of land located in all that part of Government Lots Four (4), Five (5), Eight (8) and Nine (9) of Section One (1), Township Eighty-eight (88) North, Range Forty-three (43), West of the 5th P.M., Woodbury County, Iowa. Said parcel being more particularly described as follows: Beginning at the Southwest corner of Government Lot Nine (9) of section One (1); thence Northerly along the Westerly line of said Lot on an assumed bearing of North Zero Degrees Five Minutes Forty-two Seconds (N 00°05'42"). West (with all subsequent bearings referenced therefrom) for a distance of One Thousand Three Hundred Nine and Three Hundredths Feet (1,309.03') to the Southwest corner of Government Lot Four (4); thence continuing North Zero Degrees Five Minutes Forty-two Seconds (N 00°05'42") West along the Westerly line of said Lot for a distance of Fifty-four and Fifty-seven Hundredths Feet (54.57') to the point on the centerline of Iowa State Highway No. 31; the following several courses are along said highway centerline: thence along a curve to the right, concave Southeasterly, having a radius of One Thousand One Hundred Forty-six Feet (1,046.00') and a central angle of Zero Degrees Thirty-eight Minutes Nineteen Seconds (00°38'19") on a chord bearing of North Fifty-eight Degrees Thirty-six Minutes Seven Seconds (N 58°36'07") East for a chord distance of Twelve and Seventy-seven Hundredths Feet (12.77'); thence North Fifty-eight Degrees Fifty-five Minutes Seventeen Seconds (N 58°55'17") East for a distance of Two Hundred Nine and Eighty-nine Hundredths Feet (209.89'); thence North Fifty-nine Degrees Ten Minutes Fourteen Seconds (N 59°10'14") East for a distance of Four Hundred Twenty-seven Hundredths Feet (400.27'); thence along a curve to the left, concave Northwesterly, having a radius of Two Thousand Eight Hundred Sixty-four and Eighty Hundredths Feet (2,864.80') and a central angle of Six Degrees Ten Minutes Thirty-three Seconds (00°10'33"), on a chord bearing of North Fifty-six Degrees Five Minutes Fourteen Seconds (N 56°05'14") East for a chord distance of Three Hundred Eight and Sixty-four Hundredths Feet (308.64'); thence North Fifty-two Degrees Fifty-nine Minutes Forty-four Seconds (N 52°59'44") East for a distance of Six Hundred Forty-seven and One Hundredths Feet (647.01') to a point on the Westerly line of Government Lot Five (5); thence South Zero Degrees Zero Minutes Zero Seconds (S 00°00'00") East along said Westerly line for a distance of Five Hundred Eighteen and Thirty Hundredths Feet (518.30³); thence South Forty-three Degrees Thirty Minutes Fifty-nine Seconds (S 43°30'59') East for a distance of One Hundred Fifteen and Twenty-six Hundredths Feet (115.26') to a point on the Southerly high bank of the Little Sioux River; the following several courses are along said river high bank; thence South Seventy-three Degrees Eleven Minutes Nine Seconds (S 73°11'09") East for a distance of One Hundred Eighteen Feet (118.00'); thence along a curve to the right, concave Southwesterly, having a radius of One Hundred Forty Feet (140.00') and a central angle of Seventy-three Degrees Nineteen Minutes Thirty-four Seconds (73°19'34") on a chord bearing of South Seventy-four Degrees Eight Minutes Twenty-five Seconds (S 74°08'25") East for a chord distance of One Hundred Sixty-seven and Nineteen Hundredths Feet (167.19"); thence South Sixty-six Degrees Fifty-six Minutes Nine Seconds (S 66°56'09") East for a distance of Two Hundred Eighty-five Feet (285.00'); thence South Fifty-nine Degrees Thirty-one Minutes Nine Seconds (S 59°31'09") East for a distance of Two Hundred Fifty-five Feet (255.00'); thence Southwesterly from the river high bank on a bearing of South Fifty-four Degrees Twelve Minutes Eleven Seconds (S 54°12'11") West for a distance of Four Hundred Ten and Eighty-one Hundredths Feet (410.81'); thence South Six Degrees Three Minutes Fifty-one Seconds (S 06°03'51") East for a distance of Five Hundred Nineteen and Thirty-six Hundredths Feet (519.36'); thence Zero Degrees Fifty-seven Minutes One Second (S 00°57'01") West for a distance of Five Hundred Seventy-seven and Fifty-five Hundredths Feet (577.55') to a point on the Southerly line of Government Lot Eight (8); thence North Eighty-nine Degrees Two Minutes Fifty-nine Seconds (N 89°02'59") West along said Southerly line for a distance of Six Hundred Fourteen and Thirty Hundredths Feet (614.30') to the Southeast corner of Government Lot Nine (9); thence North Eighty-nine Degrees Three Minutes One Second (N 89°03'01") West along the Southerly line of said Lot for a distance of One Thousand Three Hundred Five and Twelve Hundredths Feet (1,305.12') to the Southwest corner of Government Lot Nine (9) and the Point of Beginning.

Said described parcel of land contains 77.44 acres.

WOODBURY COUNTY BOARD OF SUPERVISORS AGENDA ITEM(S) REQUEST FORM

Date: 3/1/18

Weekly Agenda Date: 3/6/18

ELECTED OFFICIAL / DEPARTMENT HEAD / CITIZEN: David Gleiser, CED Director					
Receive Recommendation from Zonin	-		Resolution Accepting and		
Approving the Final Plat of JCR Addition, a Minor Subdivision					
	ACTION REQ	UIRED:			
Approve Ordinance	Approve Resoluti	on 🖌	Approve Motion		
Public Hearing	Other: Informatio	nal	Attachments		

EXECUTIVE SUMMARY:

This item presents the Board of Supervisors with the Zoning Commission's recommendation for approval of the JCR Addition, a minor subdivision, and seeks approval of a resolution accepting and approving the final plat.

BACKGROUND:

Joyce Roeschke and Charles Roeschke, Co-Trustees of the Wendel C. Roeschke Irrevocable Trust, propose to subdivide GIS Parcel 884614100004. They intend to subdivide 14.22 acres into two lots. This property is zoned Agricultural Preservation (AP). The current and proposed use of the parent parcel and its structures are permitted under Woodbury County zoning ordinances. Included as supporting material are: the completed subdivision application, respective parcel reports, Lawton City Council resolution 2018-06, and the proposed final plat.

Parcel 884614100004 is located within a flood plain of approximately 53,796 square feet.

The City of Bronson lies within 2 miles of the proposed subdivision and has the right under state statute for extra-territorial review. On 1/24/18, the Bronson City Council by resolution 2018-06 waived formal review of the JCR Addition plat.

The 7 property owners within 1000'; and listed within the certified abstractor's affidavit; were notified by letter of the public hearing. As of 3/1/18, no comments have been received. All pertinent county departments, local utility companies and regulatory agencies were provided copies of the platting and asked to provide comment. As of 3/1/18, no comments have been received.

On Monday, 2/26/18, the Zoning Commission voted unanimously in favor of the JCR Addition final plat with no conditions.

No financial impact as application fees offset administrative and legal publication expense.

IF THERE IS A CONTRACT INVOLVED IN THE AGENDA ITEM, HAS THE CONTRACT BEEN SUBMITTED AT LEAST ONE WEEK PRIOR AND ANSWERED WITH A REVIEW BY THE COUNTY ATTORNEY'S OFFICE?

Yes 🗆 No 🗆

RECOMMENDATION:

Receive the recommendation from the Zoning Commission and approve the resolution accepting and approving the final plat of the JCR Addition, minor subdivision.

ACTION REQUIRED / PROPOSED MOTION:

Motion to receive the recommendation from the Zoning Commission and approve the resolution accepting and approving the final plat of the JCR Addition, minor subdivision.



WOODBURY COUNTY COMMUNITY & ECONOMIC DEVELOPMENT

620 DOUGLAS STREET – SIOUX CITY, IA 51101 David Gleiser · Director · dgleiser@woodburycountyiowa.gov Dan Priestley · Zoning Coordinator · dpriestley@woodburycountyiowa.gov Dawn Norton · Sr. Clerk · dnorton@woodburycountyiowa.gov Telephone (712) 279-6609 Fax (712) 279-6530

To: Woodbury County Board of Supervisors

From: David Gleiser, Dept. of Community & Economic Development

Re: Board of Supervisors Meeting on Tuesday, March 6, 2018

Date: March 1, 2018

JCR Addition

Minor Subdivision Proposal

Joyce Roeschke and Charles Roeschke, Co-Trustees of the Wendel C. Roeschke Irrevocable Trust, proposes to subdivide 14.22 acres into two lots. This property is zoned AP (Agricultural Preservation). The property is located in the Northwest Quarter (NW ¼) of Section 14, T88, R 46W of the 5th P.M., an addition to Woodbury County, Iowa.

GIS Parcel #884614100004 is located within a flood plain of approximately 53,796 square feet.

The current and proposed use of the parent parcel and its structures are permitted under Woodbury County zoning ordinances.





WC	ODBURY C	OUNTY, IOWA		
		ON APPLICATION		
WENDEL C. ROES	SCHKE 1	RREVOCABLE T	RUST.	
Applicant: JOYCE ROESCHE	E & CHAI	RIES ROESCHK	E, co-	TRUSTEES
	Name o	f Owner		
Mailing Address: 1813 EMMET Street	TAVE.	BRONSON	TA	51007
Street	City of	r Town	State a	and Zip + 4
Property Address: 1813 Enner Street	TAJE.	BRONSON	IA	51007
Street	City of	r Town	State a	and Zip + 4
Ph/Cell #: CHARLES 712 301-64190 E	o e-mail Address	:		
To subdivide land located in the $\underbrace{N}{\mathbb{N}}$	J Quarter of	Section 14 - 8	8-46	
Civil Township FLOYD GIS Parcel # 884614100004				
Name of Subdivision: $\bigcirc CR$ A	ODITION	J		
Subdivision Area in Acres 14.22	-	_Number of Lots	2	
Attachments:				

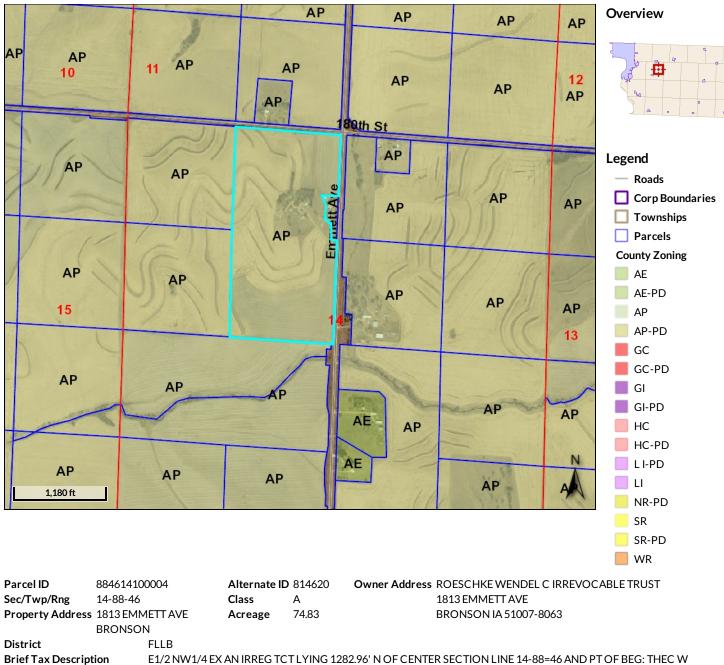
- 1. Ten (10) copies of grading plans; if required.
- 2. Twenty six (26) copies of final plats (Complete per Section 4.01 of the Subdivision Ordinance).
- 3. An attorney's opinion of the abstract.
- 4. A Certified abstractor's certificate to include:
 - a. Legal description of proposed subdivision.
 - b. Plat showing clearly the boundaries of the subdivision.
 - c. A list of names, mailing addresses (including the ZIP + 4), and legal descriptions of all property owners within 1000'.

Surveyor: _	ALAN	FACAN	Ph/Cell:	712	539-1471
Attorney:	ROBERT	RELIAN	Ph/Cell:		255-1085

I hereby grant permission to the Woodbury County Zoning Staff and elected or appointed officials to conduct on-site inspections.

	Owner's Signature: ALAN FACAN FOR and NER
	Zoning Director:
For Office Use Only:	Jand Olm
Zoning District AP	Flood District_XDateDateNoNoD294
Application Fee	4 Lots or less (\$200) $\cancel{200}$
	5 Lots or more (\$250 plus \$5 per lot)

Beacon[™] Woodbury County, IA / Sioux City



E1/2 NW1/4 EX AN IRREG TCT LYING 1282.96' N OF CENTER SECTION LINE 14-88=46 AND PT OF BEG: THEC W 100.20 FT THEC NW 210 FT THE C W 28.48 F T THEC NWLY 39.35 FT THEC N 175.33 FT THEC NWLY 24 DEGREES 124.03 FT T HEC E 236.68 FT TO E LINE NW 1/4 THEC S 549.3 (Note: Not to be used on legal documents)

Date created: 1/26/2018 Last Data Uploaded: 1/25/2018 7:06:47 PM



Developed by The Schneider Corporation

Beacon[™] Woodbury County, IA / Sioux City

Summary

Parcel ID Alternate ID	884614100004 814620
Property	1813 EMMETT AVE
Address	BRONSON IA 51007
Sec/Twp/Rng	14-88-46
Brief	E1/2 NW1/4 EX AN IRREG TCT LYING 1282.96' N OF CENTER SECTION LINE 14-
Tax Description	88=46 AND PT OF BEG: THEC W 100.20 FT THEC NW 210 FT THE C W 28.48 FT THEC NWLY 39.35 FT THEC N 175.33 FT THEC NWLY 24 DEGREES 124.03 FT THE
	E 236.68 FT TO E LINE NW 1/4 THEC S 549.3
Deed	(Note: Not to be used on legal documents) 0-0 (8/9/1972)
Book/Page	0-0 (0/ 7/ 177 2)
Contract	
Book/Page	
Gross Acres	74.83
Net Acres	74.83
Adjusted CSR	2953.1
Pts	2750.1
Class	A - Agriculture: AD - Ag Dwelling
0.000	(Note: This is for tax purposes only. Not to be used for zoning.)
District	FLLB - FLOYD/LAWTON-BRONSON
School District	LAWTON-BRONSON
Neighborhood	N/A
Main Area	N/A
Square Feet	



Owner

Deed Holder	Contract Holder	Mailing
Roeschke Wendel C Irrevocable Tru	st	
1813 Emmett Ave		
Bronson IA 51007-8063		

Land

Lot Area 74.83 Acres ; 3,259,595 SF

Residential Dwellings

Residential Dwelling Occupancy Single-Family / Owner Occupied Style 1 Story Frame Architectural Style N/A Year Built 1910 Condition **Below Normal** Grade what's this? 4-10 Roof Asph / Gable Flooring L Foundation TILE **Exterior Material** HARD BD Interior Material Plas **Brick or Stone Veneer** 1,074 SF **Total Gross Living Area** Attic Type None; Number of Rooms 4 above; 1 below Number of Bedrooms 2 above; 0 below Basement Area Type 1/4 **Basement Area** 269 **Basement Finished Area** Plumbing 1 Base Plumbing (Full; Appliances **Central Air** No Heat Yes Fireplaces 1S Frame Enclosed (72 SF); Porches Decks Additions Garages Main Area Square Feet 1074

Mailing Address

Agricultural Buildings

Plot #	Туре	Description	Width	Length	Year Built	Building Count
0	Poultry House	HEN HOUSE	18	32	1960	1
0	Shed	SHED	12	14	1950	1
0	Barn - Flat	BARN	30	32	1950	1
0	Shed - Loafing	CATTLE SHED	20	32	1950	1
0	Swine Finish and Farrow (Old Style)		20	30	1950	1
0	Bin - Grain Storage (Bushel)		24	21	1986	1
0	Bin - Grain Storage (Bushel)		0	0	1960	1
0	Steel Utility Building	MACHINE SHED	30	20	1994	1

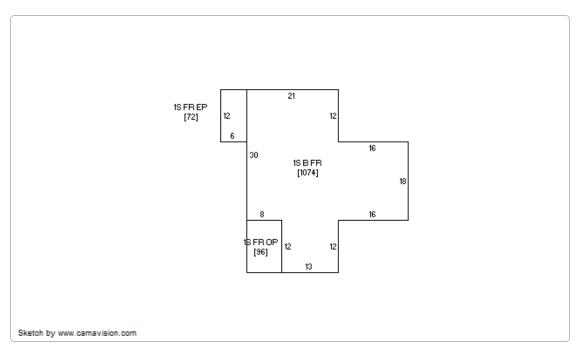
Valuation

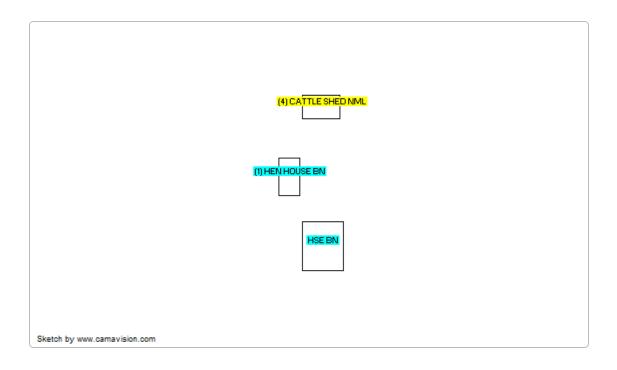
	2017	2016	2015	2014	2013
Classification	Agriculture / Ag Dwelling	Agriculture / Ag Dwelling	Agricultural	Agricultural	Agricultural
+ Assessed Land Value	\$102,860	\$128,280	\$128,280	\$128,280	\$135,130
+ Assessed Building Value	\$8,870	\$11,280	\$11,280	\$15,210	\$15,210
+ Assessed Dwelling Value	\$32,970	\$31,320	\$31,320	\$29,270	\$29,270
+ Exempt Value	\$O	\$0	\$0	\$0	\$0
= Gross Assessed Value	\$144,700	\$170,880	\$170,880	\$172,760	\$179,610
- Exempt Value	\$0	\$0	\$0	\$0	\$0
= Net Assessed Value	\$144,700	\$170,880	\$170,880	\$172,760	\$179,610

Photos



Sketches





No data available for the following modules: Commercial Buildings, Yard Extras, Sales, Permits, 2017 Valuation (Sioux City), Valuation History (Sioux City), Iowa Land Records.

The maps and data available for access at this website are provided "as is" without warranty or any representation of accuracy, timeliness, or completeness. There are no warranties, expressed or implied, as to the appropriate use of the maps and data or the fitness for a particular purpose. The maps and associated data at this website do not represent a survey. No liability is assumed for the accuracy of the data delineated on any map, either expressed or implied.

Last Data Upload Data: 1/25/2018, 6:06:47 PM



Developed by The Schneider Corporation

Resolution 2018-06 City of Lawton

*Whereas t*he City has received a request to waive formal extraterritorial review of JCR Addition to Woodbury County located in the East half of the North West Quarter Section 14, Township 88 North, Range 46 West of the 5th P.M. And;

Whereas the subdivision consists of two lots on an existing county road More than 1 mile from the City of Lawton. And,

Whereas, the City has previously reduced by City Code amendment its area of extraterritorial review from two miles to one mile and such described land lies beyond the one mile area for review

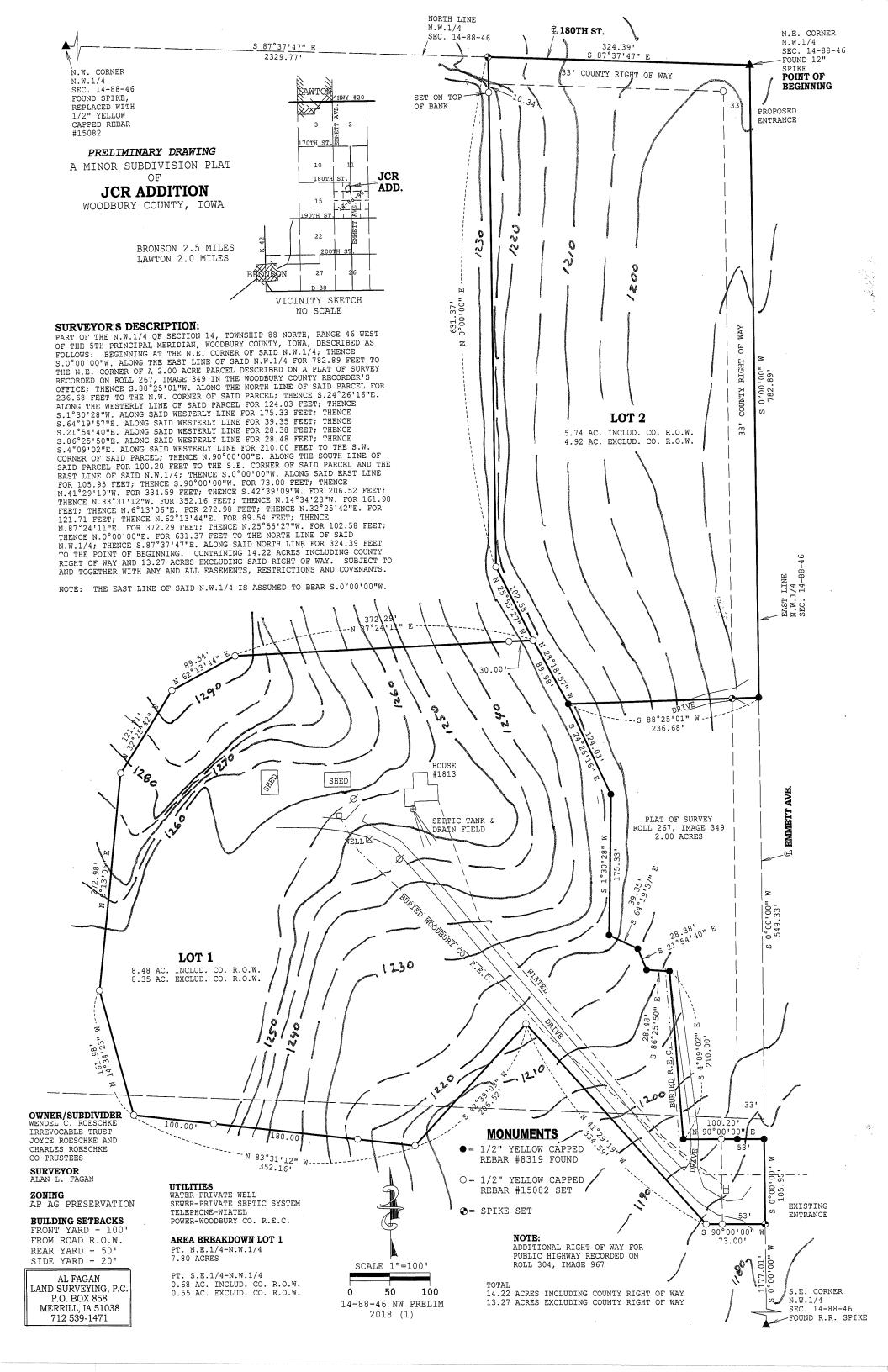
Therefor Be it Resolved the City of Lawton waives formal review of the Plat of JCR Addition to Woodbury County, Iowa.

Passed this 24th day of January 2018 by the Lawton City Council.

inshen't

Carla Eidenshink, Clerk

Dale R. Erickson, Mayor



Part of the Northwest Quarter (NW 1/4) of Section Fourteen (14), Township Eighty-eight (88) North, Range Forty-six (46) West of the 5th P.M., Woodbury County, Iowa, described as follows: Beginning at the Northeast corner of said Northwest Quarter (NW 1/4); thence South Zero Degrees Zero Minutes Zero Seconds (S 00°00'00") West along the East line of said Northwest Quarter (NW 1/4) for Seven Hundred Eighty-two and Eighty-nine Hundredths Feet (782.89') to the Northeast corner of a Two (2.00) Acre parcel described on a Plat of Survey recorded on Roll 267, Image 349 in the Woodbury County Recorder's Office; thence South Eighty-eight Degrees Twenty-five Minutes One Second (S 88°25'01") West along the North line of said parcel for Two Hundred Thirty-six and Sixty-eight Hundredths Feet (236.68') to the Northwest corner of said parcel; thence South Twenty-four Degrees Twenty-six Minutes Sixteen Seconds (S 24°26'16") East along the Westerly line of said parcel for One Hundred Twenty-four and Three Hundredths Feet (124.03'); thence South One Degree Thirty Minutes Twenty-eight Seconds (S 01°30'28") West along said Westerly line for One Hundred Seventy-five and Thirty-three Hundredths Feet (175.33'); thence South Sixty-four Degrees Nineteen Minutes Fifty-seven Seconds (S 64°19'57") East along said Westerly line for Thirty-nine and Thirty-five Hundredths Feet (39.35'); thence South Twenty-one Degrees Fifty-four Minutes Forty Seconds (S 21°54'40") East along said Westerly line for Twenty-eight and Thirty-eight Hundredths Feet (28.38'); thence South Eighty-six Degrees Twenty-five Minutes Fifty Seconds (S 86°25'50") East along said Westerly line for Twenty-eight and Forty-eight Hundredths Feet (28.48'); thence South Four Degrees Nine Minutes Two Seconds (S 04°09'02") East along said Westerly line for Two Hundred Ten Feet (210.00') to the Southwest corner of said parcel; thence North Ninety Degrees Zero Minutes Zero Seconds (N 90°00'00") East along the South line of said parcel for One Hundred and Twenty Hundredths Feet (100.20') to the Southeast corner of said parcel and the East line of said Northwest Quarter (NW 1/4); thence South Zero Degrees Zero Minutes Zero Seconds (S 00°00'00") West along said East line for One Hundred Five and Ninety-five Hundredths Feet (105.95'); thence South Ninety Degrees Zero Minutes Zero Seconds (S 90°00'00") West for Seventy-three Feet (73.00'); thence North Forty-one Degrees Twenty-nine Minutes Nineteen Seconds (N 41°29'19") West for Three Hundred Thirty-four and Fifty-nine Hundredths Feet (334.59'); thence South Forty-two Degrees Thirty-nine Minutes Nine Seconds (S 42°39'09") West for Two Hundred Six and Fifty-two Hundredths Feet (206.52'); thence North Eighty-three Degrees Thirty-one Minutes Twelve Seconds (N 83°31'12") West for Three Hundred Fifty-two and Sixteen Hundredths Feet (352.16'); thence North Fourteen Degrees Thirty-four Minutes Twenty-three Seconds (N 14°34'23") West for One Hundred Sixty-one and Ninety-eight Hundredths Feet (161.98'); thence North Six Degrees Thirteen Minutes Six Seconds (N 06°13'06") East for Two Hundred Seventy-two and Ninety-eight Hundredths Feet (272.98'); thence North Thirty-two Degrees Twenty-five Minutes Forty-two Seconds (N 32°25'42") East for One Hundred Twenty-one and Seventy-one Hundredths Feet (121.71'); thence North Sixty-two Degrees Thirteen Minutes Forty-four Seconds (N 62°13'44") East for Eighty-nine and Fifty-four Hundredths Feet (89.54'); thence North Eighty-seven Degrees Twenty-four Minutes Eleven Seconds (N 87°24'11") East for Three Hundred Seventy-two and Twenty-nine Hundredths Feet (372.29'); thence North Twenty-five Degrees Fifty-five Minutes Twenty-seven Seconds (N 25°55'27") West for One Hundred Two and Fiftyeight Hundredths Feet (102.58'); thence North Zero Degrees Zero Minutes Zero Seconds (N 00°00'00") East for Six Hundred Thirty-one and Thirty-seven Hundredths Feet (631.37') to the North line of said Northwest Quarter (NW 1/4); thence South Eighty-seven Degrees Thirty-seven Minutes Forty-seven Seconds (S 87°37'47") East along said North line for Three Hundred Twenty-four and Thirty-nine Hundredths Feet (324.39') to the point of beginning. Containing 14.22 acres including County right of way and 13.27 acres excluding said right of way.

Note: The East line of said NW ¼ is assumed to bear S 0°00'00" W.

WOODBURY COUNTY BOARD OF SUPERVISORS AGENDA ITEM(S) REQUEST FORM

#12c

Date: 3/1/18

Weekly Agenda Date: 3/6/18

ELECTED OFFICIAL / DEPARTMENT HEAD / CITIZEN: David Gleiser, CED Director							
Request for Directive on Zoning Ordinance for Sale and Use of Fireworks							
ACTION REQUIRED:							
Approve Ordinance	Approve Resolut	tion	Approve Motion				
Public Hearing	Other: Information	onal	Attachments				

EXECUTIVE SUMMARY:

This item presents the Board of Supervisors with information regarding the need to amend the county's zoning ordinance for the sale and use of fireworks in unincorporated Woodbury County. It also requests the Board's approval for the Zoning Commission and Board of Adjustment to make recommendations on such amendments.

BACKGROUND:

Fireworks legislation was signed into lowa law on 5/9/17 (Iowa Code 727.2 Fireworks, 2018). Iowa law grants counties and cities the authority to limit the use of fireworks via ordinance or resolution.

It is apparent that each community has their own perspectives in terms of offering reasonable requirements concerning the sale and use of fireworks. Since the State of Iowa allows for the sale and use of fireworks, Woodbury County needs to add the sale of fireworks to the Zoning Ordinance (2008) within its Land Use Summary Table of Allowed Uses. Based on the county's general development plan and the purposes of each zoning district, a determination needs to be made that includes the most appropriate zoning district or districts to allow the sale and use of fireworks.

The Board of Supervisors may also by ordinance amend the allowed time frame for the use of fireworks allowed by Iowa law.

0

IF THERE IS A CONTRACT INVOLVED IN THE AGENDA ITEM, HAS THE CONTRACT BEEN SUBMITTED AT LEAST ONE WEEK PRIOR AND ANSWERED WITH A REVIEW BY THE COUNTY ATTORNEY'S OFFICE?

Yes 🛛 No 🗆

RECOMMENDATION:

Direct the Zoning Commission and Board of Adjustment to develop recommendations on the county's zoning ordinance as it relates to the sale and use of fireworks.

ACTION REQUIRED / PROPOSED MOTION:

Motion to direct the Zoning Commission and Board of Adjustment to develop recommendations on the county's zoning ordinance as it relates to the sale and use of fireworks.

727.2 Fireworks.

1. Definitions. For purposes of this section:

a. "Consumer fireworks" includes first-class consumer fireworks and second-class consumer fireworks as those terms are defined in section 100.19, subsection 1. "Consumer fireworks" does not include novelties enumerated in chapter 3 of the American pyrotechnics association's standard 87-1 or display fireworks enumerated in chapter 4 of the American pyrotechnics association's standard 87-1.

b. "Display fireworks" includes any explosive composition, or combination of explosive substances, or article prepared for the purpose of producing a visible or audible effect by combustion, explosion, deflagration, or detonation, and includes fireworks containing any explosive or flammable compound, or other device containing any explosive substance. "Display fireworks" does not include novelties or consumer fireworks enumerated in chapter 3 of the American pyrotechnics association's standard 87-1.

c. "*Novelties*" includes all novelties enumerated in chapter 3 of the American pyrotechnics association's standard 87-1, and that comply with the labeling regulations promulgated by the United States consumer product safety commission.

2. Display fireworks.

a. A person, firm, partnership, or corporation who offers for sale, exposes for sale, sells at retail, or uses or explodes any display fireworks, commits a simple misdemeanor, punishable by a fine of not less than two hundred fifty dollars. However, a city council of a city or a county board of supervisors may, upon application in writing, grant a permit for the display of display fireworks by municipalities, fair associations, amusement parks, and other organizations or groups of individuals approved by the city or the county board of supervisors when the display fireworks will be handled by a competent operator, but no such permit shall be required for the display of display fireworks at the Iowa state fairgrounds by the Iowa state fair board, at incorporated county fairs, or at district fairs receiving state aid. Sales of display fireworks for such display may be made for that purpose only.

b. (1) A person who uses or explodes display fireworks while the use of such devices is prohibited or limited by an ordinance or resolution adopted by the county or city in which the firework is used commits a simple misdemeanor, punishable by a fine of not less than two hundred fifty dollars.

(2) A person who uses or explodes display fireworks while the use of such devices is suspended by an order of the state fire marshal commits a simple misdemeanor, punishable by a fine of not less than two hundred fifty dollars.

3. Consumer fireworks and novelties.

a. A person or a firm, partnership, or corporation may possess, use, or explode consumer fireworks in accordance with this subsection and subsection 4.

b. A person, firm, partnership, or corporation who sells consumer fireworks to a person who is less than eighteen years of age commits a simple misdemeanor, punishable by a fine of not less than two hundred fifty dollars. A person who is less than eighteen years of age who purchases consumer fireworks commits a simple misdemeanor, punishable by a fine of not less than two hundred fifty dollars.

c. (1) A person who uses or explodes consumer fireworks or novelties while the use of such devices is prohibited or limited by an ordinance adopted by the county or city in which the fireworks are used commits a simple misdemeanor, punishable by a fine of not less than two hundred fifty dollars.

(2) A person who uses or explodes consumer fireworks or novelties while the use of such devices is suspended by an order of the state fire marshal commits a simple misdemeanor, punishable by a fine of not less than two hundred fifty dollars.

4. Limitations.

a. A person shall not use or explode consumer fireworks on days other than June 1 through July 8 and December 10 through January 3 of each year, all dates inclusive.

b. A person shall not use or explode consumer fireworks at times other than between the hours of 9:00 a.m. and 10:00 p.m., except that on the following dates consumer fireworks shall not be used at times other than between the hours specified:

§727.2, HEALTH, SAFETY, AND WELFARE

(1) Between the hours of 9:00 a.m. and 11:00 p.m. on July 4 and the Saturdays and Sundays immediately preceding and following July 4.

(2) Between the hours of 9:00 a.m. on December 31 and 12:30 a.m. on the immediately following day.

(3) Between the hours of 9:00 a.m. and 11:00 p.m. on the Saturdays and Sundays immediately preceding and following December 31.

c. A person shall not use consumer fireworks on real property other than that person's real property or on the real property of a person who has consented to the use of consumer fireworks on that property.

d. A person who violates this subsection commits a simple misdemeanor. A court shall not order imprisonment for violation of this subsection.

5. Applicability.

a. This section does not prohibit the sale by a resident, dealer, manufacturer, or jobber of such fireworks as are not prohibited by this section, or the sale of any kind of fireworks if they are to be shipped out of the state, or the sale or use of blank cartridges for a show or the theater, or for signal purposes in athletic sports or by railroads or trucks, for signal purposes, or by a recognized military organization.

b. This section does not apply to any substance or composition prepared and sold for medicinal or fumigation purposes.

c. Unless specifically provided otherwise, this section does not apply to novelties.

[C39, §**13245.08 – 13245.10;** C46, 50, 54, 58, 62, 66, 71, 73, 75, 77, §732.17 – 732.19; C79, 81, §727.2]

92 Acts, ch 1163, §120; 99 Acts, ch 153, §22; 2008 Acts, ch 1032, §106; 2017 Acts, ch 115, §10, 12

Referred to in §100.1, §101A.1, §331.301, §331.304, §364.2, §461A.42 Section amended



Woodbury County Sheriff's Office

DAVID A. DREW, SHERIFF

WOODBURY COUNTY JAIL WEEKLY POPULATION REPORT AT 0600 HRS.

LEC 24 HOUR DAILY COUNT

	DAILY		ELECTRONIC		FEDERAL	
DATE	TOTAL	LEC	MONITORING	JUVENILE	PRISONERS	RELEASED
2/1/18	203	186	16	1	11	21
2/2/18	205	187	17	1	11	15
2/3/18	211	193	17	1	11	19
2/4/18	212	194	17	´1	11	11
2/5/18	215	197	17	1	11	17
2/6/18	215	195	19	1	11	17
2/7/18	215	195	19	1	11	18
2/8/18	212	192	19	1	11	24
2/9/18	204	185	18	1	13	26
2/10/18	193	175	17	1	6	35
2/11/18	195	176	18	1	6	13
2/12/18	191	172	18	1	6	13
2/13/18	193	174	18	1	5	15
2/14/18	194	172	19	3	7	17
2/15/18	194	173	18	3	7	13
2/16/18	195	175	17	3	8	23
2/17/18	196	176	17	3	7	23
2/18/18	190	170	17	3	7	21
2/19/18	192	172	17	3	7	12
2/20/18	189	169	17	3	8	15
2/21/18	195	174	18	3	10	17
2/22/18	196	175	18	3	12	31
2/23/18	192	171	18	3	13	28
2/24/18	208	188	17	3	13	17
2/25/18	218	198	17	3	13	13
2/26/18	206	186	17	3	13	30
2/27/18	199	182	14	3	14	31
2/28/18	209	189	17	3	9	19
	0					
	0					
	0					
	5637	5091	488	58	272	554

TOTAL	MALE	FEMALE
207	160	47
202	156	46
212	168	44
205	164	41
214	166	48
212	161	51 -
213	163	50
216	167	49
211	165	46
210	167	43
189	146	43
185	147	38
189	150	39
189	140	49
186	147	39
198	155	43
199	161	38
191	157	34
184	150	34
184	148	36
191	155	36
206	167	39
199	165	34
205	175	30
211	183	28
216	185	31
213	182	31
208	172	36
0		
0		
0		

*Highest population count each day

LEC TOTAL AVG:	200.7
TOTAL INMATE AVG:	221.1