

NOTICE OF MEETING OF THE WOODBURY COUNTY BOARD OF SUPERVISORS (NOVEMBER 30 2021) (WEEK 48 OF 2021)

Live streaming at: https://www.voutube.com/user/woodburvcountviowa Agenda and Minutes available at: www.woodburvcountviowa.gov

Live telephonic access at: 712-224-6014

Rocky L. DeWitt 253-0421

Keith W. Radig 560-6542

Jeremy Taylor 259-7910

Matthew A. Ung 490-7852

Justin Wright 899-9044

itt@woodburvcountviowa.gov

You are hereby notified a meeting of the Woodbury County Board of Supervisors will be held November 30, 2021 at 4:30 p.m. in the Basement of the Courthouse, 620 Douglas Street, Sioux City, Iowa for the purpose of taking official action on the agenda items shown hereinafter and for such other business that may properly come before the Board.

This is a formal meeting during which the Board may take official action on various items of business. If you wish to speak on an item, please follow the seven participation guidelines adopted by the Board for speakers.

- 1. Anyone may address the Board on any agenda item after initial discussion by the Board.
- 2. Speakers will approach the microphone one at a time and be recognized by the Chair.
- 3. Speakers will give their name, their address, and then their statement.
- 4. Everyone will have an opportunity to speak. Therefore, please limit your remarks to three minutes on any one item.
- 5. At the beginning of the discussion on any item, the Chair may request statements in favor of an action be heard first followed by statements in opposition to the action.
- 6. Any concerns or questions you may have which do not relate directly to a scheduled item on the agenda will also be heard under the first or final agenda item "Citizen Concerns."
- 7. For the benefit of all in attendance, please turn off all cell phones and other devices while in the Board Chambers.

AGENDA

4:30 p.m. Call Meeting to Order – Pledge of Allegiance to the Flag – Moment of Silence

> 1. Citizen Concerns Information

> 2. Approval of the agenda Action

Consent Agenda

Items 3 through 5 constitute a Consent Agenda of routine action items to be considered by one motion. Items pass unanimously unless a separate vote is requested by a Board Member.

- 3. Approval of the minutes of the November 23, 2021 meeting
- 4. Approval of claims
- 5. County Treasurer Tina Bertrand
 - a. Approve property tax refund request for parcel #894729102011 in the amount of \$512.00
 - b. Approve property tax refund request for parcel #894730231007 in the amount of \$122.33
 - c. Approve property tax refund request for parcel #894721281024 in the amount of \$1,298.84

End Consent Agenda

	 Community & Economic Development – David Gleiser Receive the final staff report and Planning & Zoning Commission's recommendation from their 11/22/21 meeting 	Action
	 Approve the Homestead 1867 Addition final plat and authorize the Chairman to sign the resolution 	Action
4:40 p.m. (Set time)	7. a. Opening of bids for County Farm Cash Leaseb. Awarding of County Farm Cash Lease to highest bidder	Action Action
	8. Reports on Committee Meetings	nformation
	9. Citizen Concerns	nformation
	10. Board Concerns In	nformation

ADJOURNMENT

Subject to Additions/Deletions

CALENDAR OF EVENTS

WED., DEC. 1	9:00 a.m.	Loess Hills Alliance Stewardship Meeting, Pisgah, Iowa
	10:30 a.m.	Loess Hills Alliance Executive Meeting
	1:00 p.m.	Loess Hills Alliance Board of Directors Meeting,
	3:45 p.m.	Veteran Affairs Meeting, Veteran Affairs Office, 1211 Tri-View Ave.
THU., DEC. 2	10:00 a.m.	COAD Meeting, The Security Institute
FRI., DEC. 3	9:00 a.m.	Hungry Canyons Alliance Quarterly Meeting, 101 Main St., Portsmouth, IA
	9:30 a.m.	SIMPCO Tri-State Legislative Forum, WITCC
WED., DEC. 8	8:05 a.m.	Woodbury County Information Communication Commission, First Floor Boardroom
	10:00 a.m.	STARComm Board Meeting, The Security Institute, WIT Campus
	12:00 p.m.	District Board of Health Meeting, 1014 Nebraska St.
THU., DEC. 9	12:00 p.m.	SIMPCO Board of Directors and Award Ceremony, Holiday Inn Express, Dakota Dunes
	4:00 p.m.	Conservation Board Meeting, Dorothy Pecaut Nature Center, Stone Park
WED., DEC. 15	12:00 p.m.	Siouxland Economic Development Corporation Meeting, 617 Pierce St., Ste. 202
	10:00 a.m.	Siouxland Center for Active Generations Board of Directors Meeting, 313 Cook St.
THU., DEC. 16	4:30 p.m.	Community Action Agency of Siouxland Board Meeting, 2700 Leech Avenue
FRI., DEC. 17	12:00 p.m.	Siouxland Human Investment Partnership Board Meeting Northwest AEA, Room G
WED., DEC. 22	2:30 p.m.	Rolling Hills Community Services Region Governance Board Meeting
THU., DEC. 23	11:00 a.m.	Siouxland Regional Transit Systems (SRTS) Board Meeting, SIMPCO Office, 1122 Pierce
MON., DEC. 27	6:00 p.m.	Zoning Commission Meeting, First Floor Boardroom
TUE., DEC. 28	2:00 p.m.	Decat Board Meeting, Western Hills AEA, Room F
MON., JAN. 3	6:00 p.m.	Board of Adjustment meeting, First Floor Boardroom
WED., JAN. 5,	3:45 p.m.	Veteran Affairs Meeting, Veteran Affairs Office, 1211 Tri-View Ave.
THU., JAN. 6	10:00 a.m.	COAD Meeting, The Security Institute

Woodbury County is an Equal Opportunity Employer. In compliance with the Americans with Disabilities Act, the County will consider reasonable accommodations for qualified individuals with disabilities and encourages prospective employees and incumbents to discuss potential accommodations with the Employer.

Federal and state laws prohibit employment and/or public accommodation discrimination on the basis of age, color, creed, disability, gender identity, national origin, pregnancy, race, religion, sex, sexual orientation or veteran's status. If you believe you have been discriminated against, please contact the Iowa Civil Rights Commission at 800-457-4416 or Iowa Department of Transportation's civil rights coordinator. If you need accommodations because of a disability to access the Iowa Department of Transportation's services, contact the agency's affirmative action officer at 800-262-0003.

NOVEMBER 23, 2021, FORTY-SEVENTH MEETING OF THE WOODBURY COUNTY BOARD OF SUPERVISORS

The Board of Supervisors met on Tuesday, November 23, 2021 at 3:45 p.m. Board members present were Taylor, Ung, De Witt and Radig; Wright was absent. Staff members present were Karen James, Board Administrative Assistant, Dennis Butler, Budget Tax/Analyst, Joshua Widman, Assistant County Attorney, Melissa Thomas, Human Services Director, and Patrick Gill, Auditor/Clerk to the Board.

1. Motion by De Witt second by Taylor to go into closed session per lowa Code Section 21.5(1)(c). Carried 3-0 on roll-call vote; De Witt, Taylor and Ung were present.

Motion by De Witt second by Ung to go out of closed session per Iowa Code Section 21.5(1)(c). Carried 3-0 on roll-call vote; De Witt, Taylor and Ung were present.

The regular meeting was called to order with the Pledge of Allegiance to the Flag and a Moment of Silence.

- 2. There were no citizen concerns.
- 3. Motion by De Witt second by Taylor to approve the agenda for November 23, 2021. Carried 4-0. Copy filed.

Motion by De Witt second by Radig to approve the following items by consent:

- 4a. To approve minutes of the November 16, 2021 meeting. Copy filed.
- 4b. To approve special minutes of the November 19, 2021 meeting. Copy filed.
- 5. To approve the claims totaling \$1,018,948.74. Copy filed.
- 6a. To approve the lifting of tax suspension for Evelyn Misar, 1630 Douglas St. Copy filed.
- 6b. To approve and authorize the Chairperson to sign a Resolution approving abatement of taxes for Yes Communities, Vin #M605192, 1978 Holly Park and #09A18453S, 1990 Shar-Lo-Vin.

WOODBURY COUNTY, IOWA RESOLUTION #13,369 RESOLUTION APPROVING ABATEMENT OF TAXES

WHEREAS, Yes Communities is the titleholder of a mobile homes VIN #M605192 and VIN #09A18453S located in Woodbury County, Iowa and legally described as follows:

VIN #M605192 1978 Holly Park

VIN #09a18453s 1990 Shar-Lo-Vin

WHEREAS, the above-stated mobile homes has taxes payable including special assessments and the mobile home is owned by Yes Communities.

WHEREAS, these taxes are uncollectable or impractical to pursue collection through personal judgment or tax sale.

WHEREAS, the Board of Supervisors sees that good cause exists for the abatement of these taxes and;

NOW, THEREFORE, BE IT RESOLVED, that the Woodbury County Board of Supervisors hereby abates the taxes owing on the above mobile home according to Code of Iowa, 445.16 for the taxes owed and hereby directs the Woodbury County Treasurer to abate these aforementioned taxes from the tax records.

SO RESOLVED this 23rd day of November, 2021. WOODBURY COUNTY BOARD OF SUPERVISORS Copy filed.

To approve and authorize the Chairperson to sign a Resolution setting the public hearing and sale date for parcel #894711177001, 3406 44th St.

RESOLUTION #13,370 NOTICE OF PROPERTY SALE

WHEREAS Woodbury County, Iowa was the owner under a tax deed of a certain parcel of real estate described as:

Lots Twenty-one (21) to Twenty-four (24) inclusive Block Forty-four (44) Leeds 2nd Filing Addition to the City of Sioux City, Woodbury County Iowa (3406 44th Street)

NOW THEREFORE,

BE IT RESOLVED by the Board of Supervisors of Woodbury County, Iowa as follows:

- That a public hearing on the aforesaid proposal shall be held on the 7th Day of December, 2021 at 4:35 o'clock p.m. in the basement of the Woodbury County Courthouse.
- That said Board proposes to sell the said parcel of real estate at a
 public auction to be held on the 7th Day of December, 2021, immediately
 following the closing of the public hearing.
- 3. That said Board proposes to sell the said real estate to the highest bidder at or above a **total minimum bid of \$389.00** plus recording fees.
- 4. That this resolution, preceded by the caption "Notice of Property Sale" and except for this subparagraph 4 be published as notice of the aforesaid proposal, hearing and sale.

Dated this 23rd Day of November, 2021. WOODBURY COUNTY BOARD OF SUPERVISORS Copy filed.

- 7b. To approve estimate of \$3,200 from Gaming Funds for the cost of the holiday luncheon. Copy filed.
- 8a. To approve the reclassification of Donovan Masters, Sheriff Deputy, County Sheriff Dept., effective 12-13-21, \$31.99/hour, 6.5%=\$1.96/hour. Per CWA Deputy Sheriff Contract agreement, from Class 1 to Senior Class due to 4 years employment and Bachelor's Degree.; and the separation of Gregory Shinkunas, P/T Courthouse Safety & Security Officer, County Sheriff Dept., effective 12-31-21. Retirement. Copy filed.
- 8b. To approve and authorize the Chairperson to sign the Authorization to initiate the hiring process for Senior Clerk (New), Human Resources Dept., Wage Plan: \$19.54/hour. Copy filed.
- 8c. To approve and authorize the Chairperson to sign the deauthorization position Clerk II, Human Resources. Copy filed.
- 9. To approve appointment of Daniel Lynde and Bob Stewart to the Compensation Commission. Copy filed.
- 10. To approve the underground utility permit for NIPCO. Copy filed.

Carried 4-0.

11. Motion by Radig second by Taylor to approve and authorize the Chairperson to sign a Resolution appointing commissioner to Woodbury County Law Enforcement Center Authority's Board of Commissioners. Carried 4-0.

RESOLUTION #13,371 RESOLUTION APPOINTITING COMMISSIONER TO WOODBURY COUNTY LAW ENFORCEMENT CENTER AUTHORITY'S BOARD OF COMMISSIONERS

WHEREAS, Woodbury County, State of Iowa (the "County"), is a political subdivision, organized and existing under and by the laws and Constitution of the State of Iowa; and

WHEREAS, the County has approached the City of Sioux City, Iowa (the "City") with a proposal to establish a Joint County and City Building Authority pursuant to Iowa Code Section 346.27 (the "Authority") for the purposes of building and financing a new law enforcement center for joint use by the City and County; and

WHEREAS, the County has now adopted a resolution adopting Articles of Incorporation to form the Woodbury County Law Enforcement Center Authority and has authorized the execution of the Articles of Incorporation: and

WHEREAS, Iowa Code Section 346.27 requires that the Authority be directed and governed by a Board of Commissioners of three members, one to be elected by the Board of Supervisors of the County from the area outside the county seat, one to be elected by the City Council of the City from the area inside the City, and one to be elected by the joint action of the Board of Supervisors of the County and the City Council of the City; and

WHEREAS, the two-year term of the first Commissioner elected by the Board of Supervisors expires on December 31, 2021; and

WHEREAS, the County hereby intends to appoint a Commissioner to the Board of Commissioners of the Authority to serve a six-year term; and

WHEREAS, the following action is now considered to be in the best interests of the County and residents thereof.

NOW, THEREFORE, BE IT RESOLVED BY THE BOARD OF SUPERVISORS OF WOODBURY COUNTY, STATE OF IOWA:

Section 1. <u>Appointment</u>. <u>Rocky De Witt</u>, currently residing outside of the City of Sioux City, Iowa, is hereby appointed to serve as the County's Commissioner on the Woodbury County Law Enforcement Authority's Board of Commissioners for a term of six years beginning on January 1, 2022 and ending December 31, 2027.

Section 2. <u>Compensation</u>. The Commissioner shall not receive compensation in any actual and necessary expenditures in connection with the performance of the Commissioner's duties.

Section 3. What constitutes vacancy. The appointment shall be vacant if any of the following occur:

- (a.) The Commissioner ceases to reside in the area outside of the county seat of Woodbury County, Iowa (i.e. Sioux City, Iowa).
- (b.) The Commissioner ceases to be a member of the Woodbury County Board of Supervisors.

If a vacancy occurs, the Woodbury County Board of Supervisors shall fill the vacancy and the person filling such vacancy shall serve out the remainder of the term of the prior Commissioner.

PASSED AND APPROVED this 23rd day of November 2021. WOODBURY COUNTY BOARD OF SUPERVISORS Copy filed.

- 12a. Motion by Radig second by Taylor to approve the certificate of completion of project L-B(K46)—73-97 with Graves Construction for \$1,515,008.32. Carried 4-0. Copy filed.
- 12b. Motion by De Witt second by Radig to approve the contract for the Oak Ridge Park project to Holly Brown Construction for \$66,078.50. Carried 4-0. Copy filed.

- 13. Motion by Taylor second by Radig to approve the Annual Urban Renewal Report for FY 20-21. Carried 4-0. Copy filed.
- 14. The Board heard reports on committee meetings.
- 15. There were no citizen concerns.
- 16. Board concerns were heard.

The Board adjourned the regular meeting until November 30, 2021.

Meeting sign in sheet. Copy filed.



Tina M. Bertrand

Woodbury County Treasurer 822 Douglas St Ste 102 Sioux City IA 51101 712-279-6495

November 22, 2021

Dear Board of Supervisors,

I am requesting your authorization on the following refunds:

Parcel 8947 29 102 011 (1509 Villa Ave)-both the owner & tax sale investor (ACC LLC) paid the September 2021 payment. Requesting to refund ACC LLC for the double payment of \$512.00 that happened on this parcel. (Iowa Code 445.60)

Parcel 8947 30 231 007 (1900 Villa Ave)-owner sold home & forgot to cancel her scheduled payments on-line. Bonnie Simpson is requesting \$122.33 back in a refund since this payment was not figured in her closing. (Iowa Code 445.60)

Parcel 8947 21 281 024 (1455 22nd St)-owner came in our office & redeemed Tax Sale before Investor (Fig Capital Investments) paid the subsequent payments on this parcel. Investor can only do this if there is an open tax sale. Requesting to refund FIG Capital Investments \$1298.84. (Iowa Code 445.60)

Thank you for your time,

Janet L. Jipe

Janet L. Trimpe

Woodbury County Tax Deputy

WOODBURY COUNTY BOARD OF SUPERVISORS AGENDA ITEM(S) REQUEST FORM

Date: <u>11/23/21</u>	Weekly Aç	genda Date: <u>11/30/21</u>		
ELECTED OFF	FICIAL / DEPARTMENT H	EAD / CITIZEN: David Gleiser, 0	CED Director	
WORDING FO	R AGENDA ITEM:			
Approval o	f Final Plat for the H	Iomestead 1867 Addition, a	a Minor Subdivision	
		ACTION REQUIRED	D:	
Approve O	ordinance 🗆	Approve Resolution ☑	Approve Motion 🗹	
Public Hea	aring 🗆	Other: Informational	Attachments 🗹	
The Supervisors w		rry County Planning and Zoni	na (P&7) Commission's recomme	ndation and final
staff report on said with the consent of	I plat and shall approved the subdivider. Appro	e, approve with conditions, or oval shall be in the form of a re	ng (P&Z) Commission's recomme disapprove the plat. The Board mesolution to be certified as part of	nay table the matter the final plat.
BACKGROUND	:			
two farmhouses that are presently loc proposed lot and uses are compliant an easement for the shared driveway hearing. Appropriate stakeholders inc are existing electrical lines within the implemented if any construction takes	cated on the same parcel. The proposed su with the zoning ordinance and subdivision or / for the benefit of future owners. All require cluding government agencies, utilities, and or subdivision and they will require that an ear s place on Lots 1 and 2. They also stated the	bdivision is located in the Wolf Creek Township, it is zoned ordinance. The County Engineer has reviewed and approve d legal notifications were made and all relevant agency storganizations have been notified and have been requested sement is maintained. The Woodbury County Soil and Wat hat construction should be prohibited in the Wolf Creek floo	minor subdivision to divide the farm ground among the family and the Agricultural Preservation (AP) and portions of the property are lock of the existing/proposed driveway for access and has verified closu keholders and property owners were notified of this request and the to comment. Significant comments included those from MidAmerical Conservation District commented that erosion control and bank oplain. The subdivision does not require extra-territorial review as learing, the Commission subsequently voted 3-0 to recommend apparent.	ated in the floodplain - Zone A. The re of the final plat and recommended c Commission's 11/22/21 public an Energy who indicated that there stabilization practices should be the property location exceeds 2 miles
FINANCIAL IMP	ACT:			
None				
		N THE AGENDA ITEM, HAS THE C W BY THE COUNTY ATTORNEY'S	CONTRACT BEEN SUBMITTED AT LEAS OFFICE?	AST ONE WEEK
Yes □	No 🗆			
RECOMMENDA	TION:			
Receive the final	staff report and P&Z	Z Commission's recommen	dation from their 11/22/21 med	eting.
Approve the plat	and authorize the C	hairman to sign the resolut	ion.	
ACTION REQUI	RED / PROPOSED MOTIO	ON.		

Motion to receive the final staff report and P&Z Commission's recommendation from their 11/22/21 meeting.

Motion to approve the Homestead 1867 Addition final plat and authorize the Chairman to sign the resolution.

Approved by Board of Supervisors April 5, 2016.



WOODBURY COUNTY COMMUNITY & ECONOMIC DEVELOPMENT

620 DOUGLAS STREET - SIOUX CITY, IA 51101

David Gleiser · Director · dgleiser@woodburycountyiowa.gov

Dan Priestley · Zoning Coordinator · dpriestley@woodburycountyiowa.gov

Dawn Norton · Sr. Clerk · dnorton@woodburycountyiowa.gov

Telephone (712) 279-6609 Fax (712) 279-6530

HOMESTEAD 1867 ADDITION MINOR SUBDIVISION PROPOSAL FINAL REPORT – 11/23/21

APPLICATION DETAILS

Applicant(s): John Weaver & Brian Weaver Application Type: Minor Subdivision Subdivision Name: Homestead 1867 Addition Application Date: October 21, 2021 Subdivision Area: 48.05 Acres (6 Lots) Legal Notice Date: November 10, 2021

Stakeholders (1000') Letter Date: November 4, 2021 Zoning Commission Public Hearing Date:

November 22, 2021 at 6:00 PM

PROPERTY DETAILS

Parcel(s): 884405200003, 884405200004, & 884405200001

Township: T88N R44W (Wolf Creek)

Section: 5; Quarter: NW ¼ NE ¼ & SW ¼ NE 1/4
Zoning District: Agricultural Preservation (AP)
Floodplain District: Zone A (Portions in Floodplain)

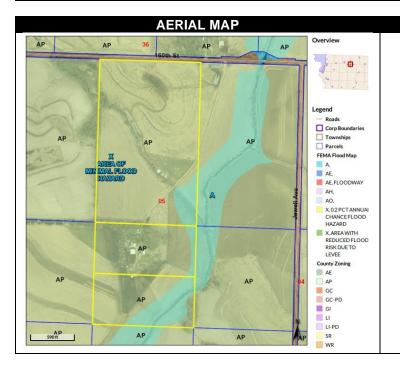
Address: 3150 160th Street, Moville, IA 51039

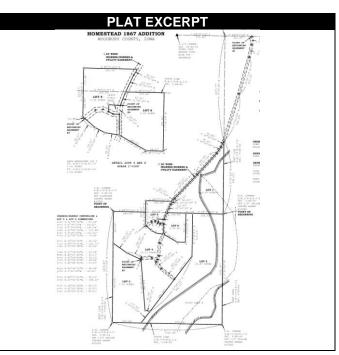
TABLE OF CONTENTS

- □ Summary, Aerial & Plat Excerpt, Recommendation
- □ Application
- □ Review Criteria
- $\ \ \square \ Extraterritorial \ Review$
- □ Legal Notification
- □ Adjacent Owners' Notification
- □ Stakeholder Comments
- □ Supporting Documentation
- □ Final Plat

SUMMARY

John Weaver and Brian Weaver have filed an application for a six-lot agricultural minor subdivision on the property as referenced above. The purpose is to divide the farm ground among the family and to establish separate parcels for the two farmhouses that presently reside on the same parcel. There is no expected development as Lots 1-4 will be for agricultural purposes while Lots 5-6 include the existing houses on independent lots. This proposal has been properly noticed in the Sioux City Journal Legals Section on November 10, 2021. The neighbors within 1000 FT have been duly notified via a November 4, 2021 letter about the Zoning Commission public hearing. Appropriate stakeholders including government agencies, utilities, and organizations have been notified and have been requested to comment. The Woodbury County Engineer found the proposal in compliance with lowa Code closure requirements, approved the existing driveway for continued use, and recommended an easement for the shared driveway for the benefit of future owners. Other significant comments included those from MidAmerican Energy who indicated that there are existing electrical lines within the subdivision and they will require that an easement is maintained. The Woodbury County Soil and Water Conservation District commented that erosion control and bank stabilization practices should be implemented if any construction takes place on Lots 1 and 2. They also stated that construction should be prohibited in the Wolf Creek floodplain. Based on the information received and the requirements set forth in the Zoning and Subdivision Ordinances, this proposal meets appropriate criteria for approval. It is the recommendation of staff to approve this proposal. As referenced at the Zoning Commission public hearing, it is the role of the CED staff to enforce the floodplain in conjunction with the lowa Department of Natural Resources. The Woodbury County Zoning Commission voted 3-0 to recommend approval of the Homestead 1867 Addition Final Plat to the Board of Sup





ZONING COMMISSION & STAFF RECOMMENDATION

The Woodbury County Zoning Commission voted 3-0 to recommend approval of the Homestead 1867 Addition Final Plat to the Board of Supervisors following their public hearing on Monday, November 22, 2021. Staff recommends approval of this minor subdivision proposal.

ZONING COMMISSION DRAFT MINUTES - NOVEMBER 22, 2021

DRAFT Minutes - Woodbury County Zoning Commission Meeting – November 22, 2021

The Zoning Commission (ZC) meeting convened on the 22th of November 2021 at 6:00 PM in the first-floor board room of the Woodbury County Courthouse. The meeting was also made available via teleconference.

ZC Members Present: Barb Parker, Corey Meister, Jeffrey O'Tool

County Staff Present: David Gleiser, Dan Priestley

Public Present: Alan Fagan, Brenton Feuchtenberger, Dean Kruse

Call to Order

Barb Parker formally called the meeting to order at 6:00 PM.

Public Comment on Matters Not on the Agenda

Approval of Minutes

The 9/27/21 minutes were approved. Motion to approve: O'Tool. Second: Meister. Motion approved 3-0.

Public Hearing: Homestead 1867 Addition Minor Subdivision Proposal
Priestley read the preliminary report and staff recommendation into the record. John Weaver and Brian Weaver have filed an application for a six-lot agricultural minor subdivision on the property including Parcels 884405200003, 884405200004, & 884405200001. The purpose is to divide the farm ground among the family and to establish separate parcels for the two farmhouses that presently reside on the same parcel. There is no expected development as Lots 1-4 will be for agricultural purposes while Lots 5-6 include the existing houses on independent lots. This proposal has been properly noticed in the Sioux City Journal Legals Section on November 10, 2021. The neighbors within 1000 FT have been duly notified via a November 4, 2021 letter about the Zoning Commission public hearing. Appropriate stakeholders including government agencies, utilities, and organizations have been notified and have been requested to comment. Significant comments included those from MidAmerican Energy who indicated that there are existing electrical lines within the subdivision and they will require that an easement is maintained. The Woodbury County Soil and Water Conservation District commented that erosion control and bank stabilization practices should be implemented if any construction takes place on Lots 1 and 2. They also stated that construction should be prohibited in the Wolf Creek floodplain. Based on the information received and the requirements set forth in the Zoning and Subdivision Ordinances, this proposal meets appropriate criteria for approval. It is the recommendation of staff to approve this proposal. Priestley indicated that the easement from MidAmerican is a prescriptive easement and the property owners should continue to follow it. He also stated that staff administratively regulates the floodplain. Priestley also addressed the easement for the access to the property owners should continue to follow it. He also stated that staff administratively regul

Public Hearing: Whiskey Creek 170th Addition Minor Subdivision Proposal
Priestley read the preliminary report and staff recommendation into the record. Brenton Feuchtenberger has filed an application for a two-lot minor subdivision on the property identified as Parcel #884702400006. The purpose is to divide the parcel into two lots for the eventual sale of the lots. This proposal has been properly noticed in the Sioux City Journal Legals Section on November 13, 2021. The neighbors within 1000 FT have been duly notified via a November 10, 2021 letter about the November 22, 2021 Zoning Commission public hearing. Appropriate stakeholders including government agencies, utilities, and organizations have been notified and have been requested to comment. No significant comments of opposition were received. Extraterritorial review is to be completed by the Sioux City Zoning Commission on November 23, 2021 and the Sioux City Council on December 6, 2021. The city must complete their extraterritorial review before the Board of Supervisors can approve this subdivision. Based on the information received and the requirements set forth in the Zoning and Subdivision Ordinances, this proposal meets appropriate criteria for approval. It is the recommendation of staff to approve this proposal. Parker inquired about what would happen if the city found an issue with the plat after the Zoning Commission. Director Gleiser indicated that the proposal would need to go back through the commission for another public hearing. Property owner Brenton Feuchtenberger indicated that the lots are being sold. Motion to close public hearing: O'Tool. Second: Meister. Motion approved 3-0. Motion to recommend approval of the Whiskey Creek 170th Addition to the Board of Supervisors: Parker. Second: O'Tool. Motion approved 3-0.

Review: Conditional Use Permit (Residential Solar Panels)

Review: Conditional Use Permit (Residential Solar Panels)
Priestley read the preliminary report and staff recommendation into the record. Dean A. Kruse has filed a conditional use permit application to request for the installation and use of solar panels on the roof of his single-family dwelling on the property (Parcel #864303300004). This proposal is properly set to go into the Sioux City Journal Legals Section on November 20, 2021 for the Board of Adjustment public hearing on December 6, 2021. The neighbors within 500 FT have been duly notified via a November 17, 2021 letter about the November 22, 2021 Zoning Commission review meeting and the December 6, 2021 Board of Adjustment public hearing and have been requested to comment. As of the printing of this packet, no comments have been received in opposition. Appropriate stakeholders including government agencies, utilities, and organizations have been notified and have been requested to comment. No major concerns were reported. This property is not located in the floodplain. Based on the information received and the requirements set forth in the Zoning Ordinance, this proposal meets appropriate criteria for approval. It is the recommendation of staff to approve this proposal. Property owner Dean Kruse addressed the Zoning Commission and stated the purpose of the solar panels is to reduce his energy costs. Motion to recommend approval to the Board of Adjustment: Parker. Second: O'Tool. Motion approved 3-0.

Discussion/Action: Proposed Rules of Procedure for The Woodbury County Planning And Zoning Commission
Gleiser discussed the proposed rules of procedure which are allowed by the Zoning Ordinance. The rules are necessary if the commission were to hold electronic meetings.
The assistant county attorney provided this proposed language based on the current Board of Supervisors' rules of procedure. Gleiser indicated that these rules codify the commission practices and add the ability to participate electronically for practical difficulties.

Discussion/Action: Proposed Zoning Ordinance Amendment
Planning and Zoning Commission and Board of Adjustment (Sections 2.01.4 & 5).
Gleiser stated that the proposed amendment to the text of the zoning ordinance is to bring the ordinance up to date with current code based on eligibility changes made by the state in 2020. He indicated that the term limits portion was requested by one of the county supervisors. Dating back to 2020, the Board of Supervisors were informed of the law change and so the process of eligibility, recruitment, terms, etc. came up as part of the process. Other jurisdictions such as Sioux City include two terms. Gleiser indicated that the review process of the zoning ordinance text amendment is formally reviewed by the Zoning Commission and a recommendation is made to the Board of Supervisors who would hold up to three public readings/hearings. Gleiser asked the commission what their thoughts were about term limits. O'Tool inquired about how this would impact past service and suggested two complete terms to address issues with partial terms. Gleiser indicated that a disclaimer can be put in place that starts at the time of implementation. Pre-past service would not count. Presently it appears the practice has been for two terms at the Board of Adjustment with no limit at the Zoning Commission. Other issues such as attendance and gender balance were discussed.

Discussion: Solar Energy
Both commercial and residential solar use was discussed. Gleiser referenced an email that was sent to the Zoning Commission and Board of Adjustment concerning solar energy practices. He inquired if the commission had any recommendations about solar energy including stakeholder engagement, stakeholders from the public, etc. as the county will work toward preparing a solar ordinance. Gleiser indicated that a work group has been formed including the CED staff, assistant county attorney, the county engineer, conservation director, emergency services director, emergency management director, the assessor, and the finance director. He also indicated that staff contacted the cities concerning their solar ordinances and found that residential solar is a permitted accessory use in many of the cities including Sioux City. Some of the communities do not have solar in their zoning ordinances. Glesier indicated that residential solar could fit as a permitted allowed accessory use while commercial large scale solar should require parameters such as road use agreements and decommission plans.

Public Comment on Matters Not on the Agenda

None.

Commissioner Comment or Inquiry


None.

Adiourn

Motion to adjourn: O'Tool, Second: Meister, Motion passed: 3-0. Meeting adjourned at 7:07 PM.

WOODBURY COUNTY, IOWA MAJOR SUBDIVISION APPLICATION

	Applicant: ALAN FOR JOHN WENVER & BRIAN WEAVER
	Name of Owner
	Mailing Address: 3155 160-to Tr. Movilue IA 5103 Street City or Town State and Zip 4 816
	2150 1/51 5- 1-10
	Street City of Town State and Zin + 4
	Ph/Cell #: Brian 712-539-1471 Alan alfsurveying and com
	To subdivide land located in the NEY4 Quarter of Section 5-88-44
	Civil Township WOLF CROEK GIS Parcel # 88440520003 88440520004+
	Name of Subdivision: HOME STEAD 1867 ADDITION
	Subdivision Area in Acres 48,05 Number of Lots
	Attachments:
	1. Ten (10) copies of grading plans; if required. NO GRAD, VG
	Twenty six (26) copies of preliminary plats (Complete per Section 4.01 of the Subdivision Ordinance).
	3 An attorney's opinion of the abstract.
	 A. Certified abstractor's certificate to include: a. Legal description of proposed subdivision. b. Plat showing clearly the boundaries of the subdivision. c. A list of names, mailing addresses (including the ZIP + 4), and legal descriptions of all property owners within 1000*.
	5. Fifteen (15) copies of the final plats (Complete per Section 9 of the Subdivision Ordinance).
	Surveyor: ALAN FACAN Ph/Cell: 712 539-1471
	Attorney: GLENN METCACF Ph/Cell: 7/2 873-3229
	I hereby grant permission to the Woodbury County Zoning Staff and elected or appointed officials to conduct on-site inspections. Owner's Signature: ALM FROM FOR OUNTY
	For Office Use Only Zoning Director:
	Zoning District AP Flood District Date 10-21-21 No. 6719
ECE	Zoning District AP Flood District Date 10-21-21 No. 6719 Dec Presiminary Plat-4 lots or less \$200
	Precipinary Plat-4 lots or less \$200 Preliminary Plat-more than 4 lots \$250 plus \$5.00 per lot
E C E	Preliminary Plat-4 lots or less \$200 Preliminary Plat-more than 4 lots \$250 plus \$5.00 per lot \$200 Final Plat-4 Lots or less \$200
OCT 2	Preliminary Plat-4 lots or less \$200 Preliminary Plat-more than 4 lots \$250 plus \$5.00 per lot \$200 Final Plat-4 Lots or less \$200



ALL BEING SUBJECT TO AND TOGETHER MITH ANY AND ALL OTHER EASEMENTS, RESTRICTIONS AND COVERANTS.

ALIQUOT PART: FART OF THE N.E.1/4

OT(S): ROPRIETOR(S): JOHN WEAVER AND BRIAN WEAVE

GLENN A. METCALF, ATTORNEY METCALF & BEARDSHEAR

	shall review a subdivision application for completeness and for approval of a final plat by ensuring it is submitted in accordance with the standards for a subdivision plat per lowa Code.						
Staff reviewed the subdivision application, deemed it complete, and verified the final plat's conformance to the County's Zoning Ordinance, Subdivision Ordinance, and the Code of Iowa, all as required by law.							
	shall accept payment of applicable fees, and distribute copies of the final plat to the Planning & Zoning Commission, the appropriate county departments and public utilities; and						
	Staff received the application fee and the account is paid-in-full. Staff also distributed copies of the application final plat, and other materials to all relevant stakeholders as required.						
	shall coordinate with the County Engineer who shall review the final plat to determine conformance wi the engineering design standards of these regulations and to verify accuracy of the legal descriptions survey data; and						
	Staff have received written confirmation that the County Engineer has reviewed and determined that the final process conforms to the engineering and design standards of these regulations, and he has verified the accuracy of the legal descriptions and survey data.						
	shall review the final plat to determine conformance with the design standards of these regulations an with the required form of the plat and related documents; and						
	Staff verified that the final plat conforms to the design standards of these regulations, as well as the required for the final plat.						
	shall assure conformance with the goals and objectives of the County's General Plan, the CED staff m make recommendations for conditions for approval including use restrictions required to preserve and improve the peace, safety, health, welfare, comfort, and convenience of the future residents of the subdivision and neighboring properties.						
	Staff attest to the final plat conforming to the goals and objectives of the county plan. Staff does not recomme any specific use conditions for this final plat. Staff recommends approval of the final plat.						

ZONING COMMISSION - REVIEW CRITERIA (SUBDIVISION ORDINANCE)

The County's Zoning and Subdivision Ordinances require certain actions from County staff and the Planning and Zoning Commission. Per these requirements, the Planning and Zoning Commission:

shall conduct a public hearing on a final plat for a minor subdivision. Notice of the date, time and location of the hearing will be mailed to the owners of all property within 1,000 feet for the subject property not less than four nor more than twenty days prior to the date of the hearing; and

Staff have ensured that the legal requirements have been met for publicly noticing this public hearing, all as required by law. Staff have also ensured the notice requirement for adjacent landowners within 1000 FT have also been met.

shall review the final plat and the staff reports and other information presented to determine whether the plat conforms to the ordinances, general plan and other policies of the county; and

Staff have compiled, reviewed, and analyzed all relevant materials to determine whether the plat conforms to the ordinances, general plan, and other policies of the County, or not. Staff provided this information in a "Staff Report" format and made them available to the Commission well in advance of the required public hearing. The Commission also held a public hearing to review, analyze, and discuss the final plat and other relevant information.

may recommend specific conditions for approval including use restrictions required to preserve and improve the peace, safety, health, welfare, comfort, and convenience of the future residents of the subdivision and neighboring properties; and

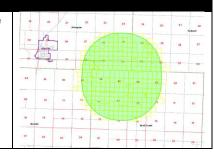
Staff does not recommend any specific conditions including use restrictions for this final plat. However, specific conditions (if any) may be recommended by the Commission.

shall forward a report of its finding and a recommendation to the Board of Supervisors. The recommendation shall be in the form of a resolution to be certified as part of the final plat materials. A copy of the report and the resolution shall also be forwarded to the property owner, the subdivider and the land surveyor for the subdivision.

During its required public hearing on the final plat, the Board of Supervisors will receive the final staff report and the Commission's recommendation on said plat and shall approve, approve with conditions, or disapprove the plat. The Supervisors may table the matter with the consent of the subdivider. Approval shall be in the form of a resolution to be certified as part of the final plat. Staff will coordinate with the subdivider and land surveyor to ensure all copies and recordings are submitted and received, all as required by law.

EXTRATERRITORIAL REVIEW

This property is <u>not</u> within two (2) miles of a corporate boundary and does <u>not</u> require extraterritorial review under Iowa Code, Section 354.9.




LEGAL NOTIFICATION

Published in the Sioux City Journal's Legals Section on November 10, 2021.

AMINOR SUBJOYAGON PROPERSIL.

AMINOR SUBJOYAGON TO BE AMINOR SUBJOYAGON TO SUBJOYAGON SUBJOYAGON SUBJOYAGON SUBJOYAGON SUBJOYAGON TO SUBJOYAGON SUBJOYAGON TO SUBJOYAGON T

PROPERTY OWNER(S) NOTIFICATION - 1000'



The <u>three (3)</u> property owners within 1,000 FT; and listed within the certified abstractor's affidavit; were notified by a <u>November 4, 2021</u> letter of the public hearing before the Woodbury County Zoning Commission on <u>November 22, 2021 at 6:00 PM</u>.

As of **November 19, 2021**, the Community and Development office has received:

- 0 Phone Inquiry
- 0 Written Comments

The names of the property owners are listed below.

When more comments are received after the printing of this packet, they will be provided at the meeting.

Property Owner(s)	Mailing Address	Comments	
John Weaver & Brian Weaver	3155 160th St., Moville, IA 51039	No comments.	
Henry A. Kollbaum, Lyla K. Kollbaum, and	PO Box 195, Anthon, IA 51004-0195	No comments.	
Jason Kollbaum	1673 Jewell Ave., Moville, IA 51039		
Rochelle Wilson	1610 Jasper Ave., Moville, IA 51039	No comments.	

STAKEHOLDER COMMENTS	
911 COMMUNICATIONS CENTER:	No issues here. – Glenn Sedivy, 10/25/21.
FIBERCOMM:	No comments.
IOWA DEPARTMENT OF NATURAL RESOURCES (IDNR):	No comments, Dan. – Bill Cappuccio, 10/26/21.
LONGLINES:	No comments.
LUMEN:	The properties in question do not have any Lumen facilities near or within them.
	Please let me know if you have any questions. – Paul Kingrey, 10/22/21.
MAGELLAN PIPELINE:	This project will not impact Magellan facilities. – Bryan Ferguson, 10/22/21.
MIDAMERICAN ENERGY COMPANY (Electrical Division):	I have reviewed the proposed minor subdivision for MEC electric: There are
	existing MidAmerican Energy electric lines within the proposed subdivision
	MidAmerican Energy will require that an easement is maintained. Any requested
	relocations of our facilities would be subject to reimbursement. Let me know if you
	have any questions or concerns. – Casey Meinen, 10/22/21.
MIDAMERICAN ENERGY COMPANY (Gas Division):	No conflict for MEC "Gas". – Tyler Ahlquist, 10/25/21.
NATURAL RESOURCES CONSERVATION SERVICES (NRCS)	No comments.
NORTHERN NATURAL GAS:	No comments.
NORTHWEST IOWA POWER COOPERATIVE (NIPCO):	NIPCO has no issues with the John and Brian Weaver subdivision at 3150 160th
	Street Moville IA. – 10/25/21.
NUSTAR PIPELINE:	I do not have any of my Petroleum pipeline in this area. Thank you. – Domingo
	Torres, 10/22/21.
SIOUXLAND DISTRICT HEALTH DEPARTMENT:	It does not appear that they would need anything on our end as no changes to the
NAME OF THE OWNER OWNER OF THE OWNER OWNE	septic or well are anticipated. – Ivy Bremer, 10/22/21.
WIATEL:	No comments.
WOODBURY COUNTY ASSESSOR:	No comments.
WOODBURY COUNTY CONSERVATION:	No comments.
WOODBURY COUNTY EMERGENCY MANAGEMENT:	I have no comments or concerns. – Rebecca Socknat, 10/22/21.
WOODBURY COUNTY EMERGENCY SERVICES:	No comments.
WOODBURY COUNTY ENGINEER:	SEE REVIEW MEMO BELOW
WOODBURY COUNTY RECORDER:	No comments.
WOODBURY COUNTY RURAL ELECTRIC COOPERATIVE (REC):	No comments.
WOODBURY COUNTY SOIL AND WATER CONSERVATION DISTRICT:	The WCSWCD has the following comments regarding this proposed minor
	subdivision. Construction should be prohibited in the Wolf Creek flood plain.
	Erosion control and bank stabilization practices should be implemented along the
WOODDUDY COUNTY TO FACURED	Wolf Creek if construction takes place in Lots 1 and 2. – Neil Stockfleth, 10/25/21.
WOODBURY COUNTY TREASURER:	For parcel #884405200003 the total amount due is \$2203.00 for the March 2022
	payment, Parcel #884405200004 has \$330.00 due for the March 2022 payment,
	and Parcel #884405200001 has \$905.00 due for the March 2022 payment. –
	Kimberlee Koepke, 10/22/21.



Woodbury County Secondary Roads Department

759 E. Frontage Road • Moville, Iowa 51039

Telephone (712) 279-6484 • (712) 873-3215 • Fax (712) 873-3235

COUNTY ENGINEER Mark J. Nahra, P.E. mnahra@sioux-city.org ASSISTANT TO THE COUNTY ENGINEER Benjamin T. Kusler, E.I.T. bkusler@sioux-city.org

SECRETARY Tish Brice tbrice@sioux-city.org

To:

Dan Priestley, Woodbury County Zoning Coordinator

David Gleiser, Woodbury County Community and Economic Development Director

From:

Mark J. Nahra, County Engineer

Date:

November 1, 2021

Subject: Homestead 1867 Addition - a minor subdivision application

The Secondary Road Department has reviewed the information provided for the above referenced subdivision forwarded with your memo dated October 21, 2021.

I am offering the following comments for your consideration.

- We checked the closure on the plat and found it in compliance with the requirements for the full subdivision of 1 in 10,000 and 1 in 5,000 for each lot as required by Section 355.8 of the Code of Iowa.
- I reviewed the parcel for access. The existing driveway has been in use for a very long time and is approved for continued use. I recommend that the owners prepare a clearly written easement agreement to cover issues such as snow removal and maintenance of the shared access driveway and record the easement for the benefit of future owners.
- I have no other concerns or issues with this minor subdivision application.

If there are any more questions or issues that arise later, please contact this office.

Cc:

File

PARCEL REPORT

Parcel ID Alternate ID Property Address Sec/Twp/Rng Brief Tax Description

884405200001
797805
N/A
N/A
5-88-44
NWNE 5-88-44
(Note: Not to be used on legal documents)
706-7344
6-3.20
6-3.20
3.779-A
3.779-A
3.779-A
3.779-A
WOODBURY CENTRAL
N/A Deed Book/Page Gross Acres Net Acres Adjusted CSR Pts Zoning District School District Neighborhood

Owner

Deed Holder Weaver John & Brian 3155 160th St Moville IA 51039-8104 Contract Holder

Mailing Address Weaver John & Brian 3155 160th St Moville IA 51039-8104

Land

Lot Area 63.20 Acres ; 2,752,992 SF

Sales

III Columns ↓ Multi Type Parcel Amount
 Date
 Seller
 Buyer
 Recording
 Sale Condition - NUTC

 10/15/2009
 WEAVER DORIS
 WEAVER JOHN & BRIAN
 706/7344
 Exchange, trade, gift, transfer from Estate (including 1031 Exchanges)
 Deed \$0.00

⊞ Show There are other parcels involved in one or more of the above sales:

Valuation

					≡ Columns ∨
	2021	2020	2019	2018	2017
Classification	Agriculture	Agriculture	Agriculture	Agriculture	Agriculture
+ Assessed Land Value	\$95,660	\$90,440	\$90,440	\$131,640	\$131,640
+ Assessed Building Value	\$0	\$0	\$0	\$0	\$0
+ Assessed Dwelling Value	\$0	\$0	\$0	\$0	\$0
= Gross Assessed Value	\$95,660	\$90,440	\$90,440	\$131,640	\$131,640
- Exempt Value	\$0	\$0	\$0	\$0	\$0
= Net Assessed Value	\$95,660	\$90,440	\$90,440	\$131,640	\$131,640

Summary

884405200003 797821 3150 160TH ST MOVILLE IA 51039 5-88-44 N1/2 SWNE 5-88-44 Parcel ID Alternate ID Property Address Sec/Twp/Rng Brief Tax Description

(Note: Not to be used on legal documents) 706-7344 (10/15/2009) 20.00 Deed Book/Page

Gross Acres Net Acres Adjusted CSR Pts Zoning District

20.00 1133.43 AP-AGRICULTURAL PRESERVATION 0056 WOLF CREEK/WD-C WOODBURY CENTRAL N/A School District Neighborhood

Owner

Deed Holder Weaver John & Brian 3155 160th St Moville IA 51039-8104 Contract Holder

Mailing Address Weaver John & Brian 3155 160th St Moville IA 51039-8104

Land

Lot Area 20.00 Acres; 871,200 SF

Residential Dwellings

Single-Family / Owner Occupied 1 1/2 Story Frame

Residential Dwelling Occupancy Style Architectural Style Year Built Condition Roof Flooring Foundation Exterior Material N/A 1940 Above Normal Asph / Gable CBIK Exterior Material Interior Material Brick or Stone Veneer Vinyl Plas 1,618 SF Total Gross Living Area Main Area Square Feet Main Area Square Feet
Attic Type
Main Area Square Feet
Attic Type
Number of Rooms
Number of Rooms
Number of Redrooms
Resement Area
Basement Area
Basement Area
Basement Area
Plumbing
Appliances
Central Air
Heat
Fireplaces
Porches
Decks
Additions
Garages 952 None; 6 above; 2 below 4 above; 0 below Full 952

1 Base Plumbing (Full ; 1 Three Quarter Bath; 1 Dishwasher; Yes Yes

1S Frame Enclosed (120 SF);

480 SF - Det Frame (Built 1900);



Residential Dwelling
Occupancy
Style
Architectural Style
Year Built
Condition
Roof
Roof
Flooring
Foundation
Exterior Material
Interior Material
Interior Material
Sprick or Stone Vener
Total Gross Living Area
Main Area Square Feet
Attic Type
Number of Rooms
Number of Bedrooms
Basement Area
Basement Area
Basement Area
Basement Finished Area
Plumbing
Appliances
Central Air
Heat
Fireplaces
Porches
Decks
Additions
Garages Single-Family / Owner Occupied 1 Story Frame N/A 1945 Above Normal Asph / Gable C Blk Vinyl Plas

1,298 SF 960 Fully Finished; 528 SF 9 above; 2 below 4 above; 0 below Full 960

 $1\, {\rm Sink}; 1\, {\rm Base\, Plumbing\, (Full\,;}\, 1\, {\rm Three\, Quarter\, Bath}; \\ 1\, {\rm Dishwasher}; \\ {\rm No} \\ {\rm Yes}$

1S Frame Open (224 SF); Wood Deck-Med (588 SF); 1 Story Frame (338 SF);

Agricultural Buildings

						≡ Columns ↓
Plot#	Туре	Description	Width	Length	Year Built	Building Count
0	Barn - Flat	BARN	56	56	1920	1
0	Poultry House	HEN HOUSE	20	20	1920	1
0	Crib	CRIB	32	40	1920	1
0	Bin - Grain Storage (Bushel)	BIN	0	0	1960	1
0	Steel Utility Building	QUONSET	40	60	1962	1
0	Silo - Concrete	SILO	6	20	1963	1
0	Shed	SHED	12	20	1965	1
0	Swine Finish and Farrow (Old Style)		28	48	1960	1
0	Lean-To	LEAN-TO	26	60	1977	1
0	Silage Trench/Bunker	TRENCH SILO	24	120	1977	1
0	Bin - Grain Storage (Bushel)	BIN	30	18	1978	1
0	Silo - Concrete	SILO	24	70	1980	1
0	Bin - Grain Storage (Bushel)	BIN	24	33	1983	1
0	Steel Utility Building		48	105	2003	1
0	Bin - Grain Storage (Bushel)		36	27	2003	1
	Bin - Grain Storage (Bushel)		36	27	2006	1
	Bin - Grain Storage (Bushel)		27	42	2013	1

Sales

						= 0	Columns
Date	Seller	Buyer	Recording	Sale Condition - NUTC	Туре	Multi Parcel	Amount
10/15/2009	WEAVER DORIS	WEAVER JOHN & BRIAN	706/7344	Exchange, trade, gift, transfer from Estate (Including 1031 Exchanges)	Deed		\$0.00

 \oplus ${\tt Show}$ There are other parcels involved in one or more of the above sales:

Permits

Permit#	Date	Description	Amount
02111001084110	08/23/2002	New Bldg	0

Valuation

					■ Columns
	2021	2020	2019	2018	2017
Classification	Ag Dwelling / Agriculture				
+ Assessed Land Value	\$28,700	\$27,120	\$27,120	\$39,480	\$39,480
+ Assessed Building Value	\$61,430	\$56,110	\$56,110	\$77,470	\$77,470
+ Assessed Dwelling Value	\$194,890	\$185,720	\$185,720	\$154,770	\$154,770
= Gross Assessed Value	\$285,020	\$268,950	\$268,950	\$271,720	\$271,720
- Exempt Value	\$0	\$0	\$0	\$0	\$0
= Net Assessed Value	\$285,020	\$268,950	\$268,950	\$271,720	\$271,720

Photos






Sketches







Summary

Parcel ID Alternate ID Property Address Sec/Twp/Rng Brief Tax Description

884405200004
797820
N/A
5-88-44
5-88-44
S1/2 SWNE 5-88-44 PROBATE 42668 LE
(Note: Not to be used on legal documents)
706-7341 (10/15/2009)
20.00
20.00
20.00
20.00
379-45
AP - AGRICULTURAL PRESERVATION
0056 WOLF CREEK/WD-C
WOODBURY CENTRAL
N/A Deed Book/Page Gross Acres Net Acres Adjusted CSR Pts Zoning District School District Neighborhood

Owner

Deed Holder <u>Weaver John & Brian</u> <u>3155 160th St</u> Moville IA 51039-8104

Contract Holder

Mailing Address Weaver John & Brian 3155 160th St Moville IA 51039-8104

Land

Lot Area 20.00 Acres; 871,200 SF


Sales

						:=	Columns 🗸	
						Multi		
Date	Seller	Buyer	Recording	Sale Condition - NUTC	Type	Parcel	Amount	
10/15/2009	WEAVER DORIS LE, WEAVER BRIAN & JOHN REM	WEAVER JOHN & BRIAN	706/7341	Life Estates	Deed		\$0.00	

 $\boxplus \ {\tt Show} \ {\sf There} \ {\sf are} \ {\sf other} \ {\sf parcels} \ {\sf involved} \ {\sf in} \ {\sf one} \ {\sf or} \ {\sf more} \ {\sf of} \ {\sf the} \ {\sf above} \ {\sf sales} \ :$

Valuation

					Columns ✓
	2021	2020	2019	2018	2017
Classification	Agriculture	Agriculture	Agriculture	Agriculture	Agriculture
+ Assessed Land Value	\$34,930	\$33,020	\$33,020	\$48,050	\$48,050
+ Assessed Building Value	\$0	\$0	\$0	\$0	\$0
+ Assessed Dwelling Value	\$0	\$0	\$0	\$0	\$0
= Gross Assessed Value	\$34,930	\$33,020	\$33,020	\$48,050	\$48,050
- Exempt Value	\$0	\$0	\$0	\$0	\$0
= Net Assessed Value	\$34,930	\$33,020	\$33,020	\$48,050	\$48,050



VICINITY SKETCH NO SCALE

EASEMENT AGREEMENT FOR ACCESS

The property owner will record the enclosed easement for access and maintenance.

EASEMENT

Preparer Information:

Glenn A. Metcalf METCALF & BEARDSHEAR P. O. Box 454 Moville, IA 51039 Phone: (712) 873-3229

Taxpayer Information

Brian Weaver and John Weaver 3155 160th Street

Return Document To:

Glenn A. Metcalf METCALF & BEARDSHEAR P. O. Box 454 Moville, IA 51039 Phone: (712) 873-3229

See Page 2

See Page 2

Legal description: See Page 2

Three Hundred Forty-five and Fifty-six Hundredths Feet (345.56'); thence South Forty-three Degrees Twenty-three Minutes Five Seconds (S 43*23'). "West along said centerline for Three Hundred Ninety-five and Fifty-seven Hundredths Feet (395.57'); thence South Thirty-three Degrees Thirty-one Minutes Twenty-nine Seconds (S 33*31') 20") west along said centerline for Eighty-five and Thirty-two Hundredths Feet (85.32'); thence South Twenty-five Degrees Thirty Minutes Thirty-three Seconds (S 25*30') 33") West along said centerline for One Hundred Twelve and Three Hundredths Feet (112.03') to the North line of the Southwest Quarter (NEW.) of said Northeast Outstee (NEW.) and said Northeast Outstee (NEW.) thence South Twentyone Three Hundred Forty-five and Fifty-six Hundredths Feet (345.56'); thence Hundredths Feet (112.03*) to the North line of the Southwest Quarter (SW4) of said Northeast Quarter (NEW; thence South Twenty-one Degrees Thirty Minutes Thirty-two Seconds (S 21* 30* 32*) West along said centerline for Eighty-seven and Twenty Hundredths Feet (87.20*); thence South Six Degrees Eighteen Minutes Eleven Seconds (S 6* 18* 11*) West along said centerline for Fifty-four and Two Hundredths Feet (54.02*); thence South Zero Degrees Fourteen Minutes Six Seconds (S 0* 14* 6*) East along said centerline for One Hundred Twenty-four and Thirty-six Hundredths Feet (123.45*); thence South Twenty-five Degrees Zero Minutes Eighteen Seconds (S 25* 0* 18*) West along said centerline for One Hundred Twienze and Niorty-saids Hundredths Eet (Legt (113.08*)). Zero Minutes Eighteen Seconds (S 25° 0° 18") West along said centerline for One Hundred Thirteen and Ninter-eight Hundredths Feet (11398'); thence South Three Degrees Thirty-five Minutes Thirty-four Seconds (S 3° 35° 34") West along said centerline for One Hundred Fifty-seven and One Hundredth Feet (157.01'); thence South Twenty-two Degrees Fifty Minutes Thirty-five Seconds (S 22° 50' 35") West along said centerline for Seventy-six and Four Hundredths Feet (76.04'); thence South Thirty-five Degrees Fifty-seven Minutes Thirty-gith Seconds (S 35° 57' 38") East along said centerline for One Hundred Three and Thirty-five Hundredths Feet (103.35'); thence South Fifty-one Degrees Thirty Minutes Nine Seconds (S 51° 30' 9") East along said centerline for Two Hundred Two and Twelve Hundredths Feet (202.12') to the Easterly line of Lot Four (4), Homestead 1867 Addition, Woodbury County, lowa and the end of said Easement description. The sidelines of said Easement being shortened or elongated to meet the Easterly line of said Lot Four (4).

Easement #2: A Thirty Foot (30') wide ingress/egress and utility Easement #2: A Thirty Foot (30') wide ingress/egress and utility easement, the centerline being described as follows: Commencing at the Northeasterly corner of Lot Three (3). Homestead 1867 Addition, Woodbury County, Iowa; thence North Sixty-four Degrees Fifty-eight Minutes Twenty-six Seconds (N 64* 58* 26") West along the Northerly line of said Lot Three (3) for Three and Eight Hundredths Feet (3.08") to the centerline of said easement and the point of beginning; thence North Thirty-four Degrees Thirty-two Minutes Fifty-six Seconds (N 34* 32* 56") Fest along said centerline for Twenty and Eight thun Hundedths East Intry-tour Degrees Intry-two Munutes Htty-six Seconds (N 34° 32° 26°) East along said centerline for Twenty and Fifty-two Hundredths Feet (20.52°); thence South Eighty-nine Degrees Thirty-seven Minutes Twenty-one Seconds (S 89° 37° 21") East along said centerline for One Hundred Twenty-one and Seventy-seven Hundredths Feet (121.77°) thence South Seventy-five Degrees Thirty-two Minutes Thirty-eight Seconds (S 75° 32°

EASEMENT

WHEREAS, the parties hereto have heretofore onally agreed upon an Easement for ingress and egress which is given by grantors, owners of the burden property to grantee, owner of the benefited property. The Easement herein described is permanent in nature, and runs with the land.

Grantors, Brian Weaver and Deborah Weaver, Husband and Wife and John Weaver and Diane Weaver, Husband and Wife

Grantees, Brian Weaver and John Weaver as tenants in common.

Benefited property: Lots 1 through 6 of Homestead 1867 Addition, a Subdivision of Woodbury County located in Section 5, Township 88 North, Range 44 West of the 5th

Burdened property:

Easement #1: A Thirty Foot (30') wide ingress/egress and utility
easement in the Northeast Quarter (NE%) of Section Five (5), Township
Eighty-eight (88) North, Range Forty-four (44) West of the 5th Principal
Meridian, Woodbury County, Iowa, the centerline being described as
follows: Commencing at the Northwest (NW) corner of the Northeast
Quarter (NE%) of said Northeast Quarter (NE%); thence South Eightynine Degrees Five Minutes Fourteen Seconds (\$89 5th 147]. East along the
North line of said Northeast Quarter (NE%) of the Northeast Quarter
(NE%) of Said Northeast Quarter (NE%) of the Northeast Quarter nine Degrees FIVE Minutes Fourteen Seconds (S 8') 4") East along the North line of said Northeast Quarter (NE/A) for Three Hundred Twenty-one and Fifty-six Hundredths Feet (S21,56') to the centerline of said Easement and the point of beginning; thence South Zero Degrees Fifty-four Minutes Forty-six Seconds (S 0" 54' 46') West along said centerline for One Hundred Freet (100'); thence South Eleven Degrees Thirty-two Minutes Thirty-four Seconds (S 11" 32' 34") West along said centerline for One Hundred Fifty-two and Fifty-seven Hundredths Feet (152.77); thence South Fifteen Degrees Forty-three Minutes Thirteen Seconds (S 15" 43' 13") West along said centerline for Four Hundred Fifty-seven and Seventy-eight Hundredths Feet (457.78'); thence South Seventeen Degrees Thirty-five Minutes Twenty-six Seconds (S 17" 35' 26") West along said centerline for Five Hundredth Feet (457.78'); thence South Seventeen Degrees Thirty-five Minutes Twenty-six Seconds (S 14" 35' 26") West along said centerline for Five Hundredths Feet (459.0.5") to the East line of the Northwest Quarter (NW/a); should be Northwest Quarter (NW/a); thence South Twenty-four Degrees Twenty Minutes Zero Seconds (S 24" 20' 00") along said centerline for Eighty-four and Forty-eight Hundredths Feet (44.48'); thence South Twenty-four Degrees Fifty-two Minutes Thirty-two Seconds (S 34" 52' 32") West along said centerline for Ninety and Sixty-one Hundredths Feet (90.61'); thence South Forty-two Degrees Eleven Minutes Fifteen Seconds (S 42" 11" 15") West along said centerline for Fifteen Seconds (S 42" 11" 15") West along said centerline for Sinety and Sixty-one Hundredths Feet (90.61'); thence South Forty-two Degrees Eleven Minutes Fifteen Seconds (S 42" 11" 15") West along said centerline for Sixty-two Degrees Eleven Minutes Fifteen Seconds (S 42" 11" 15") West along said centerline for Sixty-two Degrees Eleven Minutes Fifteen Seconds (S 42" 11" 15") West along said centerline for Sixty-two Degrees Eleven Minutes Fifteen Seconds (S 42" 11" 15") West along said Minutes Fifteen Seconds (S 42° 11' 15") West along said centerline for

38") East along said centerline for Sixty-five and Fifty-three Hundredths Feet (65.53") to the centerline of easement #1 described in said addition and the end of said easement description. The sidelines of said easement being shortened or elongated to meet the Northerly and Easterly lines of said Lot Three (3).

Easement #3: A Thirty Foot (30') wide ingress/egress and utility easement, the centerline being described as follows: Commencing at the Southwesterly corner of Lot Five (5), Homestead 1867 Addition, Woodbury County, Iowa; thence South Forty-eight Degrees Fifty-six Minutes Twenty-eight Seconds (8 48° 56' 28") East along the Southery line of said Lot Five (5) for Fifteen and Ninety-eight Hundredths Feet (15.98") to the centerline of said easement and the point of beginning; thence North Fifty-one Degrees Fourteen Minutes Zero Seconds (N 51° 14" 00") East along said centerline for Eighty-tow and Twenty-eight Hundredths Feet (82.28"); thence North Eighty-four Degrees Twenty-seven Minutes Twenty-four Seconds (N 84° 27' 24") East along said centerline for Forty-five and Seventeen Hundredths Feet (45.17"); thence South Sixty-six Degrees Twenty-eight Minutes Four Seconds (S 66° 28' 04") East along said centerline for Thirty-six and Twenty-one Hundredths Feet (45.21"); thence South Sixty-two Degrees Thirty-six Minutes Zero 104) East along said centerine for Timry-tax and Twenty-one Hunteretins Feet (36.21); thence South Sixty-two Degrees Thirty-six Minutes Zero Seconds (8 62° 36° 00") East along said centerline for Twenty-nine and Ninety-two Hundredths Feet (29.92"); thence South Eighty-six Degrees Eight Minutes Two Seconds (8 86° 8° 2") East along said centerline for Thirty-seven and Sixty-seven Hundredths Feet (37.67") to the centerline of Easement #1 described in said addition and the end of said easement description. The sidelines of said easement being shortened or elongated to meet the Southerly line of said Lot Five (5).

as platted and shown on the Subdivision Plat

Easement: The right to ingress and egress over the described land constituting the burdened property and the right to maintain utility service as necessary in said Easement area for household and farm purposes. This Easement shall not be expanded to support more than two single-family dwellings. The agricultural uses of the easement are not limited as the primary purpose is to support agricultural use of the land.

Grant of Easement: The undersigned hereby grant and convey the above-described Easement to Brian Weaver and John Weaver as tenants in common, their heirs, successors, and assigns for the purpose set forth.

Maintenance Agreement: The Easement area shall be maintained by the owners of Lots 1 through 4 for agricultural purposes. The level of maintenance, repairs, and improvements shall be established for agricultural purposes. The owners of residential Lots 5 and 6 shall have the use of the easement maintained for agricultural purposes. In the event the owners of Lots 5 and 6 collectively or individually desire to make

in no w the pury the use maintai causing	way reduces the usability of the access proses of the residential owners shall se of agricultural equipment which ain or remove such improvement shall	their sole expense so long as the improvement s for agricultural purposes. Improvements for be made to such specification as will support are commonly in use. The cost to repair, be born solely by the residential user or users Damage to such improvement caused by Jential owners at their sole cost.
-	John Weaver	Diane Weaver
	Brian Weaver	Deborah Weaver
COUNT Notary I to me ki	known to be the persons named in and wledged that they executed the same a	, 2021, before me, the undersigned, a lly appeared John Weaver and Diane Weaver, if who executed the foregoing instrument, and sthere voluntary act and deed. Notary Public in and for said State.
COUNT Notary Weaver,	er, to me known to be the persons	, 2021, before me, the undersigned, a nally appeared Brian Weaver and Deborah named in and who executed the foregoing ecuted the same as there voluntary act and
		Notary Public in and for said State.

BASE FLOOD ELEVATION (BFE) REQUEST (IN PROGRESS)

The property owner shall receive the Base Flood Elevation (BFE) data for the area within the subdivision that is within the Special Flood Hazard (Zone A - floodplain) from the lowa Department of Natural Resources (IDNR) and record a separate document in the Woodbury County Recorder's office disclosing the BFE no later than 120 days following approval of the subdivision plat. **The BFE data request has been completed (see below) and the data will be recorded following its receipt from the IDNR.**

The property owner shall comply with all floodplain regulations enforced by the federal, state and the county not limited to erosion control measures. Staff will administratively enforce.

From: BFERequest@dnr.iowa.gov <BFERequest@dnr.iowa.gov >
Sent: Tuesdav. October 19, 2021 1:35 PM

Sent: Tuesday, October 19, 2021 1:35 PM

To: Glenn Metcalf <glenn.metcalf@movillelawoffice.com>

 $\textbf{Cc:} \underline{weaveranches@aol.com}; \underline{glennmetcalf@wiatel.net}$

Subject: 2021-1974 BFE Request Tracking Number - 42.4683/-95.9884

Tracking Number: 2021-1974

Your application was logged under the tracking number listed above. Please use the assigned tracking number on all future correspondence for this project.

Requests are reviewed on a first in/first out basis.

This correspondence does not constitute approval. When review has been completed a letter or email will be sent.

 $Log\ in\ to\ \underline{https://programs.iowadnr.gov/permt/Home/Dashboard}\ to\ check\ the\ status\ of\ your\ project.$

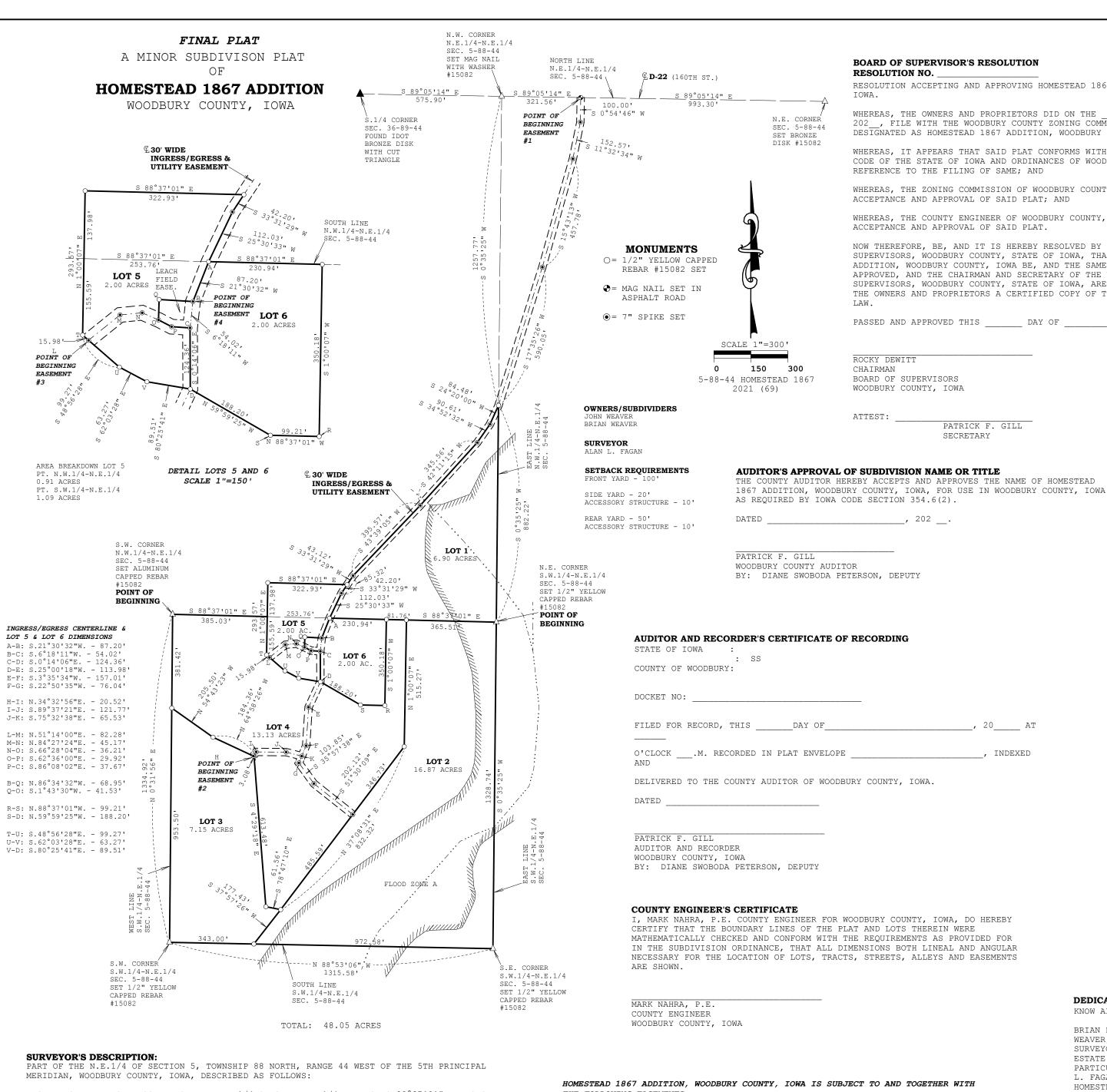
Thank you,



Flood Plain / Dam Safety Section

Iowa Department of Natural Resources P 866-849-0321 | F 515-725-8202 502 E 9th St, Des Moines, IA 50319

BFERequest@dnr.iowa.gov



BEGINNING AT THE S.W. CORNER OF THE N.W.1/4 OF SAID N.E.1/4; THENCE S.88°37'01"E. ALONG THE SOUTH LINE OF SAID N.W.1/4 OF THE N.E.1/4 FOR 385.03 FEET; THENCE N.1°00'07"E. FOR 137.98 FEET; THENCE S.88°37'01"E. FOR 322.93 FEET; THENCE N.33°31'29"E. FOR 43.12 FEET; THENCE N.43°39'05"E. FOR 395.57 FEET; THENCE N.42°11'15"E. FOR 345.56 FEET; THENCE N.34°52'32"E. FOR 90.61 FEET; THENCE N.24°20'00"E. FOR 84.48 FEET TO THE EAST LINE OF SAID N.W.1/4 OF THE N.E.1/4; THENCE S.0 $^{\circ}$ 35'25"W. ALONG SAID EAST LINE FOR 882.22 FEET TO THE N.E. CORNER OF THE S.W.1/4 OF SAID N.E.1/4; THENCE S.0°35'25"W. ALONG THE EAST LINE OF SAID S.W.1/4 OF THE N.E.1/4 FOR 1328.74 FEET TO THE S.E. CORNER OF SAID S.W.1/4 OF THE N.E.1/4; THENCE N.88°53'06"W. ALONG THE SOUTH LINE OF SAID S.W.1/4 OF THE N.E.1/4 FOR 1315.58 FEET TO THE S.W. CORNER OF SAID S.W.1/4 OF THE N.E.1/4; THENCE N.0°31'56"E. ALONG THE WEST LINE OF SAID S.W.1/4 OF THE N.E.1/4 FOR 1334.92 FEET TO THE POINT OF BEGINNING. CONTAINING 48.05 ACRES. SUBJECT TO AND TOGETHER WITH ANY AND ALL EASEMENTS, RESTRICTIONS AND COVENANTS.

NOTE: THE EAST LINE OF THE W.1/2 OF SAID N.E.1/4 IS ASSUMED TO BEAR S.0°35'25"W.

SURVEYOR'S CERTIFICATE

I, ALAN L. FAGAN, A DULY LICENSED LAND SURVEYOR UNDER THE PROVISIONS OF THE LAWS OF THE STATE OF IOWA, HOLDING CERTIFICATE NO. 15082, DO HEREBY CERTIFY THAT THE SUBDIVISION PLAT OF HOMESTEAD 1867 ADDITION, WOODBURY COUNTY, IOWA, IS A TRUE REPRESENTATION OF A SURVEY MADE BY ME OR UNDER MY DIRECT SUPERVISION, AND THAT THE SAME IS LOCATED UPON AND COMPRISES THE WHOLE OF THE ATTACHED DESCRIBED PROPERTY.

I DO HEREBY CERTIFY THAT THERE ARE CONTAINED IN SAID DESCRIPTION THE LOTS AND STREETS DESCRIBED IN THE ADDITION PLATTED; THAT THE SAME ARE OF THE DIMENSIONS, NUMBERS, NAMES AND LOCATIONS AS SHOWN ON SAID PLAT AND THAT IRON STAKES WERE DRIVEN AT EACH CORNER OF EVERY LOT AND TRACT EXCEPT AS NOTED ON SAID PLAT.

DATED AT SIOUX CITY, IOWA ___

ALAN L. FAGAN IOWA NO. 15082

LICENSE RENEWAL DATE: DECEMBER 31, 2021



INDEX LEGEND							
SURVEYOR: ALA	N L. FAGAN	N 712 539-1	471				
MAIL TO: AL FAGAN LAND SURVEYING, P.C. P.O. BOX 858 - MERRILL, IA 51038							
COUNTY:	WOODBURY						
SECTION(S):	5 T.	88 N.,	R.	44	W.		
ALIQUOT PART:	PART (OF THE N.E	.1/4				
CITY:							
SUBDIVISION:							
BLOCK(S):							
LOT(S):							
PROPRIETOR(S):	JOHN WEA	VER AND BR	IAN WEAVE	lR			
REQUESTED BY:	BRIAN WE	EAVER AND	JOHN WEAV	ER			

THE FOLLOWING EASEMENTS:

A 30 FOOT WIDE INGRESS/EGRESS AND UTILITY EASEMENT IN THE N.E.1/4 OF SECTION 5, TOWNSHIP 88 NORTH, RANGE 44 WEST OF THE 5TH PRINCIPAL MERIDIAN, WOODBURY COUNTY, IOWA, THE CENTERLINE BEING DESCRIBED AS FOLLOWS: COMMENCING AT THE N.W. CORNER OF THE N.E.1/4 OF SAID N.E.1/4; THENCE S.89°05'14"E. ALONG THE NORTH LINE OF SAID N.E.1/4 OF THE N.E.1/4 FOR 321.56 FEET TO THE CENTERLINE OF SAID EASEMENT AND THE POINT OF BEGINNING; THENCE S.0°54'46"W. ALONG SAID CENTERLINE FOR 100.00 FEET; THENCE S.11°32'34"W. ALONG SAID CENTERLINE FOR 152.57 FEET; THENCE S.15°43'13"W. ALONG SAID CENTERLINE FOR 457.78 FEET; THENCE S.17°35'26"W. ALONG SAID CENTERLINE FOR 590.05 FEET TO THE EAST LINE OF THE N.W.1/4 OF SAID N.E.1/4; THENCE S.24°20'00"W. ALONG SAID CENTERLINE FOR 84.48 FEET; THENCE S.34°52'32"W. ALONG SAID CENTERLINE FOR 90.61 FEET; THENCE S.42°11'15"W. ALONG SAID CENTERLINE FOR 345.56 FEET; THENCE S.43°39'05"W. ALONG SAID CENTERLINE FOR 395.57 FEET; THENCE 33°31'29"W. ALONG SAID CENTERLINE FOR 85.32 FEET; THENCE S.25°30'33"W. ALONG SAID CENTERLINE FOR 112.03 FEET TO THE NORTH LINE OF THE S.W.1/4 OF SAID N.E.1/4; THENCE S.21°30'32"W. ALONG SAID CENTERLINE FOR 87.20 FEET; THENCE S.6°18'11"W. ALONG SAID CENTERLINE FOR 54.02 FEET; THENCE S.0°14'06"E. ALONG SAID CENTERLINE FOR 124.36 FEET; THENCE S.25°00'18"W. ALONG SAID CENTERLINE FOR 113.98 FEET; THENCE S.3°35'34"W. ALONG SAID CENTERLINE FOR 157.01 FEET; THENCE S.22°50'35"W. ALONG SAID CENTERLINE FOR 76.04 FEET; THENCE S.35°57'38"E. ALONG SAID CENTERLINE FOR 103.85 FEET; THENCE S.51°30'09"E. ALONG SAID CENTERLINE FOR 202.12 FEET TO THE EASTERLY LINE OF LOT 4, HOMESTEAD 1867 ADDITION, WOODBURY COUNTY, IOWA AND THE END

AS FOLLOWS: COMMENCING AT THE NORTHEASTERLY CORNER OF LOT 3, HOMESTEAD 1867 ADDITION, WOODBURY COUNTY, IOWA; THENCE N.64°58'26"W. ALONG THE NORTHERLY LINE OF SAID LOT 3 FOR 3.08 FEET TO THE CENTERLINE OF SAID EASEMENT AND THE POINT OF BEGINNING; THENCE N.34°32'56"E. ALONG SAID CENTERLINE FOR 20.52 FEET; THENCE S.89°37'21"E. ALONG SAID CENTERLINE FOR 121.77 FEET; THENCE S.75°32'38"E. ALONG SAID CENTERLINE FOR 65.53 FEET TO THE CENTERLINE OF EASEMENT #1 DESCRIBED IN SAID BEING SHORTENED OR ELONGATED TO MEET THE NORTHERLY AND EASTERLY LINES OF SAID LOT

A 30 FOOT WIDE INGRESS/EGRESS AND UTILITY EASEMENT, THE CENTERLINE BEING DESCRIBED

EASEMENT #4: A LEACH FIELD EASEMENT IN PART OF LOT 6, HOMESTEAD 1867 ADDITION, WOODBURY COUNTY, IOWA, DESCRIBED AS FOLLOWS: COMMENCING AT THE N.W. CORNER OF SAID LOT 6; THENCE S.21°30'32"W. ALONG THE WESTERLY LINE OF SAID LOT 6 FOR 87.20 FEET TO THE POINT OF LOT 6 FOR 68.95 FEET; THENCE S.1°43'30"W. ALONG SAID WESTERLY LINE FOR 41.53 FEET; THENCE S.62°36'00"E. ALONG SAID WESTERLY LINE FOR 29.92 FEET; THENCE S.86°08'02"E.

ALL BEING SUBJECT TO AND TOGETHER WITH ANY AND ALL OTHER EASEMENTS, RESTRICTIONS AND COVENANTS.

RESOLUTION ACCEPTING AND APPROVING HOMESTEAD 1867 ADDITION, WOODBURY COUNTY,

DAY OF 202_, FILE WITH THE WOODBURY COUNTY ZONING COMMISSION A CERTAIN PLAT DESIGNATED AS HOMESTEAD 1867 ADDITION, WOODBURY COUNTY, IOWA; AND

WHEREAS, IT APPEARS THAT SAID PLAT CONFORMS WITH ALL OF THE PROVISIONS OF THE CODE OF THE STATE OF IOWA AND ORDINANCES OF WOODBURY COUNTY, IOWA, WITH

WHEREAS, THE ZONING COMMISSION OF WOODBURY COUNTY, IOWA HAS RECOMMENDED THE

WHEREAS, THE COUNTY ENGINEER OF WOODBURY COUNTY, IOWA HAS RECOMMENDED THE

NOW THEREFORE, BE, AND IT IS HEREBY RESOLVED BY THE WOODBURY COUNTY BOARD OF SUPERVISORS, WOODBURY COUNTY, STATE OF IOWA, THAT THE PLAT OF HOMESTEAD 1867 ADDITION, WOODBURY COUNTY, IOWA BE, AND THE SAME IS HEREBY ACCEPTED AND APPROVED, AND THE CHAIRMAN AND SECRETARY OF THE WOODBURY COUNTY BOARD OF SUPERVISORS, WOODBURY COUNTY, STATE OF IOWA, ARE HEREBY DIRECTED TO FURNISH TO THE OWNERS AND PROPRIETORS A CERTIFIED COPY OF THIS RESOLUTION AS REQUIRED BY

PASSED AND APPROVED THIS _____ DAY OF _____, 202__.

1867 ADDITION, WOODBURY COUNTY, IOWA, FOR USE IN WOODBURY COUNTY, IOWA

EASEMENT #1: OF SAID EASEMENT DESCRIPTION. THE SIDELINES OF SAID EASEMENT BEING SHORTENED OR ELONGATED TO MEET THE EASTERLY LINE OF SAID LOT 4.

A 30 FOOT WIDE INGRESS/EGRESS AND UTILITY EASEMENT, THE CENTERLINE BEING DESCRIBED ADDITION AND THE END OF SAID EASEMENT DESCRIPTION. THE SIDELINES OF SAID EASEMENT

EASEMENT #3:

AS FOLLOWS: COMMENCING AT THE SOUTHWESTERLY CORNER OF LOT 5, HOMESTEAD 1867 ADDITION, WOODBURY COUNTY, IOWA; THENCE S.48°56'28"E. ALONG THE SOUTHERLY LINE OF SAID LOT 5 FOR 15.98 FEET TO THE CENTERLINE OF SAID EASEMENT AND THE POINT OF BEGINNING; THENCE N.51°14'00"E. ALONG SAID CENTERLINE FOR 82.28 FEET; THENCE N.84°27'24"E. ALONG SAID CENTERLINE FOR 45.17 FEET; THENCE S.66°28'04"E. ALONG SAID CENTERLINE FOR 36.21 FEET; THENCE S.62°36'00"E. ALONG SAID CENTERLINE FOR 29.92 FEET; THENCE $\rm S.86^{\circ}08'02''E$. ALONG SAID CENTERLINE FOR 37.67 FEET TO THE CENTERLINE OF EASEMENT #1 DESCRIBED IN SAID ADDITION AND THE END OF SAID EASEMENT DESCRIPTION. THE SIDELINES OF SAID EASEMENT BEING SHORTENED OR ELONGATED TO MEET THE SOUTHERLY LINE OF SAID LOT 5.

BEGINNING OF SAID EASEMENT; THENCE N.86°34'32"W. ALONG THE WESTERLY LINE OF SAID ALONG SAID WESTERLY LINE FOR 37.67 FEET; THENCE N.6°18'11"E. FOR 54.02 FEET TO THE POINT OF BEGINNING.

RESOLUTION AND CERTIFICATE OF THE WOODBURY COUNTY ZONING COMMISSION OF WOODBURY COUNTY, IOWA

MOVILLE

///////

HWY. #20

3.5 MILES

160TH ST.

нфмеѕте

5-88-44

170TH ST.

VICINITY SKETCH

NO SCALE

I, CHRIS ZELLMER ZANT, DO HEREBY CERTIFY THAT I AM THE CHAIRMAN OF THE WOODBURY COUNTY ZONING COMMISSION OF WOODBURY COUNTY, IOWA AND DO FURTHER CERTIFY THAT SAID COMMISSION HAS HERETOFORE TAKEN UNDER ADVISEMENT THE PLAT OF HOMESTEAD 1867 ADDITION, WOODBURY COUNTY, IOWA, AND THAT SAID WOODBURY COUNTY ZONING COMMISSION OF WOODBURY COUNTY, IOWA DID ON THE DAY OF , 202

APPROVE THE SAME AND DOES FURTHER HEREBY RECOMMEND TO THE WOODBURY COUNTY BOARD OF SUPERVISORS, WOODBURY COUNTY, IOWA, THE ACCEPTANCE AND APPROVAL OF SAID PLAT.

DATED THIS		_ DAY OF	 , 202
CHRIS ZELLME	R ZANT		

CERTIFICATE OF COUNTY ASSESSOR

WOODBURY COUNTY, IOWA

WOODBURY COUNTY ZONING COMMISSION OF

I, JULIE CONOLLY, HEREBY CERTIFY THAT ON THE __, 202___, A COPY OF THIS PLAT WAS FILED IN THE WOODBURY COUNTY ASSESSOR'S OFFICE.

DATED		
JULIE CONOLLY	<u></u>	
	TTV ASSESSOR	

TREASURER'S CERTIFICATE OF TAXES AND SPECIAL ASSESSMENTS

I, TINA BERTRAND, TREASURER OF WOODBURY COUNTY, IOWA, DO HEREBY CERTIFY THAT THE LAND DESCRIBED IN THE ATTACHED AND FOREGOING SURVEYOR'S CERTIFICATE IS FREE FROM CERTIFIED TAXES AND CERTIFIED SPECIAL ASSESSMENTS.

DATED	
TINA BERTRAND	
TREASURER,	
WOODBURY COUNTY,	T O M A

DEDICATION

KNOW ALL MEN BY THESE PRESENTS:

BRIAN D. WEAVER AND DEBORAH WEAVER, HUSBAND AND WIFE, AND JOHN K. WEAVER AND DIANE WEAVER, HUSBAND AND WIFE, THE OWNERS OF THE REAL ESTATE DESCRIBED IN THE ATTACHED SURVEYOR'S CERTIFICATE, HAVE IN THE PURSUANCE OF LAW, CAUSED SAID DESCRIBED REAL ESTATE TO BE SURVEYED, STAKED AND PLATTED INTO LOTS AND STREETS, AS IS PARTICULARLY SHOWN AND SET FORTH IN THE ATTACHED PLAT AND SAID CERTIFICATE OF ALAN L. FAGAN, A LICENSED SURVEYOR WHO SURVEYED AND PLATTED THE REAL ESTATE TO BE KNOWN HOMESTEAD 1867 ADDITION, WOODBURY COUNTY, IOWA, AND THAT THE SAME IS PREPARED WITH THE FREE CONSENT AND ACCORDANCE WITH THE DESIRES AS OWNERS AND PROPRIETORS

INEREOF.								
EXECUTED AT	′	IOWA,	THI	Ξ	DAY OF		, 2	02
BRIAN D. WEAVER								
DEBORAH WEAVER	_							
JOHN K. WEAVER	_							
DIANE WEAVER								

INDIVIDUAL ACKNOWLEDGMENT STATE OF IOWA :

WOODBURY COUNTY:

ON THIS ____ DAY OF ____ , 202_, BEFORE ME, THE UNDERSIGNED, A NOTARY PUBLIC IN AND FOR THE STATE OF IOWA, PERSONALLY APPEARED BRIAN D. WEAVER AND DEBORAH WEAVER, HUSBAND AND WIFE, AND JOHN K. WEAVER AND DIANE WEAVER, HUSBAND AND WIFE, TO ME KNOWN TO BE THE PERSONS NAMED IN AND WHO EXECUTED THE FOREGOING INSTRUMENT, AND ACKNOWLEDGED THAT THEY EXECUTED THE SAME AS THEIR VOLUNTARY ACT AND DEED.

NOTARY PUBLIC

ATTORNEY'S TITLE OPINION

I, GLENN A. METCALF, ATTORNEY, AT LAW, HAVE CAREFULLY EXAMINED AN ABSTRACT OF TITLE SPECIFICALLY PREPARED FOR PLATTING OF HOMESTEAD 1867 ADDITION, WOODBURY COUNTY, IOWA. THE CAPTION DESCRIPTION FULLY DESCRIBED AS SET OUT IN THE SURVEYOR'S CERTIFICATE ATTACHED AND FILED HEREWITH. THE ABSTRACT OF TITLE WAS PREPARED BY ENGLESON ABSTRACT COMPANY AND LAST CONTINUED THIS DAY OF , 2021 at AM WHICH ESTABLISHES TITLE IN JOHN WEAVER AND BRIAN WEAVER AS TENANTS IN COMMON IN FEE SIMPLE, FREE AND CLEAR OF ALL ENCUMBRANCES, LIENS, AND MORTGAGES.

GLENN A. METCALF, ATTORNEY METCALF & BEARDSHEAR MOVILLE, IOWA

> AL FAGAN LAND SURVEYING, P.C. P.O. BOX 858 MERRILL, IA 51038 712 539-1471